COUNTY COMMISSION REGULAR SESSION AGENDA



Gerry Schultz, Chair | Larry C. Jones | Dave Jones | Duane Drees | Lon E. Pishny

Finney County, dedicated to its citizens, serving its taxpayers

FINNEY COUNTY ADMINISTRATIVE CENTER March 4, 2024 | 8:30 AM

CALL TO ORDER

CHAIRMAN GERRY SCHULTZ

8:30 AM

Pledge of Allegiance to the Flag and Invocation

Chair Comments

Consent Agenda

Approval of Minutes
Approval of Accounts Payable
Approval of Tax Roll Changes

Public Comment

Business Items

Wavier Request for 4500 E. Mary Street, Daunte Thompson, Planner Finney County, Kansas

Wavier request from the Finney County Zoning Regulations for the property located at 4500 E. Mary Street, Finney County, Kansas.

25th Judicial District Youth Services

Beth Beavers

Advisory Board

Consideration of the re-appointment of Advisory Board members.

2024 Parks & Recreation Grants

Dori J. Munyan, County Clerk & Election

Officer

Consideration of recommended Parks & Recreation grant awards

2024 Annual Spring Cleanup Mackenzie Phillips, Development &

Administrative Coordinator

Consideration to waive the \$2.00 per ton municipal waste fee for 2024 Annual Spring

Cleanup

2023 Noxious Weed Annual Report

Gerry Hahn, Noxious Weeds Director

Consider approval of the 2023 Noxious Weed Annual Report

2024 Noxious Weed KDOT Agreement Gerry Hahn, Noxious Weeds Director Consider approval of the 2024 KDOT Agreement for noxious weed treatment

2024 Herbicide Bids Gerry Hahn, Noxious Weeds Director Consider acceptance of bids for herbicide purchase

2023 County Inventory

Consideration for acceptance of the 2023 County Inventory

Staff Reports

Development Update County Administrator Report County Counselor Report

Executive Session

Board Governance

Upcoming Meetings & Events

County Commissioner Reports

Commissioner Reports

Adjournment

Next Commission Meetings - March 18, March 25, and April 1



MEMORANDUM

TO: County Commission

THRU: Dori J. Munyan, County Clerk

FROM: Dori J. Munyan **DATE:** March 4, 2024

RE: Approval of Minutes

DISCUSSION:

Approval of Minutes

- 02/20/2024 Regular Session
- 02/20/2024 Work Session

ALTERNATIVES:

- 1. Approve the minutes as provided
- 2. Appove the minutes with corrections/edits as discussed

RECOMMENDATION:

Staff recommends the approval of the 02/20/2024 Regular and Work Session Minutes.



MEMORANDUM

TO: County Commission

THRU: Dori J. Munyan, County Clerk

FROM: Gaby Campos, Deputy County Clerk

DATE: March 4, 2024

RE: Approval of Accounts Payable

DISCUSSION:

Approval of Accounts Payable to include Payroll of 02/16/2024 in the amount of \$174,000.85, Invoices of 03/04/2024 in the amount of 446,342.45, out of cycle Invoices in the amount of \$200.00 for a total of Accounts Payable of \$620,543.30.

BACKGROUND:

RECOMMENDATION:

Approve Accounts Payable as presented.

ATTACHMENTS:

Description

Accounts Payable

AP Check	Register (APLT43)			Finney County
	Check No	Check Date	Vendor No	Vendor Name	Check Amount
Bank No:	1 Acco	unt: 4756615	538		
	33409	2/16/2024	1000	CONSECO HEALTH INSURANCE COMPANY	\$1,059.88
	33410	2/16/2024	1484	FINNEY COUNTY UNITED WAY	\$25.00
	33411	2/16/2024	3028	VSP VISION	\$3,248.06
				Bank Account Totals:	\$4,332.94
				Total Of Checks:	\$4,332.94

Operator: *gcruz* 2/14/2024 2:46:58 PM Page 1 of 1

AP Wire Re	Wire Register (APLT44)			44)			
Wire N	br.	Wire Date	Vendor No	Vendor Name	Wire Amount		
Bank No:	1	Account:	475661538				
-227	717	2/16/2024	2518	PRE PAID LEGAL SERVICES	\$96.65		
-227	716	2/16/2024	2305	NATIONWIDE RETIREMENT SOLUTIONS	\$5,995.29		
-227	715	2/16/2024	2058	KPERS	\$113,307.03		
-227	714	2/16/2024	831	GREAT WEST FINANCIAL	\$4,184.93		
-227	713	2/16/2024	1482	FINNEY COUNTY TREASURER	\$38,183.85		
-227	712	2/16/2024	811	AFLAC	\$7,900.16		
				Bank Account Totals:	\$169,667.91		
				Total Of Wires:	\$169,667.91		

Operator: *gcruz* 2/14/2024 2:46:29 PM Page 1 of 1

AP Check	Register (APLT43)			Finney County
	Check No	Check Date	Vendor No	Vendor Name	Check Amount
Bank No:	1 Acco	unt: 475661	538		
	33412	2/21/2024	6881	CHEROKEE COUNTY SHERIFF	\$50.00
	33413	2/21/2024	7053	CONSTABLE RYAN GIBSON	\$75.00
				Bank Account Totals:	\$125.00
				Total Of Checks:	\$125.00

Operator: *mwilson* 2/21/2 Report ID: (APLT43)

AP Check	Register (A	APLT43)			Finney County
	Check No	Check Date	Vendor No	Vendor Name	Check Amount
Bank No:	1 Accou	unt: 475661	538		
	33414	2/23/2024	7057	DOUGLAS COUNTY SHERIFF'S DEPT	\$75.00
				Bank Account Totals:	\$75.00
				Total Of Checks:	\$75.00

Operator: mwilson
Report ID: (APLT43)

AP Check	Register (APLT43)			Finney County			
	Check No	Check Date	Vendor No	Vendor Name	Check Amount			
Bank No:	1 Acco	unt: 4756615	538					
	33415	3/4/2024	3166	3G ELECTRIC INC	\$2,785.00			
	33416	3/4/2024	6566	AMERICAN DIGITAL SECURITY LLC	\$330.00			
	33417	3/4/2024	885	ASSESSMENT STRATEGIES LLC	\$390.00			
	33418	3/4/2024	6735	AT&T	\$733.72			
	33419	3/4/2024	6947	BERRY, MARVIN L	\$103.15			
	33420	3/4/2024	6989	BIMBO BAKERIES USA, INC	\$777.45			
	33421	3/4/2024	947	BOB BARKER COMPANY INC	\$209.16			
	33422	3/4/2024	1728	BRAUN TONI R	\$542.00			
	33423	3/4/2024	7056	BRIBIESCA, DINA	\$10.00			
	33424	3/4/2024	982	C & C GROUP	\$1,641.00			
	33425	3/4/2024	6896	CENTURA HEALTH REVENUE MANAGEMENT	\$15,548.58			
	33426	3/4/2024	1026	CENTURY BUSINESS TECHNOLOGIES	\$227.16			
	33427	3/4/2024	1051	CITY OF GARDEN CITY	\$248,042.70			
	33428	3/4/2024	1055	CITY OF HOLCOMB	\$43.50			
	33429	3/4/2024	7054	COLUMN SOFTWARE PBC	\$63.99			
	33430	3/4/2024	1102	COMFORT SPECIALISTS INC	\$646.50			
	33431	3/4/2024	1119	CONSTABLE C/O CARLOS LOPEZ	\$5.00			
	33432	3/4/2024	1284	DAVIS ELECTRIC INC	\$596.31			
	33433	3/4/2024	1302	DEFENSIVE EDGE TRAINING & CONSULTING,I	\$550.00			
	33434	3/4/2024	1323	DIAMOND DRUGS INC	\$7,089.68			
	33435	3/4/2024	1270	DJ'S LOCK & KEY LLC	\$371.80			
	33436	3/4/2024	7058	DLT SOLUTIONS, LLC	\$1,272.08			
	33437	3/4/2024	3625	ELECTION SYSTEMS & SOFTWARE LLC	\$1,757.79			

Operator: *gcruz* 2/27/2024 11:28:40 AM

AP Check	Register (APLT43)			Finney County
	Check No	Check Date	Vendor No	Vendor Name	Check Amount
	33438	3/4/2024	1409	ERGOMETRICS	\$25.00
	33439	3/4/2024	1429	FAMILY HEALTH AMERICA LC	\$484.00
	33440	3/4/2024	1538	GALLS LLC	\$2,635.87
	33441	3/4/2024	6774	GARCIA CLINICAL LABORATORY INC	\$303.00
	33442	3/4/2024	1584	GARDEN CITY VETERINARY CLINIC	\$185.00
	33443	3/4/2024	1698	HELSEL-JUST, WENDY	\$300.00
	33444	3/4/2024	1743	HUBER & ASSOCIATES INC	\$200.00
	33445	3/4/2024	1811	JACKSON, DR MICHAEL	\$825.00
	33446	3/4/2024	6771	JK SPECIALTIES	\$240.00
	33447	3/4/2024	1833	JOHNSON CONTROLS FIRE PROTECTION LP	\$15,963.75
	33448	3/4/2024	1961	KANSAS JUDICIAL COUNCIL	\$325.00
	33449	3/4/2024	1988	KANSAS SECRETARY OF STATE	\$6,625.00
	33450	3/4/2024	2038	KEY OFFICE PRODUCTS	\$637.37
	33451	3/4/2024	6134	KIRKHAM, MICHAEL & ASSOCIATES, INC	\$6,516.75
	33452	3/4/2024	2100	LANE-SCOTT ELECTRIC COOP	\$101.77
	33453	3/4/2024	2140	LEXIPOL, LLC	\$2,163.00
	33454	3/4/2024	2203	MCCULLY, WILLIAM	\$3,464.00
	33455	3/4/2024	6087	MELIN, BRUCE D	\$6,000.00
	33456	3/4/2024	2343	NESS COUNTY NEWS	\$512.00
	33457	3/4/2024	2349	NEUTRON INDUSTRIES	\$821.38
	33458	3/4/2024	3309	OASIS CAR WASH LLC	\$107.00
	33459	3/4/2024	6835	OPTUM	\$506.89
	33460	3/4/2024	2418	PALACE COMPUTER CENTER	\$5,455.25
	33461	3/4/2024	2457	PEI - PERSONNEL EVALUATION, INC	\$50.00

Operator: *gcruz* 2/27/2024 11:28:40 AM Page 2 of 3

AP Check Register (APLT43)			Finney County
Check No	Check Date	Vendor No	Vendor Name	Check Amount
33462	3/4/2024	2481	PISHNY, LON	\$981.89
33463	3/4/2024	2512	PRAIRIE FIRE COFFEE	\$188.70
33464	3/4/2024	2583	REDWOOD TOXICOLOGY LABORATORY INC	\$57.50
33465	3/4/2024	6808	REVERE HEALTHCARE SOLUTIONS INC	\$5,125.00
33466	3/4/2024	2557	RJ'S PLUMBING & GENERAL CONTRACTING IN	\$7,815.22
33467	3/4/2024	6691	S&T COMMUNICATIONS LLC	\$364.89
33468	3/4/2024	2685	SECURITY TRANSPORT SERVICES INC	\$3,999.69
33469	3/4/2024	2695	SERVICE JANITORIAL SUPPLY	\$664.00
33470	3/4/2024	2730	SIRCHIE	\$274.01
33471	3/4/2024	7055	SMITH, JERALD	\$33.93
33472	3/4/2024	2756	SOUTHWEST JANITORIAL SERVICE LLC	\$2,340.00
33473	3/4/2024	2771	SOUTHWEST PESTICIDE INC	\$265.00
33474	3/4/2024	2866	TATRO PLUMBING COMPANY INC	\$914.90
33475	3/4/2024	7052	THE SPEAKER EXCHANGE AGENCY,LLC	\$6,000.00
33476	3/4/2024	6565	TK ELEVATOR CORPORATION	\$5,239.76
33477	3/4/2024	3395	TRANE US INC	\$366.25
33478	3/4/2024	3048	WASTE CONNECTIONS INC	\$11,637.00
			Bank Account Totals:	\$384,451.34
			Total Of Checks:	\$384,451.34

Operator: *gcruz* 2/27/2024 11:28:40 AM Page 3 of 3

AP Wire Register (APLT44)				Finney County		
Wire Nbr.	Wire Date	Vendor No	Vendor Name	Wire Amount		
Bank No: 1	Account:	475661538				
-22725	3/4/2024	3097	WHEATLAND ELECTRIC COOP	\$1,999.38		
-22724	3/4/2024	3014	VICTORY ELECTRIC	\$31.81		
-22723	3/4/2024	2960	UNITED STATES POSTAL SERVICE	\$25,000.00		
-22722	3/4/2024	2242	MIDWEST ENERGY INC	\$107.74		
-22721	3/4/2024	6542	FUTURE ENERGY SOLUTIONS RECEIVABLES	\$5,052.04		
-22720	3/4/2024	1049	CITY OF GARDEN CITY	\$13,058.10		
-22719	3/4/2024	941	BLUE CROSS BLUE SHIELD OF KS	\$14,469.23		
-22718	3/4/2024	937	BLACK HILLS ENERGY	\$2,172.81		
			Bank Account Totals:	\$61,891.11		
			Total Of Wires:	\$61,891.11		

Operator: *gcruz* 2/27/2024 11:28:15 AM



MEMORANDUM

TO: County Commission

THRU:

FROM: County Clerk

DATE: March 4, 2024

RE: Approval of Tax Roll Changes

DISCUSSION:

The Board is asked to consider certain tax roll changes and order said changes pursuant to K.S.A. 79-1475, 79-1701, 79-1701a, and 79-1702.

ALTERNATIVES:

- Approve tax roll changes as presented and authorize the Chair to sign the presented change orders
- 2. Decline to approve tax roll changes

RECOMMENDATION:

Following review, staff recommends alternative 1; Approve the tax roll changes as presented and authorize the Chair to sign the presented change orders.

ATTACHMENTS:

Description

Approval of Tax Roll Changes

TAX ROLL CORRECTION - REAL ESTATE

Printed by / Date Time mchairez 2/26/2024 4:15:28PM

AAELT014

Taxpayer GOLD00049

System Control # User Control#

2024000129 2024000129

Tract # 1 00242 03000 Type of Correction Abate

GOLDEN PLAINS CREDIT UNION

CAMA # 273-06-0-30-01-002-05-0-01

Quick Ref. R7000

Tax Year 2022

PO BOX 459

CARDEN		16-0450	Tax Unit 90	GC 457					ACRES 12, PT LO	
GARDEN CITY, KS 67846-0459 Parce			Parcel 273	06030010020	<u>)50</u>				LOT 6 TH W 461 184` TH W 180` TI	
			USD USE	<u>) 457</u>			E 461.9`	TH S 13	20.1` TO POB	555.1
heck P	ayable to: RE	D DARON G			Property L	ocation N Hv	vy 83 - Garde	en City, I	KS 67846	
				APPRAISE	ER SECTION (Va	lue) Feb 22	2 2024 9:29A	M Sond	ra Kendall Approv	ed
Ar	ppraised Prior	to Correction:		Appraise	ed After Correcti	on:				
CL	Land	lmp	Total	CL	Land	lmp	Total	1	Net Change	
R	48,000	1,420	49,420	OR	0	0	0	i	-49,420	
R –	0	0	0	RR	48,000	1,420	49,420	i -	49,420	
otal –	48,000	1,420	49,420	Total	48,000	1,420	49,420		0	
Ass	sessed Prior to	Correction:		Assessed	d After Correctio	 n:		_		
CL	Land	Imp	Total	CL	Land	lmp	Total	1	Net Change	
R	14,400	426	14,826	OR	0	0	0	Ī	-14,826	
R _	0	0	0	RR	5,520	163	5,683	i	5,683	
otal _	14,400	426	14,826	Total	5,520	163	5,683	i	-9,143	
				CDV			4,600	SDX	4,600	
DX			0	SDX						
DX	Comment:	- 2022 PAYMENT U		•		_		'		
DX	Comment:	- 2022 PAYMENT U		•				'		
		- 2022 PAYMENT L		<u>ST</u>	K SECTION (Tax) <u>Feb 2</u>	16 2024 4:15l	PM Mia	Chairez Order to F	<u>Print</u>
ax Prio	r to Correction		INDER PROTES	CLER	r Correction			PM Mia	Net Change	<u>Print</u>
ax Prio		Gen Tax	INDER PROTES 1.885.44	CLER	r Correction	Sen Tax	<u>722.72</u>	PM Mia	Net Change <u>-1,162.72</u>	<u>Print</u>
ax Prior evy <u>12</u>	r to Correction 27.17100	Gen Tax SDX \$	1.885.44 0.00	CLER Tax After	r Correction 27.17100		722.72 92.00	PM Mia	Net Change -1,162.72 92.00	Print
ax Prior evy <u>12</u>	r to Correction	Gen Tax SDX \$	INDER PROTES 1.885.44	CLER Tax After	r Correction	Sen Tax	<u>722.72</u>	PM Mia (Net Change <u>-1,162.72</u>	Print
ax Prior evy <u>12</u>	r to Correction 27.17100	Gen Tax SDX \$	1.885.44 0.00	CLER Tax Afte Levy 1	r Correction 27.17100 C	Gen Tax SDX \$	722.72 92.00	PM Mia	Net Change -1,162.72 92.00	Print
ax Prior evy <u>12</u>	r to Correction 27.17100	Gen Tax SDX \$	1.885.44 0.00	CLER Tax Afte Levy 1	r Correction 27.17100	Gen Tax SDX \$	722.72 92.00	PM Mia	Net Change -1,162.72 92.00	Print
ax Prior evy <u>12</u> DX Tax	r to Correction 27.17100	Gen Tax SDX \$	1.885.44 0.00	CLER Tax After Levy 1 SDX Tax	r Correction 27.17100 C	Gen Tax SDX \$ mmary)	722.72 92.00	PM Mia	Net Change -1,162.72 92.00	Print
ax Prior evy 12 DX Tax let Char	r to Correction 27.17100 Dollars Comment: nge in Assesse influence)	Gen Tax SDX \$	1.885.44 0.00 1.885.44	CLER Tax Afte Levy 1 SDX Tax TREASURE	r Correction 27.17100 C Dollars ER SECTION (Su Type of Correction	Gen Tax SDX \$ mmary) on Abate TP	722.72 92.00	PM Mia	Net Change -1,162.72 92.00	Print
ax Prior evy 12 DX Tax let Char no SDX	r to Correction 27.17100 Dollars Comment: nge in Assesse influence)	Gen Tax SDX \$	1.885.44 0.00 1.885.44	CLER Tax Afte Levy 1 SDX Tax TREASURE -9.143	r Correction 27.17100 C Dollars ER SECTION (Su Type of Correction Correction Code Tax Statement #	mmary) on Abate TP 7426	722.72 92.00	PM Mia	Net Change -1,162.72 92.00	Print
ax Prior evy 12 DX Tax let Char no SDX pplicab	r to Correction 27.17100 Dollars Comment: nge in Assesse influence) ble Mill Levy nge in Levied T	Gen Tax SDX \$ d Value	1.885.44 0.00 1.885.44	CLER Tax Afte Levy 1 SDX Tax TREASURE -9.143 .17100 162.72	r Correction 27.17100 C Dollars ER SECTION (Su Type of Correction Correction Code Tax Statement # Owner REID000	mmary) on Abate TP 7426	722.72 92.00	PM Mia	Net Change -1,162.72 92.00	Print
ax Prior evy 12 DX Tax let Char no SDX pplicab let Char	r to Correction 27.17100 Dollars Comment: nge in Assesse influence) ble Mill Levy nge in Levied T	Gen Tax SDX \$ d Value fax Dollars	1.885.44 0.00 1.885.44 1.27	CLER Tax Afte Levy 1 SDX Tax TREASURE -9.143 .17100 162.72 92.00	r Correction 27.17100 C Dollars ER SECTION (Su Type of Correction Correction Code Tax Statement # Owner REID000 REID DA	mmary) on Abate TP 7426	722.72 92.00 630.72	PM Mia	Net Change -1,162.72 92.00	Print
ax Prior evy 12 DX Tax let Char no SDX pplicab let Char let Char let Char	r to Correction 27.17100 Dollars Comment: nge in Assesse influence) ble Mill Levy nge in Levied T nge in SDX Exe	Gen Tax SDX \$ d Value fax Dollars	1.885.44 0.00 1.885.44 127 -1.	CLER Tax After Levy 1 SDX Tax TREASURE -9.143 .17100 162.72 92.00 254.72	r Correction 27.17100 C Dollars ER SECTION (Su Type of Correction Correction Code Tax Statement # Owner REID000 REID DA 3108 N L	mmary) on Abate TP 7426 115	722.72 92.00 630.72	PM Mia	Net Change -1,162.72 92.00	Print
ax Prior evy 12 EDX Tax let Char policab let Char let Char	r to Correction 27.17100 Dollars Comment: nge in Assesse influence) ble Mill Levy nge in Levied T	Gen Tax SDX \$ d Value fax Dollars	1.885.44 0.00 1.885.44 127 -1.	CLER Tax Afte Levy 1 SDX Tax TREASURE -9.143 .17100 162.72 92.00	r Correction 27.17100 C Dollars ER SECTION (Su Type of Correction Correction Code Tax Statement # Owner REID000 REID DA 3108 N L	mmary) on Abate TP 7426 115 RON G	722.72 92.00 630.72	PM Mia	Net Change -1,162.72 92.00	Print
Net Charno SDX Applicab Net Char	r to Correction 27.17100 Dollars Comment: nge in Assesse influence) ble Mill Levy nge in Levied T nge in SDX Exe	Gen Tax SDX \$ d Value fax Dollars	1.885.44 0.00 1.885.44 127 -1.	CLER Tax After Levy 1 SDX Tax TREASURE -9.143 .17100 162.72 92.00 254.72	r Correction 27.17100 C Dollars ER SECTION (Su Type of Correction Correction Code Tax Statement # Owner REID000 REID DA 3108 N L	mmary) on Abate TP 7426 115 RON G	722.72 92.00 630.72	PM Mia	Net Change -1,162.72 92.00	Print

By order of the Board of County Commissioners of	Finney County	, Kansas.	
(Per K.S.A. 79-1475, 79-1701, 79-1701a, and 79-1702)			(Date)
Approved by Commission:			
Attest by County Clerk:			

TAX ROLL CORRECTION - REAL ESTATE AAELT014

Printed by / Date Time mchairez 2/26/2024 4:15:28PM

(Date)

Taxpayer REID00015

System Control #

2024000130

REID DARON G

User Control# 2024000130 **CAMA#** 273-06-0-30-01-002-05-0-01 **Tax Year** 2023

Tract # 1 00242 03000 Type of Correction Abate

Quick Ref. R7000

3108 N US HIGHWAY 83

(Per K.S.A. 79-1475, 79-1701, 79-1701a, and 79-1702)

Approved by Commission:

Attest by County Clerk:

	<u>IS HIGHWAY 8</u>		Tax Unit 90	<u>GC</u>	<u>457</u>		S06, T24	, R32W,	ACRES 12, PT Lot 6 I	BEG S
AKUEN	I CITY, KS 678	46-8078	Parcel 2730	060300	1002050				461.9` TH N 476` TH 180` TH N 360.1` TH I	
			USD USE	<u>457</u>			TH S 132			
heck Pa	ayable to: RE	EID DARON G			Property	Location N H	wy 83 - Garde	en City, I	KS 67846	
				APP	RAISER SECTION (/alue) Feb 2	2 2024 9:38A	M Sond	ra Kendall Approved	
Ap	praised Prior	to Correction:		Арј	praised After Correc	ction:				
CL .	Land	Imp	Total	CL	Land	Imp	Total	1	Net Change	
R	48,000	1,660	49,660	OR	. 0	0	0	1	-49,660	
R _	0	0	0	RR	48,000	1,660	49,660	1 _	49,660	
otal _	48,000	1,660	49,660	Tot	al 48,000	1,660	49,660	Ι _	0	
Ass	essed Prior to	Correction:		Ass	essed After Correct	ion:				
L	Land	Imp	Total	CL	Land	Imp	Total	1	Net Change	
R _	14,400	498	14,898	OR	0	0	0		-14,898	
R _	0	0	0	RR	5,520	191	5,711	1	5,711	
otal _	14,400	498	14,898	Tota	5,520	191	5,711	1	-9,187	
DX			0	SD	(4,836	SDX	4,836	
	Comment:	2023 PAYMENT U	JNDER PROTES	<u>ST</u>		_				
				(CLERK SECTION (T	ax) <u>Feb</u>	26 2024 4:15I	PM Mia	Chairez Order to Print	
ax Prior	r to Correction	า		Tax	After Correction				Net Change	
evy <u>12</u>	2.32000	Gen Tax	<u>1,822.32</u>		y <u>122.32000</u>	Gen Tax	<u>698.58</u>	1	-1,123.74	
		SDX \$	0.00	ļ		SDX \$	96.72		<u>96.72</u>	
DX Tax	Dollars		<u>1,822.32</u>	 SD	X Tax Dollars		601.86		<u>-1,220.46</u>	
	Comment:			1				1		
				TREA	SURER SECTION (S	Summary)				
let Char	nge in Assess	ed Value		<u>-9,187</u>	Type of Correc	tion Abate				
	influence)				Correction Co	-				
	ole Mill Levy			.32000	Tax Statement					
	nge in Levied		<u>-1,</u>	<u>123.74</u>	Owner REIDO	<u>0015</u> DARON G				
	nge in SDX Ex			96.72		<u>I US HIGHWAY 8</u>	<u>33</u>			
	nge in Total Ta	IX Dollars		220.46		EN CITY, KS 678				
etund A	Amount		<u>1,</u>	220.46						
	Comment:									
By orde	er of the Board	d of County Comr	nissioners of	Finne	<u>y County</u>		, Kansa	as.		
-		70 1701 70 1701			, ,		,	-	(Data)	

TAX ROLL CORRECTION - REAL ESTATE AAELT014

Printed by / Date Time mchairez 2/26/2024 4:15:28PM

Taxpayer RYMA00008

System Control #

2024000131

RYMAN JON E & VIRGINIA L

User Control# <u>2024000131</u> **CAMA#** <u>284-19-0-00-01-004-00-0-01</u> Tract # 4 04043 01000 Type of Correction Abate

Tax Year 2023

Quick Ref. R14062

PO BOX 1303

GARDEN CITY, KS 67846-1303

Tax Unit 110 P 457

S19, T24, R31W, ACRES 1.17, A TR BEG 1987 E & 349.38` S NW COR NW4 TH S 207.8` TH E

Parcel 2841900001004000

					APPRAIS	ER SECTION (Va	lue) <u>Feb 22</u>	2 2024 9:58A	M Sond	ra Kendall Appro	
Ap	praised Prior to	Correction:			Apprais	sed After Correct	ion:				
L	Land	Imp	Total		CL	Land	lmp	Total		Net Change	
R _	10,900	21,720	32,620		CR	0	0	0	I _	-32,620	
₹ _	0	0	0		RR	10,900	21,720	32,620		32,620	
al	10,900	21,720	32,620	1	Total	10,900	21,720	32,620		0	
Ass	essed Prior to 0	Correction:			Assesse	ed After Correction	 on:		_		
L	Land	Imp	Total	ı	CL	Land	lmp	Total	I	Net Change	
₹	2,725	5,430	8,155	ı	CR	0	0	0	l	-8,155	
· _	0	0	0	İ	RR	1,254	2,498	3,752		3,752	
tal	2,725	5,430	8,155	İ	Total	1,254	2,498	3,752		-4,403	
x –			0	ı	SDX			3,752	SDX	3,752	
	Comment: 2	– <u>023 PAYMENT UI</u>	NDER PROTE	ST			_				
	to Correction 2.30600	Gen Tax	997.42	1		er Correction 122.30600	Gen Tax	458.90	ı	Net Change -538.52	
		SDX \$	0.00	i	201,	122.00000	SDX \$	75.04		<u>75.04</u>	
Х Тах	Dollars		997.42		SDX Ta	x Dollars		<u>383.86</u>		<u>-613.56</u>	
	Comment:			I					I		
				T	REASUR	ER SECTION (Su	ımmary)				
	nge in Assessed	Value		<u>-4</u>	,403	Type of Correcti	on Abate				
t Char	influence)					Correction Code					
SDX			<u>122</u>		0600	Tax Statement #					
o SDX plicab	le Mill Levy	D.II		_53	8.52	Owner RYMA00		NIA I			
o SDX plicab t Char	ige in Levied Ta					RYMAN	RYMAN JON E & VIRGINIA L PO BOX 1303				
o SDX oplicab et Char et Char	nge in Levied Ta nge in SDX Exer	nption		7	<u>5.04</u>						
o SDX plicab et Char et Char	nge in Levied Ta nge in SDX Exer nge in Total Tax	nption		<u>7</u> -61	<u>3.56</u>	PO BOX		46-130 <u>3</u>			
o SDX oplicab et Char et Char	nge in Levied Ta nge in SDX Exer	nption		<u>7</u> -61	<u>5.04</u>	PO BOX	1303	46-130 <u>3</u>			

, Kansas. _ By order of the Board of County Commissioners of Finney County (Per K.S.A. 79-1475, 79-1701, 79-1701a, and 79-1702) (Date) Approved by Commission: Attest by County Clerk:

TAX ROLL CORRECTION - REAL ESTATE AAELT014

Printed by / Date Time mchairez 2/26/2024 4:15:28PM

Taxpayer THAT00012

Approved by Commission:

Attest by County Clerk:

THATCHER DAVID MICHAEL & MARY M

685 S TOWNS RD GARDEN CITY, KS 67846
 System Control #
 2024000132

 User Control #
 2024000132

CAMA# 274-17-0-30-21-007-00-0-00

*** NRP ***

Tax Unit 1 GARDEN CITY

Parcel <u>2741703021007000</u>

USD <u>USD 457</u>

Tax Year 2023

Tract #

Type of Correction Abate

Quick Ref. R10687

Holmes 1st Addition, S17, T24, R32W, BLOCK

05, Lot 08

			0 5 D <u>05</u> L	<u> 431</u>	Property	Location 30	3 Washington S	ST - Gar	den City, KS 67846
				APPRAIS	SER SECTION (/alue) Feb	22 2024 10:04	AM Sond	Ira Kendall Approved
Ар	praised Prior	to Correction:		Apprai	sed After Corre	ction:			
CL	Land	Imp	Total	CL	Land	lmp	Total	I	Net Change
CU	0	92,570	92,570	l cn	0	0	0		-92,570
U _	14,840	90,790	105,630	RU	14,840	183,360	198,200	1 _	92,570
otal _	14,840	183,360	198,200	Total	14,840	183,360	198,200	I _	0
Ass	essed Prior to	Correction:		Assess	ed After Correc	tion:			
CL	Land	Imp	Total	CL	Land	Imp	Total		Net Change
U _	0	23,143	23,143	CU	0	0	0	Ι	-23,143
≀U	1,707	10,441	12,148	l RU	1,707	21,086	22,793	Ι	10,645
otal	1,707	33,584	35,291	Total	1,707	21,086	22,793	1	-12,498
DX			4,836	SDX			4,836	SDX	0
	Comment:	2023 PAYMENT U	JNDER PROTES	<u>ST</u>		•		,	
				CLE	RK SECTION (T	av) Feh	26 2024 4:15	DM Mia (Chairez Order to Print
ax Prior	r to Correction	1			ter Correction	10L	720 2024 4.101	i wi wia v	Net Change
	0.03300	Gen Tax	<u>5,647.72</u>		160.03300	Gen Tax	3,647.64	ı	<u>-2,000.08</u>
		SDX \$	96.72			SDX \$	96.72	i	0.00
DX Tax	Dollars		<u>5,551.00</u>	SDX T	ax Dollars		3,550.92		-2,000.08
	Comment:							ı	
				TREASU	RER SECTION (Summary)			
et Chan	nge in Assesso	ed Value		12,498	Type of Correct	ction Abate			
no SDX i	influence)			_	Correction Co	de <u>TP</u>			
pplicab	le Mill Levy		<u>160.</u>	03300	Tax Statement	:# <u>1112</u>			
let Chan	nge in Levied	Tax Dollars	<u>-2,</u>	80.000	Owner THAT(
et Chan	nge in SDX Ex	emption		0.00		<u>CHER DAVID M</u> TOWNS RD	ICHAEL & MAE	RY M	
let Chan	nge in Total Ta	x Dollars	<u>-2,</u>	80.000		<u>TOWNS KD</u> EN CITY, KS 67	7846		
Refund A	Amount			0.00					
	Comment:								
By orde	er of the Board	d of County Com	missioners of	Finney C	ounty		, Kansa	as.	
-		79-1701, 79-1701a		,io, O			, ranot		(Date)
(Per K.S	S.A. /9-14/5, /	/9-1/01, /9-1/018	i, and 79-1702)						(Date)

TAX ROLL CORRECTION - REAL ESTATE

AAELT014

Printed by / Date Time mchairez 2/26/2024 4:15:28PM

Taxpayer WHEA00057

System Control #

2024000133

WHEATLAND ELECTRIC COOPERATIVE INC

User Control# 2024000133 **Tax Year** 2022 Tract #

CAMA# <u>272-04-0-00-01-011-00-0-01</u>

Type of Correction Abate

PO BOX 1078

GARDEN CITY, KS 67846-1078

Tax Unit 85 GC 457 DD2 Quick Ref. R5623

Parcel 2720400001011000

S04, T24, R32W, ACRES 2.34, BEG 430.57` N SE COR SEC TH N 358` TH W 235.8` TH SWLY

				APPRAIS	ER SECTION (Va	lue) <u>Feb 22</u>	2024 3:23PM So	ondra Kendall Approved
App	raised Prior to	Correction:		Apprais	sed After Correcti	on:		
CL	Land	Imp	Total	CL	Land	lmp	Total	Net Change
ΞM	0	0	0	EM	1,870	12,840	14,710	14,710
DR	1,870	12,840	14,710	OR	0	0	0	-14,710
otal	1,870	12,840	14,710	Total	1,870	12,840	14,710	0
Asses	ssed Prior to C	orrection:		Assesse	ed After Correction	n:		
CL	Land	Imp	Total	CL	Land	Imp	Total	Net Change
EM	0	0	0	I ^{EM} _	0	0	0	0
DR	561	3,852	4,413	OR	0	0	0	-4,413
otal	561	3,852	4,413	Total	0	0	0	-4,413
DX			0	SDX			0 80	OX 0
c	comment: 20	— 23-1442-TX Pur	 suant 79-201 a	Second				
DX Tax D	ollars		0.00 568.66	SDX Ta	x Dollars	·	0.00 0.00	<u>0.00</u> -568.66
C	Comment:							
				TREASUR	ER SECTION (Su	mmary)		
_	e in Assessed	Value		<u>-4,413</u>	Type of Correction			
no SDX in	Mill Levy		128	.85800	Correction Code Tax Statement #			
pplicable	e in Levied Tax	Dollars		<u>568.66</u>	Owner WHEA00	0057		
		ption		0.00			C COOPERATIVE	EINC
Net Chang	e in SDX Exem	t Change in SDX Exemption t Change in Total Tax Dollars			<u>PO BOX</u>	l6-1078		
Net Chang Net Chang			=	<u>568.66</u>	GARDEN	1 UII I. NO 0704		
Net Chang Net Chang Net Chang	e in Total Tax D			568.66 568.66	<u>GARDEN</u>	N CITT, NS 0704	<u> </u>	
Net Chang Net Chang Net Chang Refund Am	e in Total Tax D				<u>GARDEN</u>	N C11 1, NS 0762		
Net Chang Net Chang Net Chang Refund Am	e in Total Tax D nount				GARDEN	NCII I, NO 0702		
Net Chang Net Chang Net Chang Refund Am	e in Total Tax D nount				GARDEN	NCII I, NS 070-		
Net Chang Net Chang Net Chang Refund Am C	e in Total Tax Inount Comment:		issioners of			VCIII, NS 070-	, Kansas.	(Date)

Approved by Commission: Attest by County Clerk:

TAX ROLL CORRECTION - REAL ESTATE

Printed by / Date Time mchairez 2/26/2024 4:15:28PM

AAELT014

System Control # User Control#

2024000134 **Tax Year** 2022

WHEATLAND ELECTRIC COOPERATIVE INC

2024000134 **CAMA#** <u>261-01-0-00-01-026-00-0-01</u> Tract # Type of Correction Abate

Quick Ref. R3098

PO BOX 1078

Approved by Commission:

Attest by County Clerk:

Taxpayer WHEA00057

Tax Unit 93 GC 457 DD1 **GARDEN CITY, KS 67846-1078**

Parcel <u>2610100001026000</u>

S01, T24, R33W, ACRES 1, TR BEG 1140' N & 50' W SE COR SW4 TH ALG RR R/W N 150' TH W 35' TH N 15' TH W 232'.18 TH S 165' TH E

			USD USD		<u>000</u>		W 35` TH N 1 267.18` TO P	<u>5` TH W 232`.18 TH S 165` TI OB</u>
heck Pay	yable to: WHEA	ATLAND ELECT	RIC COOPERA	TIVE INC	Property Lo	ocation 2840	N VFW RD - Ga	arden City, KS 67846
				APPRAIS	ER SECTION (Val	ue) <u>Feb 22</u>	2 2024 3:27PM S	ondra Kendall Approved
App	oraised Prior to	Correction:		Apprais	sed After Correction	on:		
CL	Land	Imp	Total	CL	Land	lmp	Total	Net Change
ΞM	0	0	0	EM	800	2,190	2,990	2,990
OR _	800	2,190	2,990	OR	0	0	0	-2,990
Total	800	2,190	2,990	Total	800	2,190	2,990	0
Asse	ssed Prior to Co	orrection:		Assesse	ed After Correction	n:		
CL	Land	Imp	Total	CL	Land	Imp	Total	Net Change
ΞM	0	0	0	l EM	0	0	о _Т	0
OR _	240	657	897	OR	0	0	0	-897
Total	240	657	897	Total	0	0	0	-897
SDX			0	SDX			0 S I	DX 0
ax Prior to .evy 129.	to Correction .89300 (Gen Tax	<u>116.52</u> 0.00	Tax Afte	RK SECTION (Tax) er Correction 129.89300 G	Gen Tax	0.00 0.00	Mia Chairez Order to Print Net Change -116.52 0.00
SDX Tax D	ollars		<u>116.52</u>	SDX Ta	x Dollars	52 /4	0.00	<u>-116.52</u>
(Comment:			l			I	
				TREASUR	ER SECTION (Sui	mmary)		
no SDX ir	ge in Assessed \ nfluence) e Mill Levy	/alue	<u>129</u>	<u>-897</u> .89300	Type of Correction Correction Code Tax Statement #			
Net Chang	ge in Levied Tax	Dollars	=	<u>116.52</u>	Owner WHEA00	057		
Net Chang	ge in SDX Exem	ption		0.00			C COOPERATIVE	<u>E INC</u>
Net Chang	ge in Total Tax D	ollars	=	<u>116.52</u>	<u>PO BOX</u> GARDEN	<u>1078</u> I CITY, KS 6784	46-1078	
Dafund An	mount			<u>116.52</u>	<u> </u>			
Keluliu Al								
	Comment:							
(Comment:	County Comm	issioners of	Finney Co	unty		, Kansas.	

TAX ROLL CORRECTION - REAL ESTATE

Printed by / Date Time

AAELT014

mchairez 2/26/2024 4:15:28PM

Taxpayer WHEA00069

System Control #

2024000135

Tax Year 2022

WHEATLAND ELECTRIC COOPERATIVE INC

User Control# 2024000135 **CAMA#** <u>275-22-0-00-01-004-00-0-01</u>

Type of Correction Abate

PO BOX 1078

GARDEN CITY, KS 67846-1078

Tax Unit 100 GC 457 SD1

Quick Ref. R13138

Parcel 2752200001004000

RENICK'S SUB---348, S22, T24, R32W, ACRES 0.34, S 105` TRS 6 & 7

Tract #

					APPRAIS	ER SECTION (Val	ue) <u>Feb 22</u>	2024 3:45P	M Sond	ra Kendall Approve
Арј	praised Prior	to Correction:			Apprais	sed After Correction	on:			
CL	Land	Imp	Total		CL	Land	Imp	Total		Net Change
-Μ	0	0	0		EM	270	5,010	5,280		5,280
R _	270	5,010	5,280		OR	0	0	0	I _	-5,280
otal	270	5,010	5,280	-	Total	270	5,010	5,280	Ι_	0
Asse	essed Prior to	Correction:			Assesse	ed After Correction	n:			
CL	Land	Imp	Total		CL	Land	lmp	Total		Net Change
EM	0	0	0	I	EM _	0	0	0	l	0
OR _	81	1,503	1,584	I	OR	0	0	0	l	-1,584
Total	81	1,503	1,584	Ì	Total	0	0	0	ĺ	-1,584
SDX			0	I	SDX			0	SDX	0
	Comment:	— 2023-1443-TX Purs	suant 79-201 a	S	econd		_			
					CI EI	DK SECTION (Tax)	Fob 2	6 2024 4.45	ONA NAIGA	Chairez Order to Dr
ax Prior	to Correction					RK SECTION (Tax)	<u>reb Zi</u>	<u>0 2024 4.15F</u>	IVI IVIIA	Chairez Order to Pr Net Change
.evy <u>130</u>		Gen Tax	<u>206.16</u>	ı		er Correction 130.15300 G	en Tax	0.00	ı	-206.16
		SDX \$	0.00	i	,		SDX \$	0.00	İ	0.00
DX Tax I	Oollars	••••	206.16		SDX Ta	x Dollars		0.00		<u>-206.16</u>
	Comment:			I					I	
				T	REASUR	ER SECTION (Sui	nmary)			
let Chan	ge in Assesse	d Value		<u>-1</u>	<u>,584</u>	Type of Correction	n Abate			
	nfluence)					Correction Code				
	e Mill Levy		<u>130</u>).1	<u>5300</u>	Tax Statement #	<u>9875</u>			
let Chan	ge in Levied T	ax Dollars	:	-20	<u>6.16</u>	Owner WHEA00	<u></u>	0 000DEDA	TN/= 181	10
let Chan	ge in SDX Exe	emption			0.00	WHEATL PO BOX	AND ELECTRI 1078	COOPERA	IIVE IN	<u>IC</u>
Net Chan	ge in Total Tax	Dollars	:	-20	<u>6.16</u>		<u> CITY, KS 678</u> 4	16-1078		
Refund A	mount			<u>20</u>	<u>16.16</u>					
	Comment:									

(Per K.S.A. 79-1475, 79-1701, 79-1701a, and 79-1702) (Date) Approved by Commission: Attest by County Clerk:

Approved by Commission: ____

Attest by County Clerk:

TAX ROLL CORRECTION - PERSONAL PROPERTY AAELT013

Printed by / Date Time mchairez 2/26/2024 10:53:39AM

System Control # 2024000104 **Tax Year** 2023 TaxPayer RAVI00001 RAVICHAGUA VARILLAS MIRIAM User Control# 2024000104 Doc# 19551 Cama # 274-18-0-40-27-005-00-0-Quick Ref. 12144 <u>607 N 12TH ST</u> **GARDEN CITY, KS 67846-5227** Tax Unit 1**GARDEN CITY** Property Location 102 N 2nd ST - Garden City, KS 67846 APPRAISER SECTION (Value) Feb 16 2024 2:51PM Ana Garcia Approved Appraised Prior To Correction: **Appraised After Correction: Net Change** Penalty % Penalty % 63,315 50.00 63,315 0.00 Non-Watercraft Assessed Prior To Correction: Non-Watercraft Assessed After Correction: Penalty 18,994 28,491 18,994 -9,497 9.497 18.994 0 Watercraft Only Assessed Prior To Correction: Watercraft Only Assessed After To Correction: 0 0 _____0 **Exempt Value:** Exempt Value: Comment: PER SIGNATURE DATE ADJUST PENALTY CLERK SECTION (Tax) Feb 26 2024 10:53AM Mia Chairez Order to Pri **Tax Prior To Correction: Tax After Correction: Net Change** 4559.52 Levy 160.033000 Gen Tax Levy Gen Tax 3039.68 -1,519.84 SB41 \$ SB41 \$ 0.00 0.00 0.00 Exempt Tax Dollars 4559.52 Exempt Tax Dollars 3039.68 -1,519.84 Comment: TREASURER SECTION (Summary) <u>Abate</u> Net Change in Assessed Value Type of Correction <u>-9,497</u> <u>CL</u> Mill Levy **Correction Code** 160.033000 Tax Statement # 25492 Net Change in Levied Tax Dollars -1,519.84 Comments PER SIGNATURE DATE ADJUST PENALTY **Net Change in Exempt Tax Dollars** 0.00 **Net Change in Total Tax Dollars** -1,519.84 **Refund Amount** 0.00 Comment: By order of the Board of County Commissioners (Finney County (Per K.S.A. 79-1475, 79-1701, 79-1701a, and 79-1702) (Date)

Attest by County Clerk:

TAX ROLL CORRECTION - PERSONAL PROPERTY AAELT013

Printed by / Date Time mchairez 2/26/2024 10:53:39AM

System Control # 2024000106 **Tax Year** 2023 TaxPayer LIRA00001 LIRA ROGELIO AGUERO User Control# 2024000106 Doc# 19771 Cama # 261-12-0-30-06-007-03-0-33 Quick Ref. 2401 W KANSAS AVE TRLR 10 **GARDEN CITY, KS 67846-4856** Tax Unit 93 GC 457 DD1 Property Location 2401 W KANSAS AVE # 10 - KS 67846 APPRAISER SECTION (Value) Feb 16 2024 5:28PM Ana Garcia Approved Appraised Prior To Correction: **Appraised After Correction:** Penalty % Penalty % **Net Change** 0.00 1,347 0 1,347 Non-Watercraft Assessed Prior To Correction: Non-Watercraft Assessed After Correction: Penalty Total Penalty 404 0 0 404 0 404 Watercraft Only Assessed Prior To Correction: Watercraft Only Assessed After To Correction: 0 0 0 0 0 _____ **Exempt Value:** Exempt Value: Comment: PURCHASED 2001 SPME TRL VIN-3790 ON 1/7/2023 CLERK SECTION (Tax) Feb 26 2024 10:53AM Mia Chairez Order to Pri **Tax Prior To Correction: Tax After Correction: Net Change** Levy 0.000000 Gen Tax 0.00 Levy Gen Tax 50.52 50.52 SB41 \$ SB41 \$ 0.00 0.00 0.00 Exempt Tax Dollars 0.00 Exempt Tax Dollars 50.52 50.52 Comment: TREASURER SECTION (Summary) Net Change in Assessed Value Type of Correction Escape <u>404</u> <u>CL</u> Mill Levy **Correction Code** 125.035000 Tax Statement # Net Change in Levied Tax Dollars 50.52 Comments PURCHASED 2001 SPME TRL VIN-3790 ON 1/7/2023 **Net Change in Exempt Tax Dollars** 0.00 **Net Change in Total Tax Dollars** 50.52 **Refund Amount** 0.00 Comment: By order of the Board of County Commissioners (Finney County (Per K.S.A. 79-1475, 79-1701, 79-1701a, and 79-1702) (Date) Approved by Commission:

Attest by County Clerk:

TAX ROLL CORRECTION - PERSONAL PROPERTY AAELT013

Printed by / Date Time mchairez 2/26/2024 10:53:39AM

System Control # 2024000137 **Tax Year** 2023 TaxPayer DOWL00007 **DOWLER JOHN FOREST** User Control# 2024000137 Doc# 19347 Cama # 296-13-0-30-06-001-00-0- Quick Ref. 14286 406 S ELM ST **PIERCEVILLE, KS 67868-9513** Tax Unit 110 P 457 Property Location 406 S Elm - Pierceville, KS 67868 **APPRAISER SECTION (Value)** Feb 26 2024 10:49AM Ana Garcia Approved **Appraised Prior To Correction: Appraised After Correction:** Penalty % Penalty % **Net Change** 8,592 0.00 0.00 -8,592 0 Non-Watercraft Assessed Prior To Correction: Non-Watercraft Assessed After Correction: Total Penalty 2,578 -2,578 2.578 0 0 Watercraft Only Assessed Prior To Correction: Watercraft Only Assessed After To Correction: 0 ____ 0 0 0 **Exempt Value: Exempt Value:** 0 Comment: TAX GRIEVANCE K.S.A. 79-1701e 2021 POLARIS VIN-6937 IT WAS MOVED TO GRAY COUNTY ON 7/1/22 CLERK SECTION (Tax) Feb 26 2024 10:53AM Mia Chairez Order to Pri **Tax Prior To Correction: Tax After Correction:** Net Change Levy 122.306000 Gen Tax 315.30 Levy Gen Tax 0.00 -315.30 WC Levy **SB41**\$ **WC Levy** SB41 \$ 0.00 0.00 0.00 Exempt Tax Dollars 315.30 Exempt Tax Dollars -315.30 0.00 Comment: TREASURER SECTION (Summary) <u>Abate</u> Net Change in Assessed Value Type of Correction <u>-2,578</u> <u>CL</u> Mill Levy **Correction Code** 122.306000 Tax Statement # 21412 Watercraft Levy Net Change in Levied Tax Dollars -315.30 Comments TAX GRIEVANCE K.S.A. 79-1701e 2021 POLARIS VIN-6937 IT WAS MOVED TO GRAY **Net Change in Exempt Tax Dollars** 0.00 COUNTY ON 7/1/22 **Net Change in Total Tax Dollars** -315.30 **Refund Amount** 0.00 Comment: By order of the Board of County Commissioners (Finney County (Per K.S.A. 79-1475, 79-1701, 79-1701a, and 79-1702) (Date) Approved by Commission:

Approved by Commission: _
Attest by County Clerk:

TAX ROLL CORRECTION - PERSONAL PROPERTY AAELT013

Printed by / Date Time mchairez 2/26/2024 10:53:39AM

System Control # 2024000136 **Tax Year** 2023 TaxPayer KIRC00017 KIRCHOFF RODNEY R & ELIZABETH A User Control# 2024000136 Doc# 18845 Cama # 237-36-0-00-00-002-00-0-00 Quick Ref. 2714 2002 N APACHE DR **GARDEN CITY, KS 67846-3701** Tax Unit 90 GC 457 Property Location 4570 N VFW RD - KS 67846 APPRAISER SECTION (Value) Feb 23 2024 11:09AM Sondra Kendall Approved **Appraised Prior To Correction: Appraised After Correction:** Penalty % Penalty % **Net Change** 6,500 0.00 4,000 0.00 -2,500 Non-Watercraft Assessed Prior To Correction: Non-Watercraft Assessed After Correction: Penalty Total Penalty 1,950 -750 1.950 0 1,200 0 1.200 Watercraft Only Assessed Prior To Correction: Watercraft Only Assessed After To Correction: 0 0 _____ 0 0 _____0 **Exempt Value: Exempt Value:** 0 Abatement per K.S.A 79-1701 e - two trucks being taxed when tagged as antique and on the tax roll CLERK SECTION (Tax) Feb 26 2024 10:53AM Mia Chairez Order to Pri **Tax Prior To Correction: Tax After Correction: Net Change** 146.78 Levy 122.320000 Gen Tax 238.52 Levy Gen Tax -91.74 **SB41**\$ SB41 \$ 0.00 0.00 0.00 Exempt Tax Dollars 238.52 Exempt Tax Dollars <u>-91.74</u> <u>146.78</u> Comment: TREASURER SECTION (Summary) <u>Abate</u> Net Change in Assessed Value Type of Correction <u>-750</u> TG Mill Levy **Correction Code** 122.320000 Tax Statement # 22705 Net Change in Levied Tax Dollars <u>-91.74</u> **Net Change in Exempt Tax Dollars** 0.00 Comments Abatement per K.S.A 79-1701 e - two trucks being taxed when tagged as antique and on the tax roll **Net Change in Total Tax Dollars** -91.74 **Refund Amount** 0.00 Comment: By order of the Board of County Commissioners (Finney County (Per K.S.A. 79-1475, 79-1701, 79-1701a, and 79-1702) (Date)

TAX ROLL CORRECTION - REAL ESTATE AAELT014

Printed by / Date Time mchairez 2/26/2024 10:57:23AM

Taxpayer LEAT00003

__....

LEATHERMAN DONALD J & AMY S

 System Control #
 2024000049

 User Control #
 2024000049

CAMA# 118-27-0-00-020-00-0-01

Tax Year 2023

Tract # 5 04994 2000(
Type of Correction Abate

Quick Ref. R1216

Prairie Grass Second Addition, S27, T22, R32W,

Lot 19, ACRES 5.77

<u>4095 BELGIAN CT</u> <u>GARDEN CITY, KS 67846-9387</u>

 Tax Unit
 25
 PV 457

 Parcel
 1182700000020000

USD <u>USD 457</u>

				APPR	AISER SECTION (Va	lue) <u>F</u> eb ´	5 Belgian CT 12 2024 5:14P	'M Maria	a Castillo Appro
Apr	oraised Prior to	o Correction:		App	raised After Correcti	on:			
CL	Land	Imp	Total	CL	Land	Imp	Total	I	Net Change
R	31,800	352,730	384,530	RR	31,800	342,420	374,220	İ	-10,310
otal	31,800	352,730	384,530	Tota	al 31,800	342,420	374,220		-10,310
Δ000	ssed Prior to 0	Correction:		. Δεεσ	essed After Correction	ın·		_	
L	Land	Imp	Total	CL	Land	Imp	Total	ı	Net Change
₹	3,657	40,564	44,221	RR	3,657	39,378	43,035	' 	-1,186
otal	3,657	40,564	44,221	Total	3,657	39,378	43,035	i	-1,186
ж —			4,836	SDX			4,836	SDX	0
(Comment: p	ayment under pr	otest 2023						
				С	LERK SECTION (Tax) <u>Feb</u>	<u>26 2024 10:57</u>	AM Mia	Chairez Order
	to Correction		F 000 04	Tax	After Correction				Net Change
evy <u>122.</u>	.03100	Gen Tax	<u>5,396.34</u>	Lev	y <u>122.03100</u>	Gen Tax	<u>5,251.60</u>	ļ	<u>-144.74</u>
		SDX \$	<u>96.72</u>			SDX \$	96.72		0.00
·			5,299.62 SDX Tax Dollars			·		1	0.00
X Tax C	ollars		<u>5,299.62</u>	SDX	(Tax Dollars	·	<u>5,154.88</u>	 	<u>-144.74</u>
	Oollars Comment:		<u>5,299.62</u>	SDX	(Tax Dollars	·			
			<u>5,299.62</u>		(Tax Dollars	mmary)			
(
t Chanç SDX ir	Comment: ge in Assessed ofluence)			TREAS	SURER SECTION (Su Type of Correcti Correction Code	on <u>Abate</u>			
t Chanç SDX ir	Comment: ge in Assessed			TREAS	SURER SECTION (Su	on <u>Abate</u>			
t Chanç SDX ir plicable	Comment: ge in Assessed ofluence)	i Value	122.	TREAS	SURER SECTION (Su Type of Correcti Correction Code Tax Statement # Owner LEATOOC	on <u>Abate</u> TP 4217	<u>5,154.88</u>		
t Chang SDX in plicable t Chang	Comment: ge in Assessed nfluence) e Mill Levy	l Value ax Dollars	122.	TREAS -1,186 03100	Type of Correcti Correction Code Tax Statement # Owner LEATOOC LEATHE	on <u>Abate</u> TP 4217 003 RMAN DONAL	<u>5,154.88</u>	1	
et Chang o SDX ir oplicable et Chang	Comment: ge in Assessed ofluence) e Mill Levy ge in Levied Ta	i Value ax Dollars mption	<u>122.</u>	TREAS -1,186 03100 144.74	Type of Correcti Correction Code Tax Statement # Owner LEATOOC LEATHE 4095 BE	on <u>Abate</u> TP 4217	5,154.88 5,154.88	1	

Comment:

By order of the Board of County Commissioners of	Finney County	, Kansas.	
(Per K.S.A. 79-1475, 79-1701, 79-1701a, and 79-1702)			(Date)
Approved by Commission:			
Attest by County Clerk:			

TAX ROLL CORRECTION - REAL ESTATE AAELT014

Printed by / Date Time mchairez 2/26/2024 10:57:23AM

Taxpayer STAA00026

STAATS NORMAN H & LUETTA J **LIVING TRUST**

2815 N JENNIE BARKER RD **GARDEN CITY, KS 67846-9045** System Control # 2024000050 User Control#

2024000050

CAMA# <u>272-04-0-00-01-009-12-0-01</u>

Tax Unit 2 **GARDEN CITY DD2**

Parcel <u>2720400001009120</u> IISD 457

Tax Year 2023

Tract # 0 07910 00000 Type of Correction Abate

Quick Ref. <u>R306255</u>

Hamptons Phase One, The, S04, T24, R32W, BLOCK 01, Lot 01, ACRES 1.04

		USD USE	O 45	<u>57</u>						
					Property	/ Location 28	15 N Jennie Ba	rker RD	- Garden City, KS 678	346
			Α	APPRAI	ISER SECTION (Value) <u>Feb</u>	13 2024 9:32A	M Son	dra Kendall Approved	
ppraised Prio	r to Correction:			Appra	ised After Corre	ction:				
Land	Imp	Total		CL	Land	lmp	Total		Net Change	
10,200	661,430	671,630		RU	10,200	532,310	542,510	Ι _	-129,120	
10,200	661,430	671,630		Total	10,200	532,310	542,510	Ι _	-129,120	
sessed Prior t	o Correction:			Asses	sed After Correc	tion:				
Land	Imp	Total		CL	Land	lmp	Total		Net Change	
1,173	76,064	77,237		RU	1,173	61,216	62,389		-14,848	
1,173	76,064	77,237		Total	1,173	61,216	62,389	1	-14,848	
		4,836		SDX			4,836	SDX	0	
Comment:	2023 PAYMENT	UNDER PROTES	<u>ST</u>							
				CLI	ERK SECTION (1	ax) Feb	o 26 2024 10:57	AM Mia	a Chairez Order to Print	
or to Correctio	n				`	,			Net Change	
61.55100	Gen Tax	<u>12,477.72</u>	I			Gen Tax	10,079.02	I	<u>-2,398.70</u>	
	SDX \$	96.72	į			SDX \$	96.72	į	0.00	
c Dollars		<u>12,381.00</u>	 	SDX 1	Гах Dollars		9,982.30		<u>-2,398.70</u>	
Comment:			'					'		
			TF	REASU	RER SECTION (Summary)				
inge in Assess	ed Value	=	14,	848	Type of Corre	ction Abate				
•		404		400	Correction Code <u>TP</u>					
•	Tay Dollars									
•		<u>-2.</u>			-		<u>& LUETTA J</u>			
•	•	-2								
_		_			GARL	EN CITY, KS 67	<u> 7846-9045</u>			
0										
Comment:										
	Land 10,200 10,200 seessed Prior t Land 1,173 1,173 Comment: or to Correctio 61.55100 x Dollars Comment: ange in Assess X influence) ble Mill Levy ange in Levied	10,200 661,430 10,200 661,430 seessed Prior to Correction: Land Imp 1,173 76,064 1,173 76,064 Comment: 2023 PAYMENT or to Correction 61.55100 Gen Tax SDX \$ x Dollars Comment: ange in Assessed Value (influence) ble Mill Levy ange in Levied Tax Dollars ange in SDX Exemption ange in Total Tax Dollars Amount	Appraised Prior to Correction: Land Imp Total 10,200 661,430 671,630 10,200 661,430 671,630 Seessed Prior to Correction: Land Imp Total 1,173 76,064 77,237 1,173 76,064 77,237 4,836 Comment: 2023 PAYMENT UNDER PROTE Or to Correction 61.55100 Gen Tax 12,477.72 SDX \$ 96.72 x Dollars	Appraised Prior to Correction: Land Imp Total 10,200 661,430 671,630 10,200 661,430 671,630 Issessed Prior to Correction: Land Imp Total 1,173 76,064 77,237 1,173 76,064 77,237 4,836 Comment: 2023 PAYMENT UNDER PROTEST Or to Correction 61.55100 Gen Tax 12,477.72 SDX \$ 96.72 x Dollars	Appraised Prior to Correction:	APPRAISER SECTION (Appraised Prior to Correction: Land Imp Total CL Land 10,200 661,430 671,630 RU 10,200 10,200 661,430 671,630 Total 10,200 10,200 661,430 671,630 Total 10,200 10,200 661,430 671,630 Total 10,200 10,200 661,430 671,630 Total 10,200 10,200 661,430 671,630 Total 10,200 10,200 661,430 671,630 Total 10,200 10,200 661,430 671,630 Total 10,200 10,200 661,430 671,630 Total 10,200 10,200 661,430 671,630 Total 10,200 1,173 76,064 77,237 RU 1,173 1,173 76,064 77,237 Total 1,173 1,173 76,064 77,237 Total 1,173 4,836 SDX Comment: 2023 PAYMENT UNDER PROTEST CLERK SECTION (Tax After Correction Levy 161.55100 SDX \$ 96.72	APPRAISER SECTION (Value) Feb	Property Location 2815 N Jennie Ba	APPRAISER SECTION (Value) Feb 13 2024 9:32AM Some Suppraised Prior to Correction: Appraised After Correction: Land	Property Location 2815 N Jennile Barker RD - Garden City, KS 678

By order of the Board of County Commissioners of	Finney County	, Kansas.	
(Per K.S.A. 79-1475, 79-1701, 79-1701a, and 79-1702)			(Date)
Approved by Commission:			
Attest by County Clerk:			

TAX ROLL CORRECTION - REAL ESTATE AAELT014

Printed by / Date Time mchairez 2/26/2024 10:57:23AM

Taxpayer GOLD00051

GOLDEN PLAINS CREDIT UNION

PO BOX 459 **GARDEN CITY, KS 67846-0459** System Control # 2024000051 User Control# <u>2024000051</u> **CAMA#** <u>272-04-0-00-01-001-03-0-01</u>

Tax Year 2023 Tract # Type of Correction Abate

Quick Ref. R312395

Torres Addition No. 2---974, S04, T24, R32W, BLOCK 01, Lot 01, ACRES 4.98

Tax Unit <u>85</u> <u>GC 457 DD2</u> Parcel <u>2720400001001030</u>

<u>USD 457</u> USD

						Property	Location 318	35 N Jennie Ba	rker RD	- Garden City, KS	67846
					APPRAI	SER SECTION (V	alue) <u>Feb</u>	13 2024 9:38A	M Sond	ra Kendall Approve	<u></u>
	Appraised Prior	to Correction:			Appra	ised After Correc	tion:				
CL	Land	Imp	Total	-	CL	Land	lmp	Total		Net Change	
RR	29,900	562,810	592,710		RR	29,900	519,750	549,650	Ι _	-43,060	
Total	29,900	562,810	592,710	١	Total	29,900	519,750	549,650	I _	-43,060	
Α	ssessed Prior to	Correction:			Assess	sed After Correcti	on:			_	
CL	Land	Imp	Total	Ι	CL	Land	Imp	Total	1	Net Change	
RR	3,439	64,723	68,162	ĺ	RR	3,439	59,771	63,210	İ	-4,952	
Total	3,439	64,723	68,162	Ì	Total	3,439	59,771	63,210	Ī	-4,952	
SDX			4,836	ı	SDX			4,836	SDX	0	
	Comment:	2023 PAYMENT L	JNDER PROTE	ST		ERK SECTION (Ta	v) Feb	26 2024 10:57	ΔM Mia	Chairez Order to F	Print
Tav Dri	or to Correction					•	<u>1 CD</u>	20 2024 10.01	AIVI IVIIG	Net Change	<u> </u>
	123.83800	Gen Tax	<u>8,441.06</u>	ı		fter Correction 123.83800	Gen Tax	7,827.80	ı	-613.26	
		SDX \$	<u>96.72</u>	i	,		SDX \$	96.72		0.00	
SDX Ta	ax Dollars		<u>8,344.34</u>		SDX 1	Tax Dollars		7,731.08		<u>-613.26</u>	
	Comment:			ı					1		
				Т	REASU	RER SECTION (S	ummary)				
(no SD	ange in Assesse X influence) able Mill Levy	d Value	12		. <u>952</u> 3800	Type of Correction Coc Tax Statement	le <u>TP</u>				
Net Ch	ange in Levied T	ax Dollars			3.26	Owner TORRO	0188				
Net Ch	ange in SDX Exe	emption			0.00		S JOSE & ELIZ		L		
	ange in Total Tax				3.26		ELLOWSTAR S				
Refund	d Amount				0.00	GARDE	EN CITY, KS 67	<u>040-0987</u>			

Comment:

By order of the Board of County Commissioners of	Finney County	, Kansas	
(Per K.S.A. 79-1475, 79-1701, 79-1701a, and 79-1702)			(Date)
Approved by Commission:			
Attest by County Clerk:			

TAX ROLL CORRECTION - REAL ESTATE AAELT014

Printed by / Date Time mchairez 2/26/2024 10:57:23AM

Taxpayer WEHK00044

System Control #

2024000052

Tax Year 2023 Tract # 1 00903 01000

Quick Ref. R2691

WEHKAMP BRENDA D TRUST

User Control# 2024000052 **CAMA#** 236-24-0-00-001-00-0-01

Type of Correction Abate

6455 N US HIGHWAY 83

GARDEN CITY, KS 67846-9688

Approved by Commission:

Attest by County Clerk:

Tax Unit 90 GC 457

Parcel <u>236240000001000</u>

S24, T23, R33W, ACRES 8.74, A TR BEG 566.8' S OF NE COR TH S 605.9' TH W 930.5' TH NELY 525.2` TH NELY 719.5` TO POB LESS

			USD USD	<u>457</u>			RD/RW	<u> </u>	NELY 719.5 TO POB LE
Check Pa	ayable to: <u>WE⊦</u>	HKAMP BRENDA	A D TRUST		Property L	ocation 64	55 N Hwy 83 -	Garden	City, KS 67846
				APPRAISE	R SECTION (Va	lue) <u>Feb</u>	13 2024 9:46A	M Sond	ra Kendall Approved
Ap	praised Prior to	Correction:		Apprais	ed After Correct	ion:			
CL	Land	Imp	Total	CL	Land	lmp	Total		Net Change
CR _	9,650	312,080	321,730	CR	9,650	183,310	192,960	_	-128,770
RR _	44,050	381,370	425,420	RR	44,050	506,820	550,870	_	125,450
Гotal _	53,700	693,450	747,150	Total	53,700	690,130	743,830	I _	-3,320
Ass	essed Prior to (Correction:		Assesse	d After Correction	on:			
CL	Land	Imp	Total	CL	Land	lmp	Total		Net Change
CR	2,413	78,020	80,433	CR	2,413	45,828	48,241	ı	-32,192
RR _	5,066	43,858	48,924	RR	5,066	58,284	63,350	i	14,426
Total _	7,479	121,878	129,357	Total	7,479	104,112	111,591	I	-17,766
SDX			4,836	SDX			4,836	SDX	0
	Comment: 2	023 PAYMENT 0	JNDER PROTES	<u>.T</u>		•			
				CLER	K SECTION (Tax	k) <u>Feb</u>	<u>26 2024 10:57</u>	AM Mia	Chairez Order to Print
	to Correction	Can Tau	45 000 04		r Correction				Net Change
Levy <u>122</u>	<u>2.32000</u>	Gen Tax	15,822.94	Levy 1	22.32000	Gen Tax	<u>13,649.82</u>	<u> </u>	<u>-2,173.12</u>
		SDX \$	<u>96.72</u>			SDX \$	<u>96.72</u>		0.00
SDX Tax	Dollars		<u>15,726.22</u>	SDX Tax	Dollars		<u>13,553.10</u>	i	<u>-2,173.12</u>
	Comment:		·						
				TREASURE	R SECTION (S	ımmary)			
Net Chan	nge in Assessed	l Value	<u>-1</u>	17,766	Type of Correct	on Abate			
	influence)				Correction Cod				
	le Mill Levy		<u>122.</u>		Tax Statement #				
	nge in Levied Ta		<u>-2,1</u>	173.12	Owner WEHKO		D TOUCT		
Net Chan	nge in SDX Exer	mption		0.00		MP BRENDA JS HIGHWAY			
Net Chan	nge in Total Tax	Dollars	<u>-2,1</u>	173.12		N CITY, KS 67			
Refund A	Amount		<u>2,´</u>	<u>173.12</u>			<u>—</u>		
	Comment:								
By orde	er of the Board	of County Com	missioners of	Finney Cou	ınty		, Kansa	as	
/D 1/	S Δ 79 ₋ 1475 79	-1701, 79-1701	a. and 79-1702)						(Date)

TAX ROLL CORRECTION - REAL ESTATE AAELT014

Printed by / Date Time mchairez 2/26/2024 10:57:23AM

Taxpayer RIVA00011

System Control #

2024000053 2024000053

Tax Year 2023 Tract # 0 03446 01000

RIVAS NORLAN B

User Control#

Type of Correction Abate

CAMA# 273-07-0-30-26-010-01-0-01

Quick Ref. R8256

658 WHEATRIDGE RD **GARDEN CITY, KS 67846-3338**

Tax Unit 1 **GARDEN CITY** Jones, N. C. Addition, S07, T24, R32W, BLOCK

Parcel <u>2730703026010010</u>

USD <u>USD 457</u> 01, Lot 01 - 02, W2 & E2 LOTS 19 & 20

					_	Property Lo	cation 50	7 W Kansas AV	′E - Gar	rden City, KS 67846
				-	APPRAI	ISER SECTION (Value	ue) <u>Feb</u>	13 2024 9:57A	M Sond	Ira Kendall Approved
Ap	praised Prior	to Correction:			Appra	ised After Correction	n:			
CL	Land	Imp	Total		CL	Land	lmp	Total		Net Change
CU _	22,800	227,970	250,770		CU	22,800	170,780	193,580	Ι_	-57,190
Total _	22,800	227,970	250,770	I	Total	22,800	170,780	193,580	I _	-57,190
Ass	essed Prior to	Correction:			Asses	sed After Correction	1:			
CL	Land	Imp	Total		CL	Land	Imp	Total		Net Change
CU _	5,700	56,993	62,693	ı	CU	5,700	42,695	48,395	I	-14,298
Total	5,700	56,993	62,693	· 	Total	5,700	42,695	48,395	İ	-14,298
SDX			0	ı	SDX			0	SDX	0
	Comment:	2023 PAYMENT	UNDER PROTES	<u>S1</u>		ERK SECTION (Tax)	<u>Fet</u>	26 2024 10:57	'AM Mia	Chairez Order to Print
Tax Prior	to Correction	l			Tax A	fter Correction				Net Change
_evy <u>16</u>	0.03300	Gen Tax	<u>10,032.96</u>	ı	Levy	<u>160.03300</u> G	en Tax	7,744.80	I	<u>-2,288.16</u>
		SDX \$	0.00	ļ			SDX \$	0.00	ĺ	0.00
DX Tax	Dollars		10,032.96		SDX 1	Tax Dollars		<u>7,744.80</u>	 	<u>-2,288.16</u>
	Comment:			1					I	
				Т	REASU	RER SECTION (Sur	nmary)			
	nge in Assesse influence)	ed Value	Ξ	-14	<u>,298</u>	Type of Correction Code	n <u>Abate</u> <u>TP</u>			
Applicab	le Mill Levy		<u>160</u>	.03	<u>3300</u>	Tax Statement #	<u>10896</u>			
	nge in Levied		<u>-2,</u>	.28	<u>8.16</u>	Owner RIVA0001				
let Char	nge in SDX Exc	emption			0.00	RIVAS NO 658 WHF	<u>DRLAN B</u> ATRIDGE R	D		
Net Char	nge in Total Ta	x Dollars	<u>-2,</u>		<u>8.16</u>		CITY, KS 67			
Refund A	Amount				0.00					
	Comment:									
	-									

By order of the Board of County Commissioners of **Finney County** , Kansas. (Per K.S.A. 79-1475, 79-1701, 79-1701a, and 79-1702) (Date) Approved by Commission: Attest by County Clerk:

TAX ROLL CORRECTION - REAL ESTATE AAELT014

Printed by / Date Time mchairez 2/26/2024 10:57:23AM

Taxpayer KSLL00007

K & S LLC

DBA CLARION INN 1911 E KANSAS PLZ **GARDEN CITY, KS 67846-6201** System Control # 2024000054 User Control#

2024000054 **CAMA#** <u>273-08-0-40-17-001-00-0-01</u>

Tax Unit 1 **GARDEN CITY**

Parcel <u>2730804017001000</u>

USD <u>USD 457</u>

Tax Year 2023

Tract # 0 05948 00000 Type of Correction Abate

Quick Ref. R9972

Clarion Addition---897, S08, T24, R32W, BLOCK 01, Lot 01, ACRES 4.98

			USD USD	<u>457</u>	-			044 = 17 = -			
				AP	DDA	Property SER SECTION (V				rden City, KS 67846	
				AP	PRAI	SER SECTION (V	alue) <u>Fel</u>	<u> </u>	AM Son	dra Kendall Approved	
	Appraised Prior	to Correction:				ised After Correc	tion:				
CL	Land	lmp	Total		CL	Land	lmp	Total		Net Change	
CU	602,500	2,815,110	3,417,610	(CU	602,500	2,739,690	3,342,190	Ι_	-75,420	
Total	602,500	2,815,110	3,417,610	1	Total	602,500	2,739,690	3,342,190	Ι_	-75,420	
A	Assessed Prior to	o Correction:		Α	ssess	sed After Correcti	on:				
CL	Land	Imp	Total	C	CL	Land	Imp	Total		Net Change	
CU	150,625	703,778	854,403	С	U	150,625	684,923	835,548	1	-18,855 	
Total	150,625	703,778	854,403	T	otal	150,625	684,923	835,548	1	-18,855	
SDX			0	s	DX			0	SDX	0	
	Comment:	2023 PAYMENT	UNDER PROTES	<u>T</u>							
										0	
					CLE	ERK SECTION (Ta	x) <u>Fe</u>	eb 26 2024 10:57	'AM Mia	Chairez Order to Prir	<u>11</u>
Tax Prior to Correction Levy 160.03300 Gen Tax			136,732.68			ter Correction				Net Change	
Levy	100.03300			L	Levy	160.03300	Gen Tax	<u>133,715.26</u>		<u>-3,017.42</u>	
		SDX \$	0.00				SDX \$	0.00		0.00	
SDX T	ax Dollars		136,732.68	,	SDX T	ax Dollars		<u>133,715.26</u>	i	<u>-3,017.42</u>	
	Comment:										
				TRE	EASU	RER SECTION (S	ummary)				
	hange in Assess	ed Value	<u>-1</u>	8,85	<u>55</u>	Type of Correction Abate					
•	OX influence)		400		20	Correction Code TP					
	cable Mill Levy	Tax Dollars	<u>160.0</u>			Tax Statement # <u>7941</u> Owner KSLL00007					
	nange in Levieu nange in SDX Ex		<u>-3,0</u>	017.4		K&SL					
	hange in Total Ta	•	-3 ∪	0.0 17.2		<u>1911 E</u>	KANSAS PLZ	<u>7</u>			
	d Amount		<u>-3,017.42</u> 0.00			<u>GARDEN CITY, KS 67846-6201</u>					
	Comment:										

By order of the Board of County Commissioners of	Finney County	, Kansas.	
(Per K.S.A. 79-1475, 79-1701, 79-1701a, and 79-1702)			(Date)
Approved by Commission:			
Attest by County Clerk:			

TAX ROLL CORRECTION - REAL ESTATE AAELT014

Printed by / Date Time mchairez 2/26/2024 10:57:23AM

Taxpayer WHAR00012

System Control #

WHARTON'S LIMITED LLC

User Control # 2024000055

Tract # 0 01497 00000

Type of Correction Abate

906 N 10TH ST

CAMA # 274-18-0-10-35-005-00-0-01

Quick Ref. R11272

GARDEN CITY, KS 67846-5208

 Tax Unit
 1
 GARDEN CITY

 Parcel
 2741801035005000

STEVENS 2ND ADDITION---392, S18, T24, R32W, BLOCK 31, Lot 04 - 05, & N 7" OF LOT 6

USD <u>USD 457</u>

Check F	Payable to: <u>W</u> ⊦	IARTON'S LIMITE		<u>'U 4</u>	<u>.51</u>	Property I	Location 515	5 N Main ST - 0	Garden (City, KS 67846
					APPRAI	ISER SECTION (V	alue) <u>Feb</u>	13 2024 10:41	AM Sond	lra Kendall Approved
Α	ppraised Prior	to Correction:			Appra	nised After Correct	tion:			
CL	Land	Imp	Total	ı	CL	Land	Imp	Total	I	Net Change
CU	13,130	189,430	202,560	İ	CU	13,130	179,070	192,200	I _	-10,360
otal	13,130	189,430	202,560		Total	13,130	179,070	192,200	I _	-10,360
As	sessed Prior to	Correction:			Asses	sed After Correcti	on:			_
CL	Land	Imp	Total	Ι	CL	Land	lmp	Total	1	Net Change
CU	3,283	47,358	50,641	i	CU	3,283	44,768	48,051	i I	-2,590
Total -	3,283	47,358	50,641	İ	Total	3,283	44,768	48,051		-2,590
SDX			0	Ι	SDX			0	SDX	0
	Comment:	2023 PAYMENT I	JNDER PROTE	ST					•	
					CLI	ERK SECTION (Ta	x) <u>Feb</u>	26 2024 10:57	AM Mia	Chairez Order to Print
ax Pric	or to Correction					fter Correction				Net Change
evy <u>10</u>	60.03300	Gen Tax	<u>8,104.24</u>	1	Levy	<u>160.03300</u>	Gen Tax	<u>7,689.76</u>		<u>-414.48</u>
		SDX \$	0.00				SDX \$	0.00		0.00
SDX Tax	x Dollars		<u>8,104.24</u>	SDX Tax Dollars		7,689.76		<u>-414.48</u>		
				- 1					1	
	Comment:			ı					I	
	Comment:			 	REASU	RER SECTION (S	ummary)		<u> </u>	
Net Cha	Comment:	d Value			REASU	RER SECTION (S			1	
no SDX	inge in Assesse (influence)	d Value				·	ion <u>Abate</u>		I 	
no SDX	inge in Assesse	d Value	16	<u>-2</u>		Type of Correct	ion <u>Abate</u> e <u>TP</u>		1	
no SDX Applica let Cha	inge in Assesse (influence) ble Mill Levy inge in Levied T	ax Dollars	<u>16</u>	<u>-2</u> 0.03	2,590	Type of Correct Correction Cod Tax Statement :	ion Abate le TP # 1066		1	
no SDX Applica Net Cha	inge in Assesse (influence) ble Mill Levy	ax Dollars	16	<u>-2</u> 0.03	2,590 3300	Type of Correct Correction Cod Tax Statement : Owner <u>WHARG</u>	ion <u>Abate</u> le <u>TP</u> # 1066 00012 TON'S LIMITED	LLC	1	
(no SD) Applica Net Cha Net Cha	inge in Assesse (influence) ble Mill Levy inge in Levied T	ax Dollars	<u>16</u>	<u>-2</u> 0.03 -41	2,590 3300 4.48	Type of Correct Correction Cod Tax Statement Owner WHARD WHARD	ion Abate le TP # 1066		I	

Comment:

by order of the board of County Commissioners of	Finney County	, Kansas.	
(Per K.S.A. 79-1475, 79-1701, 79-1701a, and 79-1702)			(Date)
Approved by Commission:			
Attest by County Clerk:			

TAX ROLL CORRECTION - REAL ESTATE AAELT014

Printed by / Date Time mchairez 2/26/2024 10:57:23AM

Taxpayer WHAR00015

WHARTON'S FOR EVERY BLOOMIN

THING INC 906 N 10TH ST

GARDEN CITY, KS 67846-5208

System Control #
User Control #

2024000056

2024000056

CAMA # 274-18-0-20-09-002-00-0-01

Tax Year 2023

Tract # 0 01124 00000 Type of Correction Abate

Quick Ref. R11435

JONES ADDITION---205, S18, T24, R32W, BLOCK 25, W 65' LOTS 1 & 2 EXC S 2' LOT 2

 Tax Unit
 1
 GARDEN CITY

 Parcel
 2741802009002000

USD <u>USD 457</u>

Check Pa	yable to: <u>W</u> H	IARTON'S FOR E\	/ERY BLOOMI	<u>N</u>		Property Lo	ocation 506	Buffalo Jones	SAVE - 0	Garden City, KS 6784
				AP	PRAI	SER SECTION (Val	ue) Feb 1	3 2024 10:47	AM Sono	Ira Kendall Approved
Арі	praised Prior t	to Correction:		Α	pprai	ised After Correction	on:			
CL	Land	Imp	Total	(CL	Land	Imp	Total		Net Change
CU	7,700	6,320	14,020	0	U	7,700	5,800	13,500	Ι _	-520
Total	7,700	6,320	14,020	T	otal	7,700	5,800	13,500	Ι _	-520
Asse	essed Prior to	Correction:	<u> </u>	As	ssess	sed After Correction	n:			
CL	Land	Imp	Total	C	L	Land	lmp	Total	1	Net Change
CU	1,925	1,580	3,505	i CI	U	1,925	1,450	3,375	I	-130
Total	1,925	1,580	3,505	To	otal	1,925	1,450	3,375		-130
SDX			0	SI	DΧ			0	SDX	0
	Comment:	2023 PAYMENT U	NDER PROTE	<u> </u>	CLE	ERK SECTION (Tax)	Feb 2	<u>26 2024 10:57</u>	'AM Mia	Chairez Order to Prin
Tax Prior	to Correction			т	ax Af	ter Correction				Net Change
Levy <u>160</u>	0.03300	Gen Tax	<u>560.92</u>	_			en Tax	<u>540.12</u>	1	<u>-20.80</u>
		SDX \$	0.00	ĺ			SDX \$	0.00		0.00
SDX Tax [Dollars		560.92	¦ s	DX T	ax Dollars		<u>540.12</u>	 	<u>-20.80</u>
	Comment:									
				TRE	ASUI	RER SECTION (Sui	mmary)			
	ge in Assesse	d Value		<u>-13</u>	0	Type of Correction				
•	nfluence)					Correction Code	<u>TP</u>			
	e Mill Levy		<u>160</u>	.0330	0	Tax Statement #	<u>8407</u>			
•	ge in Levied T			<u>-20.8</u>		Owner WHAR00		DV BI OOMI	NI.	
	ge in SDX Exe			0.0	0.00 WHARTON'S FOR EVERY BLOOMIN 906 N 10TH ST					
Net Chan	ge in Total Tax	c Dollars		<u>-20.8</u>	<u>80</u>		CITY, KS 678	<u>46-5208</u>		
Dofund A	mount			20.8	· O					

Comment:

Refund Amount

By order of the Board of County Commissioners of	Finney County	, Kansas	
$(\text{Per K.S.A.}\ 79\text{-}1475,\ 79\text{-}1701,\ 79\text{-}1701a,\ \text{and}\ 79\text{-}1702)$			(Date)
Approved by Commission:			
Attest by County Clerk:			

20.80

TAX ROLL CORRECTION - REAL ESTATE AAELT014

Printed by / Date Time mchairez 2/26/2024 10:57:23AM

Taxpayer WHAR00015

WHARTON'S FOR EVERY BLOOMIN

THING INC 906 N 10TH ST

GARDEN CITY, KS 67846-5208

 System Control #
 2024000057

 User Control #
 2024000057

CAMA# 274-18-0-20-13-001-00-0-01

Tax Unit 1 GARDEN CITY

Parcel 2741802013001000 **USD** USD 457

Tax Year 2023

Tract # 0 00880 00000

Type of Correction Abate

Quick Ref. R11475

JONES ADDITION---205, S18, T24, R32W, BLOCK 12, BEG 25 S NE COR LOT 2 TH N 120(S) TH NE 160(S) TH S 187(S) TH E 146 TO

POB

Check Payable to: WHARTON'S FOR EVERY BLOOMIN Property Location 625 N 10th ST - Garden City, KS 67846

				APPRAISE	ER SECTION (Va	lue) <u>Feb 13</u>	2024 10:50AM	Sondra Kendall Approv
	Appraised Prior to	Correction:		Appraise	ed After Correcti	on:		
CL	Land	Imp	Total	CL	Land	lmp	Total	Net Change
CU	21,700	27,480	49,180	CU	21,700	25,200	46,900	-2,280
Total	21,700	27,480	49,180	Total	21,700	25,200	46,900	-2,280
Α	ssessed Prior to C	orrection:		Assesse	d After Correction	n:		
CL	Land	Imp	Total	CL	Land	Imp	Total	Net Change
CU	5,425	6,870	12,295	CU _	5,425	6,300	11,725	-570
Total	5,425	6,870	12,295	Total	5,425	6,300	11,725	-570
SDX			0	SDX			0 s	DX 0

Comment: 2023 PAYMENT UNDER PROTES

			CLERK SECTION (Tax)	Feb 26 2024 10:5	7AM Mia	Chairez Order to Print	
Tax Prior to Correct	ion		Tax After Correction				Net Change	
Levy <u>160.03300</u>	Gen Tax	<u>1,967.62</u>	Levy <u>160.03300</u>	Gen Tax	<u>1,876.40</u>		<u>-91.22</u>	
	SDX \$	0.00		SDX \$	0.00		0.00	
SDX Tax Dollars		<u>1,967.62</u>	SDX Tax Dollars		<u>1,876.40</u>		<u>-91.22</u>	
Comment:			l			1		

TREASURER SECTION (Summary)

Net Change in Assessed Value	<u>-570</u>	Type of Correction Abate
(no SDX influence)		Correction Code <u>TP</u>
Applicable Mill Levy	<u>160.03300</u>	Tax Statement # 9572
Net Change in Levied Tax Dollars	<u>-91.22</u>	Owner WHAR00015
Net Change in SDX Exemption	0.00	WHARTON'S FOR EVERY BLOOMIN
Net Change in Total Tax Dollars	<u>-91.22</u>	<u>906 N 10TH ST</u> GARDEN CITY, KS 67846-5208
Refund Amount	<u>91.22</u>	<u>5, 11 5 11 1, 110 67 610 62 60</u>

Comment:

By order of the Board of County Commissioners of (Per K.S.A. 79-1475, 79-1701, 79-1701a, and 79-1702)	Finney County	, Kansas.	(Date)
Approved by Commission:			
Attest by County Clerk:			

TAX ROLL CORRECTION - REAL ESTATE AAELT014

Printed by / Date Time mchairez 2/26/2024 10:57:23AM

Taxpayer WALT00009

WALTZ RONNIE K & BETTY A

795 MIDSTATES DR DR GARDEN CITY, KS 67846-8125

Attest by County Clerk:

 System Control #
 2024000058

 User Control #
 2024000058

 CAMA #
 275-15-0-00-06-027-01-0-00

Tax Year 2023
Tract #

Type of Correction Abate Quick Ref. R12513

Foltz Resurvey Lot Split Lots 3 & 6---619A, S15,

T24, R32W, Lot 03, ACRES 1

Tax Unit 90 GC 457

Parcel <u>2751500006027010</u>

			USD USE) 4	<u>57</u>						
						Property	Location 79	5 Mid-State DR	- Gar	den City, KS 67846	
				-	APPRAI	SER SECTION (\	/alue) <u>Feb</u>	13 2024 11:10	AM So	ndra Kendall Approved	
	Appraised Prior t	o Correction:			Appra	ised After Correc	ction:				
CL	Land	Imp	Total	I	CL	Land	Imp	Total	I	Net Change	
CR	29,400	76,360	105,760		CR	26,850	76,360	103,210	1	-2,550	
RR	29,100	357,950	387,050		RR	27,900	357,950	385,850		-1,200	
Total	58,500	434,310	492,810	I	Total	54,750	434,310	489,060	l	-3,750	
A	ssessed Prior to	Correction:			Assess	sed After Correct	tion:				
CL	Land	Imp	Total	l	CL	Land	Imp	Total	I	Net Change	
CR	7,350	19,090	26,440	İ	CR	6,713	19,090	25,803	İ	-637	
RR	3,347	41,164	44,511	I	RR	3,209	41,164	44,373	i I	-138	
Total	10,697	60,254	70,951		Total	9,922	60,254	70,176		-775	
SDX			4,836		SDX			4,836	SDX	0	
	Comment: 2	2023 PAYMENT U	NDER PROTES	ST				_			
					CLE	RK SECTION (T	ax) Feb	26 2024 10:57	'AM M	ia Chairez Order to Print	
Tax Pri	or to Correction					ter Correction	<u> </u>	20 202+ 10.01	7 (IVI IVI	Net Change	
	122.32000	Gen Tax	<u>8,678.74</u>	ı		122.32000	Gen Tax	<u>8,583.94</u>	1	<u>-94.80</u>	
		SDX \$	96.72	i	•		SDX \$	96.72	i	0.00	
SDX Ta	x Dollars		<u>8,582.02</u>		SDX Tax Dollars					<u>-94.80</u>	
	Comment:			I					ı		
				Т	REASU	RER SECTION (S	Summary)				
Net Ch	ange in Assesse	d Value		:	<u>-775</u>	Type of Correc	tion Abate				
•	X influence)					Correction Co					
	able Mill Levy		<u>122</u>		2000	Tax Statement					
	ange in Levied Ta				<u>4.80</u>	Owner WALTO	<u>)0009</u> Z RONNIE K & E	RETTY A			
	ange in SDX Exe	•			0.00		DSTATES DR E				
	ange in Total Tax I Amount	Dollars			<u>4.80</u> 0.00	GARD	EN CITY, KS 67	<u> 1846-8125</u>			
Refuiic	Amount				<u>0.00</u>						
	Comment:										
By or	der of the Board	of County Comn	nissioners of		- inney C	<u>ounty</u>		, Kansa	as		
	K.S.A. 79-1475, 79									(Date)	
Appro	oved by Commis	sion:									

TAX ROLL CORRECTION - REAL ESTATE AAELT014

Printed by / Date Time mchairez 2/26/2024 10:57:23AM

Taxpayer JUHL00009

System Control #

2024000059 **Tax Year** 2023

JUHL JASON M & SHELIA D

User Control# 2024000059 **CAMA#** <u>275-15-0-00-06-027-09-0-01</u> Tract # 1 00374 07090 Type of Correction Abate

110 DIAMOND HILL DR

GARDEN CITY, KS 67846-8617

Approved by Commission:

Attest by County Clerk:

Tax Unit 90 GC 457

Quick Ref. R12521

FOLTZ RESURVEY---619, S15, T24, R32W, W2

LOT 9

Parcel 2751500006027090

					APPRAISE	R SECTION (Va	ilue) Feb 1	3 2024 11:20 <i>F</i>	AM Sono	dra Kendall Approved
Anı	oraised Prior to	o Correction			Annraise	ed After Correct	ion·			
CL	Land	Imp	Total	ı	CL	Land	Imp	Total	I	Net Change
R	32,700	100,190	132,890	i	CR	0	0	0	i	-132,890
R	0	0	0	i	RR	32,700	100,190	132,890	· -	132,890
otal	32,700	100,190	132,890	ı	Total	32,700	100,190	132,890	-	0
Asse	essed Prior to	Correction:			Assesse	d After Correction	 on:		_	
L	Land	Imp	Total	Ι	CL	Land	Imp	Total		Net Change
R _	8,175	25,048	33,223	ı	CR _	0	0	0	I	-33,223
R	0	0	0	İ	RR	3,761	11,522	15,283	İ	15,283
Total	8,175	25,048	33,223	l	Total	3,761	11,522	15,283	1	-17,940
DX			0		SDX			4,836	SDX	4,836
1	Comment: 2	- 023 PAYMENT U	NDER PROTE	ST			_			
	to Correction	Can Tay	4.062.94		Tax Afte	K SECTION (Tax r Correction			AM Mia	Chairez Order to Prii
_evy <u>122</u>		Gen Tax SDX \$	4.063.84 0.00 4.063.84	 	Tax Afte Levy <u>1</u>	r Correction	Gen Tax SDX \$	1.869.42 96.72 1.772.70	 	
evy <u>122</u> DX Tax [32000	SDX \$	0.00	 	Tax Afte Levy <u>1</u>	r Correction 22.32000	Gen Tax SDX \$	1.869.42 96.72	 	Net Change -2.194.42 96.72
evy <u>122</u> DX Tax [32000 Dollars	SDX \$	0.00	 	Tax Afte Levy <u>1</u> SDX Tax	r Correction 22.32000	Gen Tax SDX \$	1.869.42 96.72	 	Net Change -2.194.42 96.72
DX Tax I	32000 Dollars Comment:	SDX \$	0.00 4.063.84		Tax Afte Levy 1 SDX Tax REASURE	r Correction 22.32000 c Dollars	Gen Tax SDX \$	1.869.42 96.72	AM Mia	Net Change -2.194.42 96.72
DX Tax I et Chang	32000 Dollars Comment:	SDX \$	0.00 4.063.84	<u>-17</u>	Tax Afte Levy 1 SDX Tax REASURE	r Correction 22.32000 C Dollars	Gen Tax SDX \$ ummary) ion Abate e TP	1.869.42 96.72	AM Mia	Net Change -2.194.42 96.72
evy 122 DX Tax [let Chang no SDX in	2.32000 Comment: ge in Assessed	SDX \$ 	0.00 4.063.84	<u>-17</u> 2.32	Tax Afte Levy 1 SDX Tax REASURE	r Correction 22.32000 C Dollars ER SECTION (So Type of Correct Correction Cod	Gen Tax SDX \$ ummary) ion Abate e TP # 10924	1.869.42 96.72	AM Mia	Net Change -2.194.42 96.72
evy 122 DX Tax I let Chang no SDX in pplicable let Chang	2.32000 Comment: ge in Assessed influence) e Mill Levy	SDX \$ d Value	0.00 4.063.84	<u>-17</u> 2.32	Tax Afte Levy 1 SDX Tax REASURE	r Correction 22.32000 c Dollars ER SECTION (So Type of Correct Correction Cod Tax Statement # Owner JUHL00 JUHL J#	Gen Tax SDX \$ Jummary) Jion Abate F TP J10924 J10924 J10909 J1090 M & SHE	1.869.42 96.72 1.772.70	AM Mia	Net Change -2.194.42 96.72
evy 122 DX Tax I let Chang pplicable let Chang let Chang	2.32000 Comment: ge in Assessed onfluence) e Mill Levy ge in Levied Ta	SDX \$ d Value ax Dollars mption	0.00 4.063.84 122 -2	-17 2.32 2,19 9	Tax Afte Levy 1 SDX Tax REASURE .940	r Correction 22.32000 c Dollars ER SECTION (So Type of Correct Correction Cod Tax Statement # Owner JUHL00 JUHL JA 110 DIA	Gen Tax SDX \$ Jummary) Jon Abate F TP F 10924 JOSON M & SHE	1.869.42 96.72 1.772.70	AM Mia	Net Change -2.194.42 96.72
DX Tax I et Chang no SDX in pplicable et Chang et Chang et Chang	2.32000 Comment: ge in Assessed offluence) e Mill Levy ge in Levied Ta ge in SDX Exer	SDX \$ d Value ax Dollars mption	0.00 4.063.84 122 -2	-17 2.32 2.19 9	Tax Afte Levy 1 SDX Tax REASURE .940 .2000 4.42 6.72	r Correction 22.32000 c Dollars ER SECTION (So Type of Correct Correction Cod Tax Statement # Owner JUHL00 JUHL JA 110 DIA	Gen Tax SDX \$ Jummary) Jion Abate F TP J10924 J10924 J10909 J1090 M & SHE	1.869.42 96.72 1.772.70	AM Mia	Net Change -2.194.42 96.72
let Chang no SDX in applicable let Chang let Chang let Chang	2.32000 Comment: ge in Assessed offluence) e Mill Levy ge in Levied Ta ge in SDX Exer	SDX \$ d Value ax Dollars mption	0.00 4.063.84 122 -2	-17 2.32 2.19 9	Tax Afte Levy 1 SDX Tax REASURE .940 2000 4.42 6.72 1.14	r Correction 22.32000 c Dollars ER SECTION (So Type of Correct Correction Cod Tax Statement # Owner JUHL00 JUHL JA 110 DIA	Gen Tax SDX \$ Jummary) Jon Abate F TP F 10924 JOSON M & SHE	1.869.42 96.72 1.772.70	AM Mia	Net Change -2.194.42 96.72
evy 122 DX Tax I et Chang pplicable et Chang et Chang et Chang et Chang et Chang	2.32000 Comment: ge in Assessed influence) e Mill Levy ge in Levied Tage in SDX Exeruse in Total Taxes mount	SDX \$ d Value ax Dollars mption	0.00 4.063.84 122 -2	-17 2.32 2.19 9	Tax Afte Levy 1 SDX Tax REASURE .940 2000 4.42 6.72 1.14	r Correction 22.32000 c Dollars ER SECTION (So Type of Correct Correction Cod Tax Statement # Owner JUHL00 JUHL JA 110 DIA	Gen Tax SDX \$ Jummary) Jon Abate F TP F 10924 JOSON M & SHE	1.869.42 96.72 1.772.70	AM Mia	Net Change -2.194.42 96.72

TAX ROLL CORRECTION - REAL ESTATE AAELT014

Printed by / Date Time mchairez 2/26/2024 10:57:23AM

Taxpayer KLEY00026

KLEYSTEUBER LEO DEAN REV TRUST

System Control # 2024000060 User Control# 2024000060 **CAMA#** <u>275-15-0-00-06-027-11-0-00</u> Tax Year 2023 Tract #

Type of Correction Abate

Quick Ref. R12523

FOLTZ RESURVEY---619, S15, T24, R32W, Lot

5, ACRES 1

238 SIDEHILL DR RIDGEDALE, MO 65739-7507

Tax Unit 90 GC 457

Parcel <u>2751500006027110</u>

USD <u>USD 457</u>

					Property Lo	cation 810	0 Mid-State DR -	Garden City, KS 67846
				APPRAI	SER SECTION (Valu	ıe) <u>Feb</u>	13 2024 11:32AM	Sondra Kendall Approved
	Appraised Prior	to Correction:		Appra	ised After Correctio			
CL	Land	Imp	Total	CL	Land	Imp	Total	Net Change
CR	45,000	96,950	141,950	CR	37,170	96,950	134,120	-7,830
Total	45,000	96,950	141,950	Total	37,170	96,950	134,120	-7,830
Α	ssessed Prior to	Correction:		Assessed After Correction:				
CL	Land	Imp	Total	CL	Land	Imp	Total	Net Change
CR	11,250	24,238	35,488	CR	9,293	24,238	33,531	-1,957
Total	11,250	24,238	35,488	Total	9,293	24,238	33,531	-1,957
SDX			0	SDX			0	SDX 0
	Comment:	2023 PAYMENT I	JNDER PROTES	<u>T</u>		•		
				CLI	ERK SECTION (Tax)	<u>Feb</u>	26 2024 10:57AN	M Mia Chairez Order to Print
Tax Prior to Correction			Tax After Correction					Net Change
Levy	122.32000	Gen Tax	4,340.90	Levy	<u>122.32000</u> G o	en Tax	<u>4,101.52</u>	<u>-239.38</u>
		SDX \$	<u>0.00</u>			SDX \$	0.00	0.00
SDX T	ax Dollars		<u>4,340.90</u>	SDX 1	Tax Dollars		<u>4,101.52</u>	<u>-239.38</u>
Comment:								
				TREASU	RER SECTION (Sun	nmary)		
Net Change in Assessed Value (no SDX influence) Applicable Mill Levy			·	<u>-1,957</u> 32000	Type of Correctio Correction Code Tax Statement #	n <u>Abate</u> <u>TP</u> 13911		
Net Change in Levied Tax Dollars				-239.38 Owner KLEY00026				
Net Change in SDX Exemption			0.00 KLEYSTEUBER LEO DEAN REV TRUST					
			239.38	238 SIDEHILL DR				
Refund Amount				9.00 RIDGEDALE, MO 65739-7507				
	Comment:							

By order of the Board of County Commissioners of Finney County (Per K.S.A. 79-1475, 79-1701, 79-1701a, and 79-1702)

, Kansas.	
	(Date)

Approved by Commission:

Attest by County Clerk:

TAX ROLL CORRECTION - REAL ESTATE AAELT014

Printed by / Date Time mchairez 2/26/2024 10:57:23AM

Taxpayer HITZ00001

HITZ ROBERT A REV TRUST / HITZ MELINDA A REV TRUST 1801 OXFORD CT E GARDEN CITY, KS 67846-8487

 System Control #
 2024000061

 User Control #
 2024000061

 CAMA #
 275-15-0-00-08-012-00-0-01

Tax Year 2023 Tract #

Type of Correction Abate Quick Ref. R12558

Airlinks Industrial Park, S15, T24, R32W, Lot 03,

ACRES 2.16

Tax Unit <u>90</u> <u>GC 457</u>

Parcel <u>2751500008012000</u>

USD <u>USD 457</u>

					Property I	ocation 50	0 Industrial DR	- Garde	en City, KS 67846	
				APPR	AISER SECTION (Va	alue) <u>Feb</u>	13 2024 11:58	AM Sono	dra Kendall Approved	
	Appraised Prio	r to Correction:		Аррі	raised After Correct	ion:				
CL	Land	Imp	Total	CL	Land	Imp	Total		Net Change	
CR	79,800	155,160	234,960	CR	68,250	155,160	223,410	Ι_	-11,550	
Total	79,800	155,160	234,960	Tota	68,250	155,160	223,410	Ι _	-11,550	
Α	ssessed Prior t	to Correction:		Asse	ssed After Correction	on:				
CL	Land	Imp	Total	CL	Land	Imp	Total		Net Change	
CR	19,950	38,790	58,740	CR	17,063	38,790	55,853	1	-2,887	
Total	19,950	38,790	58,740	Total	17,063	38,790	55,853	Ī	-2,887	
SDX			0	SDX			0	SDX	0	
	Comment:	2023 PAYMENT U	JNDER PROTES	<u>ST</u>		•				
				CI	LERK SECTION (Tax	k) <u>Feb</u>	26 2024 10:57	'AM Mia	Chairez Order to Prin	<u>ıt</u>
Tax Pr	ior to Correctio	n		Tax	After Correction				Net Change	
Levy	122.32000	Gen Tax	<u>7,185.08</u>	Levy	122.32000	Gen Tax	<u>6,831.94</u>	1	<u>-353.14</u>	
		SDX \$	0.00			SDX \$	0.00		0.00	
SDX T	ax Dollars		7,185.08	l SDX	Tax Dollars	<u>-</u>	<u>6,831.94</u>	 	<u>-353.14</u>	
	Comment:			•				•		
				TREAS	URER SECTION (S	ummary)				
(no SD	nange in Assess X influence) able Mill Levy	sed Value	122	<u>-2,887</u>	Type of Correct Correction Cod Tax Statement	e <u>ТР</u>				
	ange in Levied	Tax Dollars		353.14	Owner HITZ000					
	ange in SDX E		_	0.00		DBERT A REV	TRUST /			
	ange in Total T	-	<u>-</u>	353.14		KFORD CT E	2046 0407			
Refun	d Amount			0.00	<u>GARDE</u>	N CITY, KS 67	<u>848-8487</u>			
	Comment:									

By order of the Board of County Commissioners of	Finney County	, Kansas.	
(Per K.S.A. 79-1475, 79-1701, 79-1701a, and 79-1702)			(Date)
Approved by Commission:			
Attest by County Clerk:			

TAX ROLL CORRECTION - REAL ESTATE AAELT014

Printed by / Date Time mchairez 2/26/2024 10:57:23AM

Taxpayer POWE00140

2209 GRANDVIEW DR E

POWELL LARRY & MYRNA TRUST

System Control # 2024000062 **User Control#**

2024000062

0 00263 Tract # Type of Correction Abate

Quick Ref. R12856

Tax Year 2023

CAMA# <u>275-16-0-20-04-005-00-0-01</u>

GARDEN CITY, KS 67846-9668

Tax Unit 1 **GARDEN CITY**

BOWMAN ACRES --- 025, S16, T24, R32W, ACRES 1.3, N 109' LOT 3, & LOT 4 EX N 72' Parcel 2751602004005000 USD <u>USD 457</u> Check Payable to: POWELL LARRY & MYRNA TRUST Property Location 816 N Campus DR - Garden City, KS 67846 **APPRAISER SECTION (Value)** Feb 13 2024 12:24PM Sondra Kendall Approved **Appraised Prior to Correction: Appraised After Correction:** CL Land Total CL Land Total **Net Change** Imp Imp 1,015,130 CU 79.860 1,113,500 1,193,360 CU 79.860 1,094,990 -98,370 79,860 79,860 Total 1,113,500 1,193,360 Total 1,015,130 1,094,990 -98,370 **Assessed Prior to Correction: Assessed After Correction:** CL **Net Change** Land Total CL Land **Total** Imp Imp CU 19,965 CU 19,965 253,783 -24,592 278,375 298,340 273,748 Total 19,965 278,375 298,340 **Total** 19,965 253,783 273,748 -24,592 SDX 0 SDX 0 SDX 0 Comment: **2023 PAYMENT UNDER PROTEST CLERK SECTION (Tax)** Feb 26 2024 10:57AM Mia Chairez Order to Print **Tax Prior to Correction Net Change Tax After Correction** 47,744.26 Levy 160.03300 **Gen Tax** Levy <u>160.03300</u> **Gen Tax** 43,808.72 -3,935.54SDX \$ 0.00 SDX \$ 0.00 0.00 -3,935.54 SDX Tax Dollars 47,744.26 43,808.72 SDX Tax Dollars Comment: **TREASURER SECTION (Summary)** Net Change in Assessed Value Type of Correction Abate -24,592 (no SDX influence) **Correction Code** TP Tax Statement # 9643 Applicable Mill Levy 160.03300 Net Change in Levied Tax Dollars Owner POWE00140 -3,935.54 **POWELL LARRY & MYRNA TRUST Net Change in SDX Exemption** 0.00 2209 GRANDVIEW DR E **Net Change in Total Tax Dollars** -3,935.54 **GARDEN CITY, KS 67846-9668** 3,935.54 Refund Amount Comment:

by order of the board of County Commissioners of	Filliey County	, Nalisas	
(Per K.S.A. 79-1475, 79-1701, 79-1701a, and 79-1702)			(Date)
Approved by Commission:			
Attest by County Clerk:			

1810 AMIR CIR

TAX ROLL CORRECTION - REAL ESTATE AAELT014

Printed by / Date Time mchairez 2/26/2024 10:57:23AM

Taxpayer PORT00043

PORTER ROSS G & MARILYN

System Control # User Control#

2024000063 2024000063

Tract # 0 07890 04020 Type of Correction Abate

CAMA# <u>275-16-0-40-01-008-00-0-01</u>

Quick Ref. R13072

Tax Year 2023

Tax Unit 1 **GARDEN CITY GARDEN CITY, KS 67846-6922**

Prairie Plaza Subdivision, S16, T24, R32W,

Parcel <u>2751604001008000</u>

BLOCK 04, Lot 02 - 03, ACRES 1.2

<u>USD 457</u> USD

					APPRAISE	ER SECTION (Va	ilue) <u>Feb</u>	13 2024 12:28	PM Sono	dra Kendall Appı
Apprai	ised Prior to	o Correction:			Appraise	ed After Correct	ion:			
CL	Land	Imp	Total		CL	Land	Imp	Total		Net Change
CU	45,010	231,620	276,630		CU	45,010	225,500	270,510	Ι_	-6,120
Total	45,010	231,620	276,630		Total	45,010	225,500	270,510	Ι _	-6,120
Assesse	ed Prior to	Correction:			Assesse	d After Correction	on:			
CL	Land	Imp	Total	1	CL	Land	lmp	Total		Net Change
:U	11,253	57,905	69,158	ı	CU	11,253	56,375	67,628	I	-1,530
otal	11,253	57,905	69,158	1	Total	11,253	56,375	67,628	1	-1,530
			0	ı	SDX			0	SDX	0
Cor	mment: 2	2023 PAYMENT	 UNDER PROTE	ST			•			
Cor	mment: <u>2</u>	2023 PAYMENT	UNDER PROTE	ST		K SECTION (Tax	x) <u>Feb</u>	26 2024 10:57	'AM Mia	Chairez Order t
x Prior to 0	Correction			ST	CLER	K SECTION (Tax	k) <u>Feb</u>	26 2024 10:57	'AM Mia	Chairez Order t
x Prior to C	Correction	Gen Tax	UNDER PROTE	<u>ST</u>	CLER	r Correction	() <u>Feb</u> Gen Tax	26 2024 10:57 10.822.72	'AM Mia	
k Prior to C	Correction				CLER	r Correction			'AM Mia	Net Change
x Prior to 0 vy 160.03	Correction	Gen Tax SDX \$	11,067.56		CLER Tax Afte Levy <u>1</u>	r Correction	Gen Tax SDX \$	10,822.72	'AM Mia	Net Change -244.84
x Prior to Covy 160.03	Correction	Gen Tax SDX \$	11,067.56 0.00		CLER Tax Afte Levy <u>1</u>	r Correction 60.03300	Gen Tax SDX \$	10,822.72 0.00	AM Mia	Net Change -244.84 0.00
ax Prior to Cevy 160.03	Correction 3300	Gen Tax SDX \$	11,067.56 0.00		CLER Tax Afte Levy 1 SDX Tax	r Correction 60.03300	Gen Tax SDX \$	10,822.72 0.00	AM Mia	Net Change -244.84 0.00
ax Prior to C evy 160.03: DX Tax Doll Cor	Correction 3300	Gen Tax SDX \$ 	11,067.56 0.00		CLER Tax Afte Levy 1 SDX Tax	r Correction 60.03300	Gen Tax SDX \$	10,822.72 0.00	AM Mia	Net Change -244.84 0.00
DX Tax Doll Cor et Change i o SDX influ	Correction 3300 Ilars mment: in Assesseduence)	Gen Tax SDX \$ 	11,067.56 0.00 11,067.56	 -1	CLER Tax Afte Levy 1 SDX Tax TREASURE	r Correction 60.03300 Dollars ER SECTION (So Type of Correct Correction Cod	Gen Tax SDX \$ ummary) ion Abate e TP	10,822.72 0.00	'AM Mia	Net Change -244.84 0.00
x Prior to Covy 160.033 DX Tax Doll Cor et Change it o SDX influ	Correction 3300 Ilars mment: in Assesseduence) fill Levy	Gen Tax SDX \$ 	11,067.56 0.00 11,067.56	 -1	CLER Tax Afte Levy 1 SDX Tax FREASURE 1,530 3300	r Correction 60.03300 c Dollars ER SECTION (So Type of Correct Correction Cod Tax Statement #	Gen Tax SDX \$ ummary) fon Abate F TP F 870	10,822.72 0.00	AM Mia	Net Change -244.84 0.00
x Prior to Covy 160.03: OX Tax Doll Cor et Change i o SDX influ	Correction 3300 Ilars mment: in Assessed uence) fill Levy in Levied Ta	Gen Tax SDX \$	11,067.56 0.00 11,067.56	 -1	CLER Tax Afte Levy 1 SDX Tax TREASURE 1.530 3300 44.84	r Correction 60.03300 c Dollars ER SECTION (So Type of Correct Correction Cod Tax Statement # Owner PORTO(Gen Tax SDX \$ ummary) ion Abate e TP = 870	10,822.72 0.00 10,822.72	'AM Mia	Net Change -244.84 0.00
ax Prior to Cevy 160.033 DX Tax Doll Cor et Change i to SDX influ pplicable Met Change i et Change i	Correction 3300 Ilars mment: in Assesseduence) fill Levy	Gen Tax SDX \$ I Value ax Dollars	11,067.56 0.00 11,067.56	-1 0.02	CLER Tax Afte Levy 1 SDX Tax FREASURE 1,530 3300	r Correction 60.03300 c Dollars ER SECTION (So Type of Correct Correction Cod Tax Statement # Owner PORTO(Gen Tax SDX \$ ummary) fon Abate F TP F 870 0043 R ROSS G & N	10,822.72 0.00 10,822.72	AM Mia	Net Change -244.84 0.00

By order of the Board of County Commissioners of	Finney County	, Kansas.		
(Per K.S.A. 79-1475, 79-1701, 79-1701a, and 79-1702)			(Date)	
Approved by Commission:				
Attest by County Clerk:				

TAX ROLL CORRECTION - REAL ESTATE AAELT014

Printed by / Date Time mchairez 2/26/2024 10:57:23AM

Taxpayer CJME00001

CJM ENTERPRISES LLC

1810 AMIR CIR **GARDEN CITY, KS 67846-6922** System Control # 2024000064

GARDEN CITY

User Control# 2024000064 **CAMA#** <u>275-16-0-40-01-009-00-0-01</u>

Tract # 0 07890 04040 Type of Correction Abate

Quick Ref. R13073

Tax Year 2023

PRAIRIE PLAZA SUB---344, S16, T24, R32W, BLOCK 04, Lot 04 - 05, ACRES 1.2

Parcel <u>2751604001009000</u>

<u>USD 457</u> USD

Tax Unit 1

						Property L	ocation 28	85 Prairie AVE	- Garde	en City, KS 6784
				-	APPRAI	SER SECTION (Va	alue) <u>Feb</u>	13 2024 12:36	PM Son	dra Kendall Appı
Ар	praised Prior	to Correction:			Appra	ised After Correct	tion:			
CL	Land	Imp	Total		CL	Land	lmp	Total		Net Change
CU _	44,490	277,550	322,040		CU	44,490	220,790	265,280	_	-56,760
Total	44,490	277,550	322,040	1	Total	44,490	220,790	265,280	Ι _	-56,760
Asse	essed Prior to	Correction:			Assess	sed After Correction	on:			
CL	Land	Imp	Total	1	CL	Land	lmp	Total		Net Change
CU _	11,123	69,388	80,511	ı	CU	11,123	55,198	66,321	1	-14,190
Total	11,123	69,388	80,511	Ì	Total	11,123	55,198	66,321	İ	-14,190
SDX			0	ı	SDX			0	SDX	0
	Comment:	2023 PAYMENT	UNDER PROTE	ST						
					CLE	ERK SECTION (Tax	x) <u>Fel</u>	<u> 26 2024 10:57</u>	'AM Mia	Chairez Order t
	to Correction		12 884 42			fter Correction		40.040.50		Net Change
		Gen Tax	12,884.42				Gen Tax	10,613.56		<u>-2,270.86</u>
evy <u>160</u>	0.03300	Gen Tax SDX \$	0.00		Levy	160.03300	SDX \$	0.00	 	<u>-2,270.86</u> 0.00
evy <u>160</u>		Gen Tax SDX \$			Levy		SDX \$			<u>-2,270.86</u>
evy 160	0.03300	Gen Tax SDX \$	0.00	 	Levy	160.03300	SDX \$	0.00	 	<u>-2,270.86</u> 0.00
Levy 160	0.03300 Dollars	Gen Tax SDX \$	0.00	 	Levy SDX T	160.03300	SDX \$	0.00	 	<u>-2,270.86</u> 0.00
Levy 160 SDX Tax I	Dollars Comment: ge in Assesse	Gen Tax SDX \$	0.00 12.884.42		Levy SDX T	Tax DollarsRER SECTION (So	SDX \$. ummary) ion Abate	0.00	 	<u>-2,270.86</u> 0.00
SDX Tax I	Dollars Comment: ge in Assesse influence)	Gen Tax SDX \$	0.00 12.884.42	<u>-14,</u>	SDX TREASU	Type of Correct	SDX \$. ummary) ion Abate e TP	0.00		<u>-2,270.86</u> 0.00
evy 160 BDX Tax I Ret Chan no SDX i Applicabl	Dollars Comment: ge in Assesse influence) le Mill Levy	Gen Tax SDX \$	0.00 12.884.42	<u>-14,</u> 0.03	SDX T REASU 190 3300	Tax Dollars	SDX \$. ummary) ion Abate e TP # 872	0.00		<u>-2,270.86</u> <u>0.00</u>
SDX Tax I Net Chan no SDX i Applicabl	Dollars	Gen Tax SDX \$	0.00 12.884.42	<u>-14,</u> 0.03	SDX TREASU	Tax Dollars	SDX \$. ummary) ion Abate e TP # 872	0.00 10,613.56		<u>-2,270.86</u> <u>0.00</u>
Net Channo SDX in Applicable Net Channol SDX in Applicable Net Channol SDX in Net Channol	Dollarsge in Assesse influence) le Mill Levy ge in Levied T	Gen Tax SDX \$	0.00 12.884.42	<u>-14,</u> 0.03	SDX T REASU 190 3300	Tax Dollars	SDX \$. ummary) ion Abate e TP # 872 0001 ITERPRISES	0.00 10,613.56		<u>-2,270.86</u> <u>0.00</u>
Net Chan (no SDX i Applicabl Net Chan	Dollars	Gen Tax SDX \$	0.00 12,884.42 160 -2	<u>-14,</u> 0.03 2,270	SDX T REASU 190 3300 0.86	Tax Dollars	SDX \$. ummary) ion Abate e TP # 872 0001 ITERPRISES	0.00 10,613.56		<u>-2,270.86</u> <u>0.00</u>

By order of the Board of County Commissioners of	Finney County	, Kansas.	
(Per K.S.A. 79-1475, 79-1701, 79-1701a, and 79-1702)			(Date)
Approved by Commission:			
Attest by County Clerk:			

TAX ROLL CORRECTION - REAL ESTATE AAELT014

Printed by / Date Time

mchairez 2/26/2024 10:57:23AM

Taxpayer THEV00002

System Control # 2024000065 User Control#

2024000065 Tract #

Tax Year 2023

THE VALLEY STATE BANK

CAMA# 283-07-0-00-004-00-0-01

Type of Correction Abate Quick Ref. R14043

PO BOX 1768

GARDEN CITY, KS 67846-1768

Tax Unit <u>110</u> <u>P 457</u>

Parcel <u>283070000004000</u>

USD **USD 457** S07, T24, R31W, ACRES 4.75, TR BEG 965.6' N SE COR SE4 TH N 437.6' TH W 497.7' TH S 437.6' TH E 497.7' TO POB Less RD R/W

			<u>USD</u> <u>US</u>	U 4	<u>101</u>						
Check	k Payable to: <u>F</u>	ROESE-REMPEL	CORNELIO &			Property	Location 14	55 N SIXTEEN	MILE F	RD - Garden City, KS	67846
					APPRA	ISER SECTION (V	/alue) <u>Feb</u>	13 2024 12:49	PM Sor	ndra Kendall Approved	
	Appraised Prio	r to Correction:			Appra	nised After Correc	tion:				
CL	Land	Imp	Total		CL	Land	Imp	Total	1	Net Change	
OR	28,750	329,370	358,120		OR	28,750	290,660	319,410	Ι.	-38,710	
Total	28,750	329,370	358,120		Total	28,750	290,660	319,410	Ι.	-38,710	
	Assessed Prior t	o Correction:			Asses	sed After Correct	ion:				
CL	Land	Imp	Total	Ι	CL	Land	lmp	Total	1	Net Change	
OR	8,625	98,811	107,436	I	OR	8,625	87,198	95,823	1	-11,613	
Total	8,625	98,811	107,436	Ì	Total	8,625	87,198	95,823	1	-11,613	
SDX			0	1	SDX			0	SDX	0	
	Comment:	2023 PAYMENT	UNDER PROTE	ST				_			
					CLI	ERK SECTION (Ta	ax) <u>Feb</u>	26 2024 10:57	7AM Mia	a Chairez Order to Prir	<u>nt</u>
Tax P	rior to Correctio	n			Tax A	fter Correction				Net Change	
Levy	<u>122.30600</u>	Gen Tax	<u>13,140.08</u>	1	Levy	122.30600	Gen Tax	<u>11,719.74</u>		<u>-1,420.34</u>	
		SDX \$	0.00				SDX \$	0.00		0.00	
SDX 1	Tax Dollars		<u>13,140.08</u>		SDX	Tax Dollars		<u>11,719.74</u>		<u>-1,420.34</u>	
	Comment:								•		
				٦	reasu	RER SECTION (S	Summary)				
Net C	hange in Assess	sed Value		<u>-11</u>	,613	Type of Correct	tion <u>Abate</u>				
•	DX influence)					Correction Co	-				
• •	cable Mill Levy				<u>0600</u>	Tax Statement					
Net C	hange in Levied	Tax Dollars	<u>-1</u>	,42	20.34	Owner FROE		ODNELIO 0			
Net C	hange in SDX E	xemption			0.00	-	SE-REMPEL CO 16 MILE RD	JKNELIU &			
Net C	hange in Total T	ax Dollars	<u>-1</u>	,42	20.34		<u> 10 MILL IND</u> EN CITY, KS 67	<u> 7846-9043</u>			
Refun	nd Amount		1	,42	<u>20.34</u>						

By order of the Board of County Commissioners of	Finney County	, Kansas.	
$(\text{Per K.S.A.}\ 79\text{-}1475,\ 79\text{-}1701,\ 79\text{-}1701a,\ and\ 79\text{-}1702)$			(Date)
Approved by Commission:			
Attest by County Clerk:			

TAX ROLL CORRECTION - REAL ESTATE AAELT014

Printed by / Date Time mchairez 2/26/2024 10:57:23AM

Taxpayer GARC00717

GARCIA-ORONA, ARNULFO & RODRIGUEZ NORMA

12101 E Wiebe RD

Garden City, KS 67846-9296

 System Control #
 2024000066

 User Control #
 2024000066

 CAMA #
 121-12-0-00-00-003-02-0-01

Tax Year 2023 Tract #

Type of Correction Abate

Quick Ref. R315893

Siebert Addition Number One, S12, T22, R31W,

Lot 01, ACRES 10.01

Tax Unit <u>35</u> <u>PV 457 PWD</u>

Parcel <u>1211200000003020</u>

USD <u>USD 457</u>

					APPRAI	SER SECTION (Va				ARDEN CITY, KS Ira Kendall Appr
	nnucional Duion	to Composion.				·	· —	11 2021 1.201	W Cond	на попаан прр
CL	ppraised Prior Land	to Correction: Imp	Total	ı	Appra CL	ised After Correct Land	ion: Imp	Total	ı	Net Change
RR	33,030	404,960	437,990		RR	33,030	361,990	395,020	1	-42,970
- Total	33,030	404,960	437,990	İ	Total	33,030	361,990	395,020	· -	-42,970
As	sessed Prior to	Correction:		•	Assess	ed After Correction	on:		· -	
CL	Land	lmp	Total	ı	CL	Land	lmp	Total	I	Net Change
RR	3,798	46,570	50,368	i I	RR	3,798	41,629	45,427	i I	-4,941
Total	3,798	46,570	50,368		Total	3,798	41,629	45,427		-4,941
SDX			4,836		SDX			4,836	SDX	0
	Comment:	2023 PAYMENT U	JNDER PROTES	<u>ST</u>						
					CLE	ERK SECTION (Tax	() <u>Fet</u>	26 2024 10:57	'AM Mia	Chairez Order
Tax Pric	r to Correction	1			Tay Af	fter Correction				Net Change
.evy <u>1</u>	<u>24.68800</u>	Gen Tax	6,280.30	ı			Gen Tax	5,664.20	ı	<u>-616.10</u>
		SDX \$	<u>96.72</u>	į			SDX \$	96.72	į	0.00
SDX Tax	Dollars		<u>6,183.58</u>	 	SDX T	ax Dollars		<u>5,567.48</u>	 	<u>-616.10</u>
	Comment:			'					1	
				TI	REASU	RER SECTION (S	ımmary)			
	nge in Assess	ed Value		<u>-4</u>	<u>,941</u>	Type of Correct				
	influence)					Correction Cod				
• •	ole Mill Levy				<u>800</u>	Tax Statement #				
Net Cha	nge in Levied	Tax Dollars	=	-616	<u> 5.10</u>	Owner GARCO		NII II EO 0		
Net Cha	nge in SDX Ex	emption		<u>(</u>	<u>0.00</u>		<u>-ORONA, AR</u> : Wiebe RD	NULFU &		
let Cha	nge in Total Ta	x Dollars	=	-616	<u> 6.10</u>		City, KS 6784	6-9296		
Refund	Amount			<u>(</u>	0.00	<u></u>	<u>, </u>			
	Comment:									

By order of the Board of County Commissioners of	Finney County	, Kansas.	
(Per K.S.A. 79-1475, 79-1701, 79-1701a, and 79-1702)			(Date)
Approved by Commission:			
Attest by County Clerk:			

TAX ROLL CORRECTION - REAL ESTATE AAELT014

Printed by / Date Time mchairez 2/26/2024 10:57:23AM

Taxpayer JAME00124

JAMER JOSEPH W & JAMIE R

11770 S PIERCEVILLE RD PIERCEVILLE, KS 67868-9739

Attest by County Clerk:

 System Control #
 2024000067

 User Control #
 2024000067

 CAMA #
 366-14-0-00-00-002-01-0-00

Tax Year 2023 Tract #

Type of Correction Abate

Quick Ref. R15009

Quick Ref. <u>R15009</u> <u>S14, T26, R31W, ACRES 39.2, SW4 SW4 Less</u>

RD R/W

Tax Unit <u>110</u> <u>P 457</u>

Parcel <u>3661400000002010</u>

USD <u>USD 457</u>

Property Location 11770 S Pierceville RD - Garden City, KS 67846

				APPRAISI	ER SECTION (Va	alue) <u>Feb</u>	14 2024 4:31F	M Sond	lra Kendall Appr
Ap	praised Prior to	o Correction:		Apprais	ed After Correct	ion:			
CL	Land	Imp	Total	CL	Land	lmp	Total		Net Change
\R	360	0	360	AR	360	0	360	I _	0
CR _	9,780	360,980	370,760	CR	9,780	216,230	226,010	Ι _	-144,750
R _	14,430	788,490	802,920	FR	14,430	569,360	583,790	I _	-219,130
otal	24,570	1,149,470	1,174,040	Total	24,570	785,590	810,160	Ι _	-363,880
Asse	essed Prior to	Correction:		Assesse	d After Correction	on:			
CL	Land	Imp	Total	CL	Land	Imp	Total		Net Change
NR _	108	0	108	AR _	108	0	108	1	0
CR _	2,445	90,245	92,690	CR _	2,445	54,058	56,503	1	-36,187
-R	1,659	90,676	92,335	FR	1,659	65,476	67,135	I	-25,200
otal	4,212	180,921	185,133	Total _	4,212	119,534	123,746		-61,387
SDX			4,836	SDX			4,836	SDX	0
	Comment: 2	- 2023 PAYMENT U	JNDER PROTES	<u>sT</u>		_			
	to Correction			Tax Afte	r Correction				Net Change
_evy <u>122</u>		Gen Tax SDX \$	22,642.88 96.72			Gen Tax SDX \$	15,134.90 96.72	 	-7,507.98
•		SDX \$		Levy <u>1</u>		SDX \$		 	<u>-7,507.98</u>
DX Tax I	2.30600	SDX \$	96.72	Levy 1	22.30600 c Dollars	SDX \$	96.72	 	<u>-7,507.98</u> <u>0.00</u>
SDX Tax I	2.30600 Dollars Comment:	SDX \$	96.72 22,546.16	Levy 1 SDX Tax	22.30600 COOIIars	SDX \$	96.72	 	<u>-7,507.98</u> <u>0.00</u>
Net Chan	2.30600 Dollars	SDX \$	96.72 22,546.16 -6	SDX Tax TREASURI	22.30600 c Dollars	SDX \$	96.72	 	<u>-7,507.98</u> <u>0.00</u>
SDX Tax I Net Chan (no SDX i Applicabl	2.30600 Dollars Comment: ge in Assessed	SDX \$ 	96.72 22,546.16 -£	SDX Tax TREASURI 51,387 30600	22.30600 C Dollars ER SECTION (So Type of Correct Correction Cod	SDX \$ ummary) ion Abate e TP # 13987	96.72	 	<u>-7,507.98</u> <u>0.00</u>
Net Chan no SDX i Applicabl	2.30600 Dollars Comment: ge in Assessed influence) le Mill Levy	SDX \$ d Value	96.72 22,546.16 -£	SDX Tax TREASURI 51,387 30600	C Dollars	SDX \$ cummary) ion Abate e TP # 13987 0124 JOSEPH W &	96.72 15.038.18 JAMIE R		<u>-7,507.98</u> <u>0.00</u>
Net Chan no SDX i Applicabl Net Chan	2.30600 Dollars Comment: ge in Assessed influence) le Mill Levy ge in Levied Ta	SDX \$ d Value ax Dollars mption	96.72 22.546.16 -6	SDX Tax TREASURI 61,387 30600 507.98	ER SECTION (So Type of Correct Correction Cod Tax Statement # Owner JAMEO JAMER 11770 S	SDX \$	96.72 15,038.18 JAMIE R E RD		<u>-7,507.98</u> <u>0.00</u>
Net Change of the Change of th	2.30600 Dollars	SDX \$ d Value ax Dollars mption	96.72 22.546.16 -6	SDX Tax TREASURI 51,387 30600 507.98 0.00	ER SECTION (So Type of Correct Correction Cod Tax Statement # Owner JAMEO JAMER 11770 S	SDX \$ cummary) ion Abate e TP # 13987 0124 JOSEPH W &	96.72 15,038.18 JAMIE R E RD		<u>-7,507.98</u> <u>0.00</u>
Net Chang (no SDX i Applicabl Net Chang Net Chang Net Chang Refund A	2.30600 Dollars	SDX \$ d Value ax Dollars mption	96.72 22.546.16 -6	SDX Tax TREASURI 61,387 30600 607.98 0.00 607.98	ER SECTION (So Type of Correct Correction Cod Tax Statement # Owner JAMEO JAMER 11770 S	SDX \$	96.72 15,038.18 JAMIE R E RD		<u>-7,507.98</u> <u>0.00</u>
Net Chang (no SDX i Applicabl Net Chang Net Chang Net Chang Refund A	2.30600 Dollars Comment: ge in Assessed influence) le Mill Levy ge in Levied Tage in SDX Exel ge in Total Tax mount Comment:	SDX \$ d Value ax Dollars mption Dollars	96.72 22,546.16 - <u>-</u> 6 122. -7.5	SDX Tax TREASURI 61,387 30600 607.98 0.00 607.98 0.00	ER SECTION (So Type of Correct Correction Cod Tax Statement # Owner JAMEN 11770 S PIERCE	SDX \$	96.72 15.038.18 JAMIE R E RD 168-9739	 	<u>-7,507.98</u> <u>0.00</u>
Net Chang (no SDX i Applicabl Net Chang Net Chang Refund A	2.30600 Dollars Comment: ge in Assessed influence) le Mill Levy ge in Levied Tage in SDX Exer ge in Total Tax mount Comment:	SDX \$ d Value ax Dollars mption	96.72 22.546.16 1227.5	SDX Tax TREASURI 61,387 30600 607.98 0.00 607.98	ER SECTION (So Type of Correct Correction Cod Tax Statement # Owner JAMEN 11770 S PIERCE	SDX \$	96.72 15,038.18 JAMIE R E RD	 	<u>-7,507.98</u> <u>0.00</u>

TAX ROLL CORRECTION - REAL ESTATE AAELT014

Printed by / Date Time mchairez 2/26/2024 10:57:23AM

Taxpayer THEV00002

THE VALLEY STATE BANK

PO BOX 1768 **GARDEN CITY, KS 67846-1768** System Control # 2024000068 User Control# 2024000068 **CAMA#** 291-11-0-00-01-040-00-0-01

Tax Year 2023 Tract # 4 04183 35000 Type of Correction Abate

Quick Ref. R14166

Rolling Hills Estates, S11, T25, R31W, BLOCK

03, Lot 06, ACRES 4.1

Tax Unit <u>110</u> <u>P 457</u>

Parcel <u>2911100001040000</u> USD <u>USD 457</u>

										en City, KS 6784
					APPRAI	SER SECTION (Va	alu e) <u>Feb</u>	14 2024 4:37F	PM Sono	dra Kendall Appro
-	praised Prior					ised After Correct				
CL	Land	Imp	Total		CL	Land	Imp	Total		Net Change
RR _	5,330	657,980	663,310		RR	5,330	544,910	550,240	_	-113,070
Total _	5,330	657,980	663,310		Total	5,330	544,910	550,240	1 _	-113,070
Ass	essed Prior to	Correction:			Assess	sed After Correction	on:			
CL	Land	Imp	Total	Ι	CL	Land	lmp	Total	1	Net Change
RR	613	75,668	76,281	ı	RR	613	62,665	63,278	1	-13,003
Total	613	75,668	76,281	İ	Total	613	62,665	63,278	İ	-13,003
SDX			4,836	ī	SDX			4,836	SDX	0
F D-1	. 4				CLE	ERK SECTION (Ta	r) <u>Feb</u>	26 2024 10:57	7AM Mia	Chairez Order t
	to Correction		0.000.00		Tax A	fter Correction				Net Change
_evy <u>12</u>	<u>2.30600</u>	Gen Tax	<u>9,329.62</u>	ļ	Levy	122.30600	Gen Tax	<u>7,739.28</u>	ļ	<u>-1,590.34</u>
		SDX \$	<u>96.72</u>				SDX \$	<u>96.72</u>	l I	0.00
DX Tax	Dollars		9,232.90	i	SDX 1	Tax Dollars	<u>-</u>	<u>7,642.56</u>	i	<u>-1,590.34</u>
	Comment:									
				T	REASU	RER SECTION (S	ummary)			
Net Char	ige in Assesse	ed Value		<u>-13</u>	,003	Type of Correct	ion <u>Abate</u>			
	influence)					Correction Cod				
	le Mill Levy		<u>12:</u>	2.30	<u> 2600</u>	Tax Statement				
	ige in Levied 1		<u>-1</u>	1,59	0.34	Owner ZERMO		O OLEMENICI	٨	
	ige in SDX Exe				0.00		NO ARNULFO CACTUS DR	& CLEMENCI	<u>^</u>	
	nge in Total Tax	x Dollars	<u>-1</u>		0.34	•	N CITY, KS 67	846		
Refund A	mount				0.00					
	Comment:									

By order of the Board of County Commissioners of **Finney County** , Kansas. (Per K.S.A. 79-1475, 79-1701, 79-1701a, and 79-1702) (Date) Approved by Commission: Attest by County Clerk:

TAX ROLL CORRECTION - REAL ESTATE AAELT014

Printed by / Date Time mchairez 2/26/2024 10:57:23AM

Taxpayer THEV00002

System Control #

2024000069

Tax Year 2023

THE VALLEY STATE BANK

User Control# 2024000069 **CAMA #** 317-36-0-00-049-00-0-00

Type of Correction Abate

PO BOX 1768

GARDEN CITY, KS 67846-1768

Tax Unit 125 | 1457

Quick Ref. R14548

Windmill Estates, S36, T25, R33W, Lot 06,

Parcel <u>317360000049000</u>

ACRES 2.3

Tract #

			usd <u>us</u>	D 4	<u> 157</u>					
					ΔΡΡΚΔΙ	Property L SER SECTION (Va				City, KS 67846 ndra Kendall Approved
						•	,	14 2024 4.401	W COI	idra Rendali Approved
		Correction:	Total		Appra CL	ised After Correct		Total		Not Change
	and 6,500	Imp 337,360	353,860		RR	Land 16,500	Imp 277,990	294,490	1	Net Change -59,370
-	<u> </u>		<u> </u>	1						
Total16	5,500	337,360	353,860		Total	16,500	277,990	294,490	l	-59,370
Assessed	Prior to C	orrection:			Assess	sed After Correction	on:			
	Land	Imp	Total		CL	Land	lmp	Total		Net Change
RR	1,898	38,796	40,694		RR	1,898	31,969	33,867	1	-6,827
Total	1,898	38,796	40,694		Total	1,898	31,969	33,867	1	-6,827
SDX			4,836	ı	SDX			4,836	SDX	0
Comm	ment: <u>20</u>	- 23 Payment U	INDER PROTE	ST	- -					
					CLE	ERK SECTION (Tax	r) <u>Feb</u>	26 2024 10:57	7AM M	ia Chairez Order to Prin
Tax Prior to Co	rrection				Tax A	fter Correction				Net Change
Levy <u>121.9260</u>	<u>0</u>	Gen Tax	<u>4,961.66</u>	ı			Gen Tax	<u>4,129.28</u>	1	<u>-832.38</u>
		SDX \$	96.72	ļ			SDX \$	<u>96.72</u>	į	0.00
SDX Tax Dollar	s		<u>4,864.94</u>		SDX 1	ax Dollars		<u>4,032.56</u>	 	<u>-832.38</u>
Comn	nent:			'					'	
				7	reasu	RER SECTION (Su	ımmary)			
Net Change in A	Assessed	Value		<u>-6</u>	6,827	Type of Correcti	on Abate			
	nce)					Correction Code				
no SDX influer	o SDX influence)		<u>121.92600</u>		2600	Tax Statement #				
•	Levy		12	1.0		Owner FLOR00226				
Applicable Mill	-	x Dollars			32.38	·				
Applicable Mill Net Change in I	Levied Tax				32.38 0.00	FLORES	MARTINEZ I	BRENDA E &		
Applicable Mill Net Change in I Net Change in S	Levied Tax	nption		<u>-83</u>		FLORES 830 MAI	MARTINEZ I	_		
Applicable Mill Net Change in I Net Change in S Net Change in	Levied Tax SDX Exem Total Tax I	nption		<u>-83</u>	0.00	FLORES 830 MAI	MARTINEZ I	_		
(no SDX Influer Applicable Mill Net Change in I Net Change in S Net Change in S Refund Amoun	Levied Tax SDX Exem Total Tax I	nption		<u>-83</u>	0.00 32.38	FLORES 830 MAI	MARTINEZ I	_		

By order of the Board of County Commissioners of	Finney County	, Kansas.	
(Per K.S.A. 79-1475, 79-1701, 79-1701a, and 79-1702)			(Date)
Approved by Commission:			
Attest by County Clerk:			

TAX ROLL CORRECTION - REAL ESTATE AAELT014

Printed by / Date Time mchairez 2/26/2024 10:57:23AM

Taxpayer WELL00058

WELLS FARGO

ATTN: TAX DEPARTMENT

PO BOX 10335

DES MOINES, IA 50306-0335

 System Control #
 2024000070

 User Control #
 2024000070

 CAMA #
 267-36-0-00-00-005-00-00-00

Tax Year 2023 Tract #

Type of Correction Abate Quick Ref. R5477

Speer Addition---962, S36, T24, R33W, BLOCK

01, Lot 02, ACRES 6.77

Tax Unit 90 GC 457

Parcel 2673600000005000 **USD** USD 457

Property Location 2345 S Old Hwy 83 - Garden City, KS 67846

						Property L	ocation 23	45 S Old Hwy 8	oo - Gai	den City, NO 070
					APPRA	ISER SECTION (Va	lue) <u>Feb</u>	14 2024 4:52P	M Sond	Ira Kendall Appro
Α	ppraised Prio	r to Correction:			Appra	ised After Correct	on:			
CL	Land	Imp	Total	-	CL	Land	lmp	Total	1	Net Change
RR -	23,310	257,900	281,210		RR	23,310	239,370	262,680	Ι_	-18,530
Total _	23,310	257,900	281,210		Total	23,310	239,370	262,680	Ι _	-18,530
As	sessed Prior t	o Correction:			Asses	sed After Correction	on:			
CL	Land	Imp	Total		CL	Land	lmp	Total		Net Change
RR _	2,681	29,659	32,340	Ι	RR	2,681	27,528	30,209	I	-2,131
Total	2,681	29,659	32,340	1	Total	2,681	27,528	30,209	Ī	-2,131
SDX			4,836	1	SDX			4,836	SDX	0
	Comment:	2023 PAYMENT U	JNDER PROTE	ST			·			
					CL	ERK SECTION (Tax	:) <u>Feb</u>	26 2024 10:57	'AM Mia	Chairez Order t
Гах Pric	r to Correctio	n			Tax A	fter Correction				Net Change
_evy <u>1</u> 2	22.32000	Gen Tax	<u>3,955.84</u>	Ι			Gen Tax	<u>3,695.16</u>	1	<u>-260.68</u>
		SDX \$	<u>96.72</u>	į			SDX \$	<u>96.72</u>	į	0.00
SDX Tax	Dollars		3,859.12		SDX	Tax Dollars		3,598.44	 	<u>-260.68</u>
	Comment:			•					'	
				T	REASU	RER SECTION (Su	ımmary)			
Net Cha	nge in Assess	sed Value		<u>-2</u>	2,131	Type of Correcti				
•	influence)			_		Correction Code				
	ole Mill Levy				<u>2000</u>	Tax Statement #				
	nge in Levied			<u>-26</u>	60.68	Owner KRAF00				
1-4-01	nge in SDX Ex	kemption			0.00		<u>IOSEPH L /</u> DLD HIGHWA	Y 83		
vet Cna				-26	0.68					
	nge in Total T	ax Dollars				GARDEI	<u>n Cii y</u> , KS 6/	040-0942		
Net Cha	nge in Total Ta Amount	ax Dollars			0.00	GARDEI	N CITY, KS 67	<u>7 040-0942</u>		

By order of the Board of County Commissioners of (Per K.S.A. 79-1475, 79-1701, 79-1701a, and 79-1702)	Finney County	, Kansas.	(Date)
Approved by Commission:			
Attest by County Clerk:			

TAX ROLL CORRECTION - REAL ESTATE AAELT014

Printed by / Date Time mchairez 2/26/2024 10:57:23AM

Taxpayer GOLD00051

GOLDEN PLAINS CREDIT UNION

System Control # 2024000071 User Control# 2024000071 **CAMA#** <u>273-05-0-40-20-008-01-0-01</u> **Tax Year** 2023 Tract # 0 07396 Type of Correction Abate Quick Ref. R6921

PO BOX 459

GARDEN CITY, KS 67846-0459

Tax Unit 1 **GARDEN CITY** Parcel <u>2730504020008010</u> HSD 457

NORTHEAST TERRITORY 1ST ADD---574, S05, T24, R32W, BLOCK 02, Lot 08, TR BEG SE COR LOT 8 TH N 102.94` TH NWLY 146.94` TH

			USD USE	<u>) 457</u>			<u>SWLY 53</u>	.78` TH S	SELY 186.2` TO POB	
					Property	Location 280	2 Broadmoor	PL - Gar	den City, KS 67846	
				APPRA	ISER SECTION (V	/alue) Feb 1	5 2024 9:00A	M Sondr	a Kendall Approved	
Α	ppraised Prio	r to Correction:		Appra	ised After Correc	tion:				
CL	Land	Imp	Total	CL	Land	Imp	Total	1	Net Change	
RU	23,600	349,190	372,790	RU	23,600	333,730	357,330	I _	-15,460	
Total	23,600	349,190	372,790	Total	23,600	333,730	357,330	Ι _	-15,460	
Ass	sessed Prior t	o Correction:		Asses	sed After Correct	ion:		_		
CL	Land	Imp	Total	CL	Land	lmp	Total		Net Change	
RU	2,714	40,157	42,871	l RU	2,714	38,379	41,093	Ι.	-1,778	
Total	2,714	40,157	42,871	Total	2,714	38,379	41,093	į į	-1,778	
SDX			4,836	SDX			4,836	SDX	0	
	Comment:	2023 PAYMENT	UNDER PROTES	<u>ST</u>		_		•		
				CLI	ERK SECTION (Ta	ax) Feb	26 2024 10:57	'AM Mia	Chairez Order to Print	i
Tax Prio	r to Correctio	n			fter Correction	,			Net Change	
Levy <u>16</u>	60.03300	Gen Tax	<u>6,860.78</u>		160.03300	Gen Tax	6,576.24	I	<u>-284.54</u>	
		SDX \$	<u>96.72</u>	į		SDX \$	<u>96.72</u>	į	0.00	
SDX Tax	Dollars		<u>6,764.06</u>	SDX 1	Tax Dollars		6,479.52	 	<u>-284.54</u>	
	• .			1				1		
	Comment:									
	Comment:			TREASU	RER SECTION (S	Summary)				
Net Cha	nge in Assess	sed Value		TREASU	RER SECTION (S					
(no SDX	nge in Assess (influence)	sed Value		<u>-1,778</u>	Type of Correc	tion <u>Abate</u> de <u>TP</u>				
(no SDX Applical	nge in Assess (influence) ble Mill Levy				Type of Correc Correction Coo Tax Statement	tion <u>Abate</u> de <u>TP</u> # 5041				
(no SDX Applical Net Cha	nge in Assess (influence) ble Mill Levy nge in Levied	Tax Dollars	<u>160</u>	<u>-1,778</u>	Type of Corrector Correction Coc Tax Statement	tion <u>Abate</u> de <u>TP</u> # 5041	AES.			
(no SDX Applical Net Cha Net Cha	nge in Assess (influence) ble Mill Levy nge in Levied nge in SDX E	Tax Dollars	<u>160</u>	<u>-1,778</u> .03300	Type of Correction Cor	tion <u>Abate</u> de <u>TP</u> # 5041 00045 TON ERNIE JAI				
(no SDX Applical Net Cha Net Cha	nge in Assess (influence) ble Mill Levy nge in Levied	Tax Dollars	<u>160</u> =	<u>-1,778</u> <u>.03300</u> <u>284.54</u>	Type of Correction Coc Correction Coc Tax Statement Owner WHAR WHAR 2802 N	tion <u>Abate</u> de <u>TP</u> # 5041	<u>PL</u>			

By order of the Board of County Commissioners of	Finney County	, Kansas.	
(Per K.S.A. 79-1475, 79-1701, 79-1701a, and 79-1702)			(Date)
Approved by Commission:			
Attest by County Clerk:			

TAX ROLL CORRECTION - REAL ESTATE AAELT014

Printed by / Date Time mchairez 2/26/2024 10:57:23AM

Taxpayer MEDI00078

MEDINA FRED & FRANCES

<u>202 SPENCER ST</u> <u>GARDEN CITY, KS 67846-5072</u>
 System Control #
 2024000072

 User Control #
 2024000072

 CAMA #
 266-13-0-10-38-014-00-0-01

Tax Year 2023
Tract # 0 03945 0000(
Type of Correction Abate
Quick Ref. R5203

Tax Unit 1 GARDEN CITY

Parcel <u>2661301038014000</u> USD USD 457 <u>SAFFORD`S ADDN---357, S13, T24, R33W, BLOCK 02, LOTS 14,15 & W2 LOT 16</u>

			USD US	D 4	<u>157</u>						
						Property	Location 20	2 Spencer ST	- Garder	n City, KS 67846	
-					APPRA	ISER SECTION (Value) <u>Feb</u>	15 2024 9:42A	M Sond	ra Kendall Approved	
	Annraised Prior	to Correction:			Δnnr	aisad Aftar Corra	ction:				
CL	Appraised Prior to Correction: Appraised After Correction: CL Land Imp Total CL Land Imp Total 16,000 140,880 156,880 RU 16,000 134,940 150,940 -5,940										
RU	16,000	140,880	156,880	i	RU	16,000	134,940	150,940	i	-5,940	
Total	16,000	140,880	156,880	ı	Total	16,000	134,940	150,940	-	-5,940	
		Correction:			Asses	sed After Correc	tion:		_		
CL	Land	Imp	Total	ı	CL	Land	lmp	Total	1	Net Change	
RU	1,840	16,201	18,041	İ	RU	1,840	15,518	17,358	i	-683	
Total	1,840	16,201	18,041	İ	Total	1,840	15,518	17,358	İ	-683	
SDX			4,836	I	SDX			4,836	SDX	0	
	Comment:	2023 PAYMENT	UNDER PROTE	ST							
					CL	ERK SECTION (T	ax) Feb	26 2024 10:57	'AM Mia	Chairez Order to Pri	nt
Tax P	rior to Correction	1									_
			<u>2,887.16</u>	ı			Gen Tax	<u>2,777.86</u>	ı	•	
		SDX \$	96.72	į			SDX \$	96.72	į	0.00	
SDX 1	Tax Dollars		2,790.44	 	SDX	Tax Dollars		<u>2,681.14</u>	l I	<u>-109.30</u>	
	Comment:			•					•		
				7	REASL	JRER SECTION (Summary)				
Net C	hange in Assesse	ed Value			<u>-683</u>	Type of Corre	ction Abate				
•	•										
Appli	cable Mill Levy		<u>160</u>	0.0	<u>3300</u>	Tax Statemen	t# <u>72</u>				
Net C	hange in Levied	Tax Dollars		<u>-10</u>	<u> 9.30</u>						
Net C	hange in SDX Ex	emption			0.00			<u>NCES</u>			
Net C	hange in Total Ta	x Dollars		<u>-10</u>	9.30			846-5072			
Refun	d Amount				0.00	<u>5, 110</u>					
	Comment:										

By order of the Board of County Commissioners of

(Per K.S.A. 79-1475, 79-1701, 79-1701a, and 79-1702)

Finney Count

, Kansas. (Date)

Approved	by (Comm	ission:

Attest	hv	County	Clerk:

TAX ROLL CORRECTION - REAL ESTATE AAELT014

Printed by / Date Time mchairez 2/26/2024 10:57:23AM

Taxpayer THEV00002

System Control #

<u>2024000075</u>

Tax Year 2023

THE VALLEY STATE BANK

User Control# 2024000075 CAMA# <u>272-09-0-20-18-007-00-0-00</u>

Type of Correction Abate

PO BOX 1768

GARDEN CITY, KS 67846-1768

Tax Unit 2 **GARDEN CITY DD2** Quick Ref. R6032

Parcel <u>2720902018007000</u>

Tract #

USD <u>USD 457</u> INDIAN HILL SUBDIVISION---186, S09, T24, R32W, BLOCK 04, Lot 14, EX TR BEG SW COR LT 14 TH NE 76.4 TH WLY 68.8 TH S 13.85 TO

<u>POB</u>

					_	Property Lo	ocation 20	03 Apache DR	- Garde	en City, KS 67846
				A	PPRA	ISER SECTION (Val	ue) <u>Feb</u>	15 2024 1:15F	M Sono	Ira Kendall Approved
Ap	praised Prior	to Correction:			Appra	ised After Correction	on:			
CL	Land	Imp	Total		CL	Land	lmp	Total		Net Change
RU _	16,560	320,390	336,950		RU	16,560	246,460	263,020	_	-73,930
Гotal	16,560	320,390	336,950		Total	16,560	246,460	263,020	Ι _	-73,930
Asse	essed Prior to	Correction:	_		Asses	sed After Correction	า:			
CL	Land	Imp	Total		CL	Land	Imp	Total	1	Net Change
RU	1,904	36,845	38,749	I	RU	1,904	28,343	30,247	1	-8,502
Total	1,904	36,845	38,749		Total	1,904	28,343	30,247	Ī	-8,502
SDX			4,836	I	SDX			4,836	SDX	0
	Comment:	2023 PAYMENT U	JNDER PROTES	<u> </u>	CLI	ERK SECTION (Tax)	<u>Fet</u>	26 2024 10:57	'AM Mia	Chairez Order to Print
Tax Prior	to Correction				Tax A	fter Correction				Net Change
Levy <u>161</u>	<u>1.55100</u>	Gen Tax	<u>6,259.94</u>	I	Levy	<u>161.55100</u> G	en Tax	4,886.44	1	<u>-1,373.50</u>
		SDX \$	<u>96.72</u>	ļ			SDX \$	96.72		0.00
SDX Tax I	Dollars		6,163.22	 	SDX	Tax Dollars		<u>4,789.72</u>	1	<u>-1,373.50</u>
	Comment:			1					1	
				TI	REASU	RER SECTION (Sui	nmary)			
	ge in Assesse influence)	ed Value		<u>-8,</u>	<u>502</u>	Type of Correction Code				
Applicabl	le Mill Levy		<u>161</u>	.55	<u>100</u>	Tax Statement #	<u>11044</u>			
Net Chan	ge in Levied 1	Tax Dollars	<u>-1,</u>	373	<u>3.50</u>	Owner ALVA000				
let Chan	ge in SDX Exe	emption		(0.00		<u>' MIGUEL FE PACHE DR</u>	ERNANDO & S.	<u>AKAI</u>	
Net Chan	hange in SDX Exemption hange in Total Tax Dollars				3. <u>50</u>		CITY, KS 67	7846-3701		
Refund A	mount			(0.00					
	Comment:									

By order of the Board of County Commissioners of **Finney County** , Kansas. (Per K.S.A. 79-1475, 79-1701, 79-1701a, and 79-1702) (Date)

Approved by Commission:

Attest by County Clerk:

TAX ROLL CORRECTION - REAL ESTATE AAELT014

Printed by / Date Time mchairez 2/26/2024 10:57:23AM

Taxpayer ROSA00023

ROSAS ENRIQUE & MARIA ESTELA

System Control # User Control#

2024000076 2024000076 **Tax Year** 2022 Tract #

CAMA # 273-07-0-30-15-008-00-0-01

0 03405 00000 Type of Correction Abate

Quick Ref. R8126

<u>HOWERTON REPLAT OUTLOTS 2 & 3---177,</u> <u>S07, T24, R32W, BLOCK 01, W2 LOT 7 & LOT 8</u>

620 W OLIVE ST

GARDEN CITY, KS 67846-4273

Tax Unit 1 **GARDEN CITY**

Parcel <u>2730703015008000</u>

<u>-1,073.60</u>

<u>1,073.60</u>

USD USD 457

			USD USL	<u>) 457</u>						
Check	Payable to: R	OSAS ENRIQUE &	MARIA ESTELA	<u>\</u>	Property L	ocation 620	W Olive ST -	Garden	City, KS 67846	
				APPRA	ISER SECTION (Va	lue) Feb 1	5 2024 3:16F	M Sond	ra Kendall Approved	
,	Appraised Prio	r to Correction:		Appra	ised After Correct	ion:				
CL	Land	Imp	Total	CL	Land	Imp	Total	1	Net Change	
RU	17,690	173,050	190,740	RU	17,690	116,490	134,180	_	-56,560	
Total	17,690	173,050	190,740	Total	17,690	116,490	134,180	Ι _	-56,560	
As	ssessed Prior t	o Correction:		Asses	sed After Correction	on:				
CL	Land	Imp	Total	CL	Land	lmp	Total	1	Net Change	
RU	2,034	19,901	21,935	RU	2,034	13,396	15,430	1	-6,505	
Total	2,034	19,901	21,935	Total	2,034	13,396	15,430		-6,505	
SDX		_	4,600	SDX		_	4,600	SDX	0	
	Comment:	2022 PAYMENT L	JNDER PROTES	<u>ST</u>						
				CLI	ERK SECTION (Tax	() <u>Feb 2</u>	26 2024 10:57	'AM Mia	Chairez Order to Pri	<u>nt</u>
Tax Pri	or to Correctio	n		Tax A	fter Correction				Net Change	
Levy 1	165.04300	Gen Tax	3,620.22	Levy	<u>165.04300</u>	Gen Tax	2,546.62	1	<u>-1,073.60</u>	
		SDX \$	92.00	ļ		SDX \$	92.00		0.00	
SDX Ta	ax Dollars		3,528.22	l SDX 1	Tax Dollars		<u>2,454.62</u>		<u>-1,073.60</u>	
	Comment:			'				'		
				TREASU	RER SECTION (Su	ımmary)				
	ange in Assess	sed Value		<u>-6,505</u>	Type of Correcti					
•	X influence)			0.4000	Correction Code	-				
•	able Mill Levy			.04300	Tax Statement #					
	ange in Levied		<u>-1,</u>	<u>073.60</u>	Owner ROSA00	<u>)023</u> ENRIQUE & M.	ADIA ESTELA			
Net Ch	ange in SDX Ex	kemption		0.00	RUSAS	LINITIQUE & IVI	AINIA ESTELA	3		

Comment:

Refund Amount

Net Change in Total Tax Dollars

By order of the Board of County Commissioners of	Finney County	, Kansas.	
(Per K.S.A. 79-1475, 79-1701, 79-1701a, and 79-1702)			(Date)
Approved by Commission:			
Attest by County Clerk:			

620 W OLIVE ST

GARDEN CITY, KS 67846-4273

TAX ROLL CORRECTION - REAL ESTATE AAELT014

Printed by / Date Time mchairez 2/26/2024 10:57:23AM

Taxpayer CROU00043

System Control #

2024000077 2024000077 Tax Year 2023

CROUCH DAVID L

User Control#

CAMA # 272-09-0-30-06-019-00-0-00

Tract #

Type of Correction Abate

2607 E SCHULMAN AVE

GARDEN CITY, KS 67846-9022

Tax Unit 1 **GARDEN CITY** Quick Ref. R6227

Parcel <u>2720903006019000</u>

S09, T24, R32W, ACRES 1.4, A TR BEG 30' N & 245' W OF SE COR SW4 TH W 270' TH N 200' TH E 300' TH S 180.4' TH SWLY 35.7' TO POB

USD USD 457

				APPRAIS	SER SECTION (V	alue) <u>Feb</u>	15 2024 4:05P	M Sond	ra Kendall Appr
A	ppraised Prior	to Correction:		Apprai	ised After Correc	tion:			
CL	Land	lmp	Total	CL	Land	lmp	Total		Net Change
RU .	270,400	162,830	433,230	RU	135,200	193,110	328,310	I _	-104,920
Total	270,400	162,830	433,230	Total	135,200	193,110	328,310	Ι _	-104,920
As	sessed Prior to	Correction:		Assess	sed After Correcti	ion:			
CL	Land	lmp	Total	CL	Land	Imp	Total		Net Change
RU .	31,096	18,725	49,821	RU	15,548	22,208	37,756	1	-12,065
Total	31,096	18,725	49,821	Total	15,548	22,208	37,756		-12,065
SDX			4,836	SDX		_	4,836	SDX	0
	Comment:	2023 PAYMENT	JNDER PROTES	<u>5T</u>					
				CLE	ERK SECTION (Ta	x) <u>Feb</u>	26 2024 10:57	'AM Mia	Chairez Order
Tax Pric	or to Correction	า		Tax Af	ter Correction				Net Change
Levy <u>1</u>	60.03300	Gen Tax	7,973.00	Levy	160.03300	Gen Tax	6,042.22		<u>-1,930.78</u>
		SDX \$	<u>96.72</u>			SDX \$	96.72	!	0.00
SDX Ta	x Dollars		<u>7,876.28</u>	SDX T	ax Dollars		<u>5,945.50</u>		<u>-1,930.78</u>
	Comment:		•						
				TREASU	RER SECTION (S	ummary)			
	inge in Assess	ed Value	<u>-</u>	12,065	Type of Correct				
	(influence)		400	00000	Correction Cod				
	ble Mill Levy	Toy Dollars		03300	Tax Statement				
	inge in Levied inge in SDX Ex		<u>-1,8</u>	930.78		CH DAVID L			
	_	•	1 (0.00 930.78		SCHULMAN A	<u>VE</u>		
Net Change in Total Tax Dollars			<u>-1,3</u>	0.00	GARDE	EN CITY, KS 67	846-9022		
Refund									
Refund									
Refund	Comment:								
Refund	Comment:								

By order of the Board of County Commissioners of	Finney County	, Kansas.	
(Per K.S.A. 79-1475, 79-1701, 79-1701a, and 79-1702)			(Date)
Approved by Commission:			
Attest by County Clerk:			

TAX ROLL CORRECTION - REAL ESTATE AAELT014

Printed by / Date Time mchairez 2/26/2024 10:57:23AM

Taxpayer RAMI00307

RAMIREZ DAVID A &

ADAME-HERNANDEZ NATIVIDAD 2010 PINECREST AVE

GARDEN CITY, KS 67846-3441

System Control # 2024000078 User Control# 2024000078 **CAMA#** 274-18-0-20-04-010-00-0-01

Tax Unit 1 **GARDEN CITY**

Parcel <u>2741802004010000</u> USD <u>USD 457</u>

Tax Year 2023

Tract # <u>0 01011 00000</u> Type of Correction Abate

Quick Ref. R11394

JONES ADDITION---205, S18, T24, R32W,

BLOCK 18, Lot 05

									rden City, KS 67846
				APPRA	ISER SECTION (Va	lue) <u>Feb</u>	<u>15 2024 4:20P</u>	M Sond	ra Kendall Approve
	Appraised Prior	to Correction:		Appra	ised After Correct				
CL	Land	Imp	Total	CL	Land	lmp	Total		Net Change
RU	9,900	214,650	224,550	RU	9,900	173,510	183,410	_	-41,140
Total	9,900	214,650	224,550	Total	9,900	173,510	183,410	Ι _	-41,140
A	sessed Prior to	Correction:		Asses	sed After Correction	on:			
CL	Land	Imp	Total	CL	Land	lmp	Total		Net Change
RU	1,139	24,685	25,824	RU	1,139	19,954	21,093	I	-4,731
Total	1,139	24,685	25,824	Total	1,139	19,954	21,093		-4,731
SDX			4,836	SDX			4,836	SDX	0
	Comment:	2023 PAYMENT U	JNDER PROTES	<u>ST</u>		•			
				CLI	ERK SECTION (Tax	:) <u>Feb</u>	26 2024 10:57	'AM Mia	Chairez Order to P
Tax Pri	or to Correction	า		Tax A	fter Correction				Net Change
Levy 1	60.03300	Gen Tax	<u>4,132.70</u>	Levy	160.03300	Gen Tax	<u>3,375.58</u>	I	<u>-757.12</u>
		SDX \$	<u>96.72</u>			SDX \$	<u>96.72</u>	į	0.00
SDX Ta	x Dollars		4,035.98	SDX	Tax Dollars		3,278.86		<u>-757.12</u>
	Comment:		l					ı	
				TREASU	RER SECTION (Su	ımmary)			
	ange in Assess	ed Value		<u>-4,731</u>	Type of Correcti				
	X influence)				Correction Code				
	ble Mill Levy		·	<u>03300</u>	Tax Statement #				
	ange in Levied		=	<u>757.12</u>	Owner RAMIDO				
	ange in SDX Ex			0.00		Z DAVID A & NECREST AVI	=		
Net Ch	ange in Total Ta	x Dollars	=3	<u>757.12</u>		N CITY, KS 67			
Refund	Amount			0.00					
	Comment:								

By order of the Board of Cou (Per K.S.A. 79-1475, 79-1701,	•	Finney County	, Kansas.	(Date)
Approved by Commission:	70 170 ta, ama 10 110 2)			(2010)
Attest by County Clerk:				

TAX ROLL CORRECTION - REAL ESTATE AAELT014

Printed by / Date Time mchairez 2/26/2024 10:57:23AM

Taxpayer RUSS00047

RUSSELL MICHAEL L & KYRA

2301 N ZIPPER ST GARDEN CITY, KS 67846-3681

Attest by County Clerk:

 System Control #
 2024000079

 User Control #
 2024000079

CAMA# 272-10-0-00-02-013-00-0-00

Tax Year 2023

Tract #

Type of Correction Abate

Quick Ref. R308565

Chappel Heights First Addition, S10, T24, R32W,

BLOCK 07, Lot 08, ACRES 0.22

Tax Unit 303 CITY GC RHID DD2

Parcel <u>2721000002013000</u>

USD <u>USD 457</u>

			APPRAIS	ER SECTION (Va	ilue) Feb	15 2024 4:24P	M Sondi	ra Kendall Appro
Appraised Price	or to Correction:		Apprais	sed After Correct	ion:			
CL Land	Imp	Total	CL	Land	lmp	Total		Net Change
.U <u> </u>	0	0	AU	0	0	0	_	0
RU 31,350	310,620	341,970	RU	31,350	297,960	329,310	I _	-12,660
31,350	310,620	341,970	Total	31,350	297,960	329,310	I _	-12,660
Assessed Prior	to Correction:		Assesse	ed After Correction	on:			
L Land	Imp	Total	CL	Land	lmp	Total		Net Change
J 0		0	AU -	0	0	0	Ι	0
J 3,605	35,721	39,326	RU -	3,605	34,265	37,870	1	-1,456
otal 3,605	35,721	39,326	Total	3,605	34,265	37,870	Ι.,	-1,456
ОХ		4,836	SDX		_	4,836	SDX	0
Comment:	2023 PAYMENT L	INDER PROTES	<u>5T</u>			_		
y <u>161.55100</u>	Gen Tax	<u>6,353.16</u>	Levy	<u>161.55100</u>	Gen Tax	<u>6,117.94</u>		<u>-235.22</u>
X Tax Dollars Comment:	SDX \$	96.72 6.256.44		x Dollars		96.72 6,021.22	 	<u>0.00</u> <u>-235.22</u>
Comment:	·········			ER SECTION (Se	ummary)			
Comment: et Change in Asses o SDX influence) oplicable Mill Levy	ssed Value	6.256.44			ummary) ion Abate e TP			
Comment: t Change in Asses SDX influence) plicable Mill Levy	sed Value	6,256.44	TREASUR -1,456	Type of Correct Correction Cod Tax Statement #	ummary) ion Abate e IP ± 2372	6,021.22	<u> </u>	
Comment: et Change in Asses o SDX influence)	ssed Value	6,256.44	TREASUR -1,456 55100	Type of Correct Correction Cod Tax Statement # Owner RUSSOG RUSSE	ummary) ion Abate e IP f 2372 0047 LL MICHAEL L	6,021.22		
Comment: t Change in Asses SDX influence) plicable Mill Levy t Change in Leviet Change in SDX E	sed Value d Tax Dollars Exemption	6,256.44 161.	TREASUR -1,456 55100 235.22	Type of Correct Correction Cod Tax Statement # Owner RUSSO RUSSE 2301 N.	ummary) ion Abate e IP ± 2372	6.021.22 & KYRA		
Comment: t Change in Asses SDX influence) plicable Mill Levy t Change in Levier t Change in SDX E	sed Value d Tax Dollars Exemption	6,256.44 161.	TREASUR -1,456 55100 235.22 0.00	Type of Correct Correction Cod Tax Statement # Owner RUSSO RUSSE 2301 N.	ummary) ion Abate e TP f 2372 0047 LL MICHAEL L	6.021.22 & KYRA		
Change in Asses SDX influence) Dicable Mill Levy Change in Levied Change in SDX E	sed Value d Tax Dollars Exemption	6,256.44 161.	TREASUR -1,456 55100 235.22 0.00 235.22	Type of Correct Correction Cod Tax Statement # Owner RUSSO RUSSE 2301 N	ummary) ion Abate e TP f 2372 0047 LL MICHAEL L	6.021.22 & KYRA		
Comment: et Change in Asses o SDX influence) oplicable Mill Levy et Change in Levie et Change in SDX E et Change in Total	sed Value d Tax Dollars Exemption	6,256.44 161.	TREASUR -1,456 55100 235.22 0.00 235.22	Type of Correct Correction Cod Tax Statement # Owner RUSSO RUSSE 2301 N	ummary) ion Abate e TP f 2372 0047 LL MICHAEL L	6.021.22 & KYRA		

TAX ROLL CORRECTION - REAL ESTATE AAELT014

Printed by / Date Time mchairez 2/26/2024 10:57:23AM

Taxpayer POWE00132

System Control #

2024000080

Tax Year 2023

POWELL LARRY & MYRNA TRUST

User Control# 2024000080 **CAMA#** 279-29-0-40-03-019-00-0-01 Tract # 1 00807 33000 Type of Correction Abate

Quick Ref. R13889

2209 GRANDVIEW DR E **GARDEN CITY, KS 67846-9668**

Comment:

Tax Unit 90 GC 457

SOUTHWIND---377, S29, T24, R32W, Lot 33

Parcel <u>2792904003019000</u>

IISD 457

Ohaali D	avable to: PO	WELL LARRY & M	IYRNA IRUSI			Property	Location 220	9 Grandview L	JKE - C	Garden City, KS 67	
				_	APPRAIS	SER SECTION (V	/alue) Feb	15 2024 4:27F	PM Sond	ra Kendall Approve	
Δr	opraised Prior	to Correction			Annrai	sed After Correc	etion:				
CL	Land	Imp	Total	ı	CL	Land	lmp	Total	1	Net Change	
RR	53,630	460,150	513,780	i	RR	53,630	433,770	487,400	İ	-26,380	
Total	53,630	460,150	513,780	ı	Total	53,630	433,770	487,400	-	-26,380	
- Ass	essed Prior to	Correction:			Assess	ed After Correct	ion:				
CL	Land	lmp	Total	ı	CL	Land	lmp	Total	1	Net Change	
RR	6,167	52,917	59,084	İ	RR	6,167	49,884	56,051	İ	-3,033	
Total	6,167	52,917	59,084	İ	Total	6,167	49,884	56,051	İ	-3,033	
SDX			4,836	ı	SDX			4,836	SDX	0	
		_					-		-		
	Comment:	2023 PAYMENT U	INDER PROTE	ST							
	Comment:	2023 PAYMENT U	INDER PROTE	ST		RK SECTION (Ta	ax) <u>Feb</u>	26 2024 10:57	7AM Mia	Chairez Order to F	<u>Print</u>
ax Prior	Comment:		INDER PROTE	ST	CLE	RK SECTION (Ta	ax) <u>Feb</u>	26 2024 10:57	7AM Mia	Chairez Order to F	<u> </u>
	r to Correction		7,227.16	<u>ST</u>	CLE Tax Aft		ax) <u>Feb</u> Gen Tax	26 2024 10:57 6,856.16	7AM Mia		<u>Print</u>
	r to Correction			 	CLE Tax Aft	ter Correction	,		7AM Mia	Net Change	<u></u> - <u>Print</u>
Levy <u>12</u>	r to Correction	Gen Tax SDX \$	<u>7,227.16</u>	 	CLE Tax Aft Levy	ter Correction	Gen Tax	<u>6,856.16</u>	7AM Mia	Net Change -371.00	<u>Print</u>
_evy <u>12</u>	r to Correction 2.32000	Gen Tax SDX \$	7,227.16 96.72	 	CLE Tax Aft Levy	ter Correction 122.32000	Gen Tax	6,856.16 96.72	'AM Mia 	Net Change -371.00 0.00	<u>Print</u>
Levy <u>12</u>	r to Correction 2.32000 Dollars	Gen Tax SDX \$	7,227.16 96.72		CLE Tax Aft Levy SDX Ta	ter Correction 122.32000	Gen Tax SDX \$	6,856.16 96.72	'AM Mia	Net Change -371.00 0.00	<u>Print</u>
Levy <u>12</u> SDX Tax Net Char	r to Correction 2.32000 Dollars Comment:	Gen Tax SDX \$	7,227.16 96.72	 T	CLE Tax Aft Levy SDX Ta	ter Correction 122.32000 ax Dollars	Gen Tax SDX \$ Summary)	6,856.16 96.72	'AM Mia	Net Change -371.00 0.00	<u>Print</u>
Levy 12 SDX Tax Net Char	r to Correction 2.32000 Dollars Comment: nge in Assesse influence)	Gen Tax SDX \$	7,227.16 96.72 7,130.44	 -	CLE Tax Aft Levy SDX Ta	ter Correction 122.32000 ax Dollars RER SECTION (S Type of Correction Correctio	Gen Tax SDX \$ Summary) etion Abate de TP	6,856.16 96.72	'AM Mia	Net Change -371.00 0.00	<u>Print</u>
evy 12. SDX Tax Net Char no SDX Applicab	r to Correction 2.32000 Dollars Comment: nge in Assesse influence)	Gen Tax SDX \$	7,227.16 96.72 7.130.44	 	CLE Tax Aff Levy SDX Ta REASUF .033	ter Correction 122.32000 ax Dollars RER SECTION (S Type of Correction Correctio	Gen Tax SDX \$ Summary) etion Abate de TP # 14397	6,856.16 96.72	'AM Mia	Net Change -371.00 0.00	Print
Levy 12. SDX Tax Net Char no SDX Applicab	r to Correction 2.32000 Dollars Comment: nge in Assesse influence) ble Mill Levy nge in Levied T	Gen Tax SDX \$	7,227.16 96.72 7.130.44	 -3	CLE Tax Aff Levy SDX Ta REASUF .033	ter Correction 122.32000 ax Dollars RER SECTION (S Type of Correction Correc	Gen Tax SDX \$ Summary) etion Abate de TP # 14397	6,856.16 96.72 6,759.44	'AM Mia	Net Change -371.00 0.00	Print
Levy 12 SDX Tax Net Char (no SDX Applicab Net Char	r to Correction 2.32000 Dollars Comment: nge in Assesse influence)	Gen Tax SDX \$ ed Value Fax Dollars	7,227.16 96.72 7.130.44	 	CLE Tax Aff Levy SDX Ta REASUF .033	ter Correction 122.32000 ax Dollars RER SECTION (S Type of Correction Correc	Gen Tax SDX \$ Summary) etion Abate de TP # 14397	6,856.16 96.72 6,759.44 YRNA TRUST	'AM Mia	Net Change -371.00 0.00	Print

By order of the Board of County Commissioners of (Per K.S.A. 79-1475, 79-1701, 79-1701a, and 79-1702)	Finney County	, Kansas.	(Date)
Approved by Commission:			
Attest by County Clerk:			

TAX ROLL CORRECTION - REAL ESTATE AAELT014

CAMA# 273-05-0-30-03-005-00-0-00

Printed by / Date Time mchairez 2/26/2024 10:57:23AM

Taxpayer TMRE00002

1509 SUNDANCE CIR

System Control #

2024000081 Tax Year 2023

TM RENTALS LLC

User Control#

2024000081 Tract #

Type of Correction Abate

GARDEN CITY, KS 67846-7354

Tax Unit 2 **GARDEN CITY DD2** Quick Ref. R6455

Parcel <u>2730503003005000</u>

USD <u>USD 457</u> STONE ADDITION---403, S05, T24, R32W, BLOCK 02, PT LOT 10 DESC AS BEG AT THE NE COR LOT 10 TH S 125.92 TH NW 137.8 TH

NE 25 TH E 85 TO POB

						Property Lo	ocation 280	08 Eldorado PL	- Gard	en City, KS 67846	
				AF	PPRAI	SER SECTION (Value	ue) <u>Feb</u>	15 2024 4:37P	M Sond	lra Kendall Approved	
Арр	praised Prior	to Correction:		,	Appra	ised After Correction	on:				
CL	Land	Imp	Total		CL	Land	Imp	Total		Net Change	
RU	6,200	143,150	149,350		RU	6,200	134,320	140,520	Ι_	-8,830	
Total	6,200	143,150	149,350	1	Total	6,200	134,320	140,520	Ι_	-8,830	
Asse	essed Prior to	Correction:		Δ	Assess	sed After Correction	ո։				
CL	Land	Imp	Total	(CL	Land	lmp	Total		Net Change	
RU	713	16,462	17,175	R	RU	713	15,447	16,160	I	-1,015	
Total	713	16,462	17,175	Т	Total	713	15,447	16,160	1	-1,015	
SDX			4,836	S	SDX			4,836	SDX	0	
	Comment:	- 2023 PAYMENT U	JNDER PROTE	<u>ST</u>			•				
					CLE	ERK SECTION (Tax)	<u>Feb</u>	26 2024 10:57	'AM Mia	Chairez Order to Print	
Tax Prior	to Correction				Tax Af	fter Correction			Net Change		
Levy 161	.55100	Gen Tax	<u>2,774.64</u>		Levy	<u>161.55100</u> G	en Tax	<u>2,610.66</u>	1	<u>-163.98</u>	
		SDX \$	<u>96.72</u>				SDX \$	96.72		0.00	
SDX Tax [Dollars		<u>2,677.92</u>	;	SDX T	ax Dollars		<u>2,513.94</u>		<u>-163.98</u>	
	Comment:			'					'		
				TRI	EASU	RER SECTION (Sur	nmary)				
Net Chang	ge in Assesse	d Value		<u>-1,0</u>	<u>15</u>	Type of Correction					
(no SDX i	•					Correction Code	<u>TP</u>				
• •	e Mill Levy		<u>161</u>	1.5510	<u>00</u>	Tax Statement #	<u>15260</u>				
	ge in Levied T		:	-163.9	<u>98</u>	Owner TMRE000					
Net Chang	ge in SDX Exe	emption		<u>0.</u>	00	<u>TM RENT</u> 1509 SUN	<u>ALS LLC</u> NDANCE CIR	?			
Net Chan	ge in Total Tax	c Dollars	:	-163.9	<u>98</u>		CITY, KS 67	_			
Refund Ar	mount			<u>0.</u>	<u>00</u>						
	Comment:										
·											

By order of the Board of County Commissioners of (Per K.S.A. 79-1475, 79-1701, 79-1701a, and 79-1702)	Finney County	, Kansas.	(Date)
Approved by Commission:			
Attest by County Clerk:			

TAX ROLL CORRECTION - REAL ESTATE AAELT014

Printed by / Date Time mchairez 2/26/2024 10:57:23AM

Taxpayer LAND00024

LANDMARK NATIONAL BANK C/O LERETA LLC 901 CORPORATE CENTER DR POMONA, CA 91768-2642

 System Control #
 2024000082

 User Control #
 2024000082

 CAMA #
 273-07-0-10-14-001-00-0-01

 Tax Year
 2023

 Tract #
 0 02988 0000(

 Type of Correction
 Abate

 Quick Ref.
 R7453

 Tax Unit
 1
 GARDEN CITY

 Parcel
 2730701014001000

EMERSON & EALES ADDITION---087, S07, T24, R32W, BLOCK 16, N 100' OF E 129.25'

LOT A

USD <u>USD 457</u>

			<u> </u>	<u> 437</u>	Property L	ocation 232	21 N 3rd ST - 0	Garden (City, KS 67846
				APPRA	ISER SECTION (Va	ilue) <u>Feb</u>	15 2024 4:46P	M Sond	Ira Kendall Approved
A	Appraised Prior	to Correction:		Appra	aised After Correct	ion:			
CL	Land	Imp	Total	CL	Land	Imp	Total		Net Change
RU .	19,800	361,580	381,380	RU	19,800	356,640	376,440	_	-4,940
Γotal	19,800	361,580	381,380	Total	19,800	356,640	376,440	Ι _	-4,940
As	sessed Prior to	Correction:		Asses	sed After Correction	on:			
CL	Land	Imp	Total	CL	Land	lmp	Total		Net Change
RU .	2,277	41,582	43,859	RU	2,277	41,014	43,291		-568
Γotal	2,277	41,582	43,859	Total	2,277	41,014	43,291		-568
SDX		_	4,836	SDX		_	4,836	SDX	0
	Comment:	2023 PAYMENT L	JNDER PROTES	<u>ST</u>					
				CL	ERK SECTION (Tax	() <u>Feb</u>	26 2024 10:57	'AM Mia	Chairez Order to Prin
Tax Pri	or to Correction	ı		Tax A	After Correction				Net Change
.evy <u>1</u>	60.03300	Gen Tax	<u>7,018.90</u>			Gen Tax	6,928.00	I	<u>-90.90</u>
		SDX \$	<u>96.72</u>			SDX \$	<u>96.72</u>		0.00
SDX Ta	x Dollars		6,922.18	SDX	Tax Dollars		<u>6,831.28</u>		<u>-90.90</u>
	Comment:								
				TREASU	JRER SECTION (S	ımmary)			
Net Cha	ange in Assesse	ed Value		<u>-568</u>	Type of Correct				
	K influence)				Correction Cod				
	ble Mill Levy		<u>160.</u>	03300	Tax Statement #				
	ange in Levied 1			<u>-90.90</u>	Owner BRIBIO		M & BLANCA E	3	
	ange in SDX Exe			0.00	2321 N		IVI & DLAINGA E	_	
let Cha	ange in Total Ta	x Dollars		<u>-90.90</u>		N CITY, KS 67	846-3110		
efund	Amount			0.00					
	Comment:								

By order of the Board of County Commissioners of	Finney County	, Kansas.	
(Per K.S.A. 79-1475, 79-1701, 79-1701a, and 79-1702)			(Date)
Approved by Commission:			
Attest by County Clerk:			

TAX ROLL CORRECTION - REAL ESTATE AAELT014

Printed by / Date Time mchairez 2/26/2024 10:57:23AM

Taxpayer GOLD00051

GOLDEN PLAINS CREDIT UNION

PO BOX 459

GARDEN CITY, KS 67846-0459

System Control # 2024000083 User Control# 2024000083

CAMA# <u>273-07-0-30-15-033-00-0-00</u>

*** NRP ***

Tax Unit 1 **GARDEN CITY**

Parcel <u>2730703015033000</u>

Tax Year 2023

Tract #

Type of Correction Abate

Quick Ref. R8150

HOWERTON REPLAT OUTLOTS 2 & 3---177. S07, T24, R32W, BLOCK 03, LOT 6 LESS

ALLEY ON N/S

			USD USD	457			ALLLIO	IN IN/O	
					Proper	ty Location 60	9 Jenny AVE -	Garden	City, KS 67846
				APP	RAISER SECTION	(Value) Feb	15 2024 4:50P	M Sond	ra Kendall Approved
Δ	ppraised Prior	to Correction:		Αp	praised After Cori	ection:			
CL	Land	lmp	Total	C	L Land	Imp	Total		Net Change
RU	17,050	190,410	207,460	RI	J 17,050	183,650	200,700	I _	-6,760
Гotal .	17,050	190,410	207,460	To	17,050	183,650	200,700	Ι _	-6,760
As	sessed Prior to	Correction:		As	sessed After Corre	ection:			
CL	Land	Imp	Total	CL	_ Land	lmp	Total		Net Change
₹U	1,961	21,897	23,858	l RU	1,961	21,120	23,081		-777
Total	1,961	21,897	23,858	Tot	tal1,961	21,120	23,081	1	-777
SDX			4,836	SD	X		4,836	SDX	0
	Comment:	2023 PAYMENT U	JNDER PROTES	<u>ST</u>					
					CLERK SECTION	(Tax) <u>Fet</u>	26 2024 10:57	AM Mia	Chairez Order to Print
Tax Pric	or to Correction	า		Та	x After Correction				Net Change
Levy 1	<u>60.03300</u>	Gen Tax	3,818.08		evy <u>160.03300</u>	Gen Tax	3,693.72	I	<u>-124.36</u>
		SDX \$	<u>96.72</u>	į		SDX \$	96.72	į	0.00
SDX Ta	x Dollars		3,721.36	l I SI	OX Tax Dollars		3,597.00	 	<u>-124.36</u>
	Comment:			'				'	
				TRE	ASURER SECTION	(Summary)			
	inge in Assess	ed Value		<u>-777</u>		ection Abate			
•	(influence)		400	00000	Correction C				
	ble Mill Levy	Tay Dellers		.03300					
	inge in Levied		<u>=</u>	124.36	MOL	<u>INA ANTHONY</u>			
	inge in SDX Ex			0.00	609	JENNY AVE			
	inge in Total Ta	IX DOIIARS	=	124.36	GAR	DEN CITY, KS 67	7846-4261		
Ketund	Amount			0.00	1				
	Comment:								

By order of the Board of County Commissioners of	Finney County	, Kansas.	
(Per K.S.A. 79-1475, 79-1701, 79-1701a, and 79-1702)			(Date)
Approved by Commission:			
Attest by County Clerk:			

TAX ROLL CORRECTION - REAL ESTATE AAELT014

Printed by / Date Time mchairez 2/26/2024 10:57:23AM

Taxpayer GRIF00020

System Control #

<u>2024000084</u>

Tax Year 2023
Tract # 0 047

GRIFFIN KAREN L

User Control # 2024000084 CAMA # 273-08-0-20-05-035-00-0-01 **Tract #** 0 04779 0000(**Type of Correction** Abate

2431 N BELMONT PL

GARDEN CITY, KS 67846-3305

Tax Unit 1 GARDEN CITY

Quick Ref. R9026

Parcel 2730802005035000

BRIAR HILL ADDITION---027, S08, T24, R32W, BLOCK 03, W 15` LOT 31 & ALL LOT 32

			Parcel 273 USD USI			,0000				
Check Pa	ayable to: GRI	FFIN KAREN L				Propert	y Location 243	31 N Belmont P	PL - Gar	den City, KS 67846
				-	PPRAI	SER SECTION	Value) Feb	15 2024 4:55P	M Sond	ra Kendall Approved
Ар	praised Prior t	o Correction:			Appra	ised After Corre	ection:			
CL	Land	lmp	Total		CL	Land	lmp	Total		Net Change
RU _	24,960	263,990	288,950		RU	24,960	252,300	277,260	I _	-11,690
Гotal	24,960	263,990	288,950		Total	24,960	252,300	277,260	I _	-11,690
Asse	essed Prior to	Correction:			Assess	sed After Correc	ction:			
CL	Land	lmp	Total		CL	Land	Imp	Total		Net Change
RU _	2,870	30,359	33,229		RU	2,870	29,015	31,885		-1,344
Total	2,870	30,359	33,229	1	Total	2,870	29,015	31,885		-1,344
SDX			4,836		SDX			4,836	SDX	0
	Comment:	- 2023 PAYMENT U	JNDER PROTE	<u>ST</u>			_			
					CLE	ERK SECTION (Гах) <u>Feb</u>	26 2024 10:57	'AM Mia	Chairez Order to Prin
Tax Prior	to Correction				Tax A	fter Correction				Net Change
Levy 160	0.03300	Gen Tax	<u>5,317.74</u>		Levy	160.03300	Gen Tax	<u>5,102.66</u>	I	<u>-215.08</u>
		SDX \$	<u>96.72</u>				SDX \$	<u>96.72</u>		0.00
SDX Tax	Dollars		<u>5,221.02</u>		SDX T	ax Dollars		5,005.94	 	<u>-215.08</u>
	Comment:			•					•	
				TI	REASU	RER SECTION	(Summary)			
	ige in Assesse	d Value		<u>-1,</u>	<u>344</u>	Type of Corre				
•	influence) le Mill Levy		160	0.03	300	Correction Correction				
Applicabl						• 0015				
	ge in Levied T	ax Dollars	<u>:</u>	-215	5.08	Owner GRIF	<u> </u>			
Net Chan	ge in Levied T ge in SDX Exe		:		5.08 0.00	GRIF	FIN KAREN L			
Net Chan Net Chan	_	mption		<u>(</u>		<u>GRIF</u> 2431		846 3305		

By order of the Board of County Commissioners of	Finney County	, Kansas.	
(Per K.S.A. 79-1475, 79-1701, 79-1701a, and 79-1702)			(Date)
Approved by Commission:			
Attest by County Clerk:			

TAX ROLL CORRECTION - REAL ESTATE AAELT014

CAMA# <u>271-11-0-00-01-002-05-0-00</u>

User Control#

Printed by / Date Time mchairez 2/26/2024 10:57:23AM

Taxpayer GRAN00013

GRANT COUNTY BANK %JOI UMBERGER PO BOX 389

Attest by County Clerk:

Tax Unit 90 GC 457 ULYSSES, KS 67880-0389

Parcel <u>2711100001002050</u>

System Control # 2024000085 Tax Year 2023

2024000085

Tract #

Type of Correction Abate

Quick Ref. R307139

EQUINE RANCHES 1ST ADDITION---724, S11, T24, R32W, BLOCK 01, Lot 05, ACRES 4.34,

LESS RD/RW

			USD US	D 4	<u>57</u>			<u>LLOO ILL</u>	2/1 XVV	
						Property	Location 21	75 CC Rider RI	D - Gard	den City, KS 67846
					APPRAI	SER SECTION (Value) <u>Feb</u>	15 2024 4:58F	PM Sond	ra Kendall Approved
	Appraised Prio	r to Correction:			Appra	ised After Corre	ction:			
CL	Land	Imp	Total		CL	Land	lmp	Total		Net Change
RR	26,700	467,930	494,630		RR	26,700	372,270	398,970	Ι _	-95,660
Гotal	26,700	467,930	494,630	1	Total	26,700	372,270	398,970	1 _	-95,660
Α	Appraised Prior to Correction:			sed After Correc	tion:					
CL	Land	Imp	Total		CL	Land	Imp	Total		Net Change
RR	3,071	53,812	56,883	1	RR	3,071	42,811	45,882	1	-11,001
Total	3,071	53,812	56,883		Total	3,071	42,811	45,882	1	-11,001
SDX			4,836		SDX			4,836	SDX	0
	Comment:	2023 PAYMENT U	JNDER PROTE	ST						
					CLI	ERK SECTION (T	ax) <u>Feb</u>	26 2024 10:57	7AM Mia	Chairez Order to Print
Tax Pr	ior to Correctio	n			Tax A	fter Correction				Net Change
_evy	122.32000	Gen Tax	<u>6,957.94</u>	ı		122.32000	Gen Tax	<u>5,612.30</u>	1	<u>-1,345.64</u>
		SDX \$	<u>96.72</u>	į			SDX \$	<u>96.72</u>	į	0.00
SDX Ta	ax Dollars		6,861.22		SDX 1	Tax Dollars	•••	<u>5,515.58</u>		<u>-1,345.64</u>
	Comment:			•					1	
				Т	REASU	RER SECTION (Summary)			
Net Ch	ange in Assess	sed Value		<u>-11</u>	<u>,001</u>	Type of Correct	ction Abate			
						Correction Co				
	-					Tax Statement				
	-		<u>-1</u>			Owner CLAR	<u>00139</u> K CHARLES R (& MAR\/A I		
	•	•					C RIDER RD	~ .vii (1 (√/		
	•	ax Dollars	<u>-1</u>				EN CITY, KS 67	<u> 7846-6416</u>		
ketund	amount				<u>U.UU</u>					
	Comment:									
		rd of County Com 79-1701, 79-1701 ะ			Finney C	County		, Kans	as	(Date)
•			.,							(20.0)
Appr	oved by Comm	ission:								

TAX ROLL CORRECTION - REAL ESTATE AAELT014

Printed by / Date Time mchairez 2/26/2024 10:57:23AM

Taxpayer ALGR00006

ALGRIM TYLER & JESSICA ADRIANNA

 System Control #
 2024000086

 User Control #
 2024000086

 CAMA #
 208-27-0-00-00-002-00-0-01

 Tax Year
 2023

 Tract #
 2 03279

 Type of Correction
 Abate

2714 N HENDERSON DR GARDEN CITY, KS 67846-3628

Comment:

Tax Unit <u>15</u> <u>G 457 PWD</u>

Quick Ref. R2176 W 1/2, S27, T23, R30W, ACRES 480.26, & SE4

Parcel <u>2082700000002000</u>

USD <u>USD 457</u>

										1/0 070 10	
Check P	ayable to: Al	_GRIM TYLER & JE	SSICA ADRIAI	NNA	<u>\</u>	Property L	ocation N C	Clifton RD - Ga	arden Cit	ty, KS 67846	
				-	APPRAIS	SER SECTION (Va	ilue) <u>Feb</u>	15 2024 5:02F	M Sond	ra Kendall Approv	ved
Ap	ppraised Prior	r to Correction:			Apprais	sed After Correct	ion:				
CL	Land	Imp	Total	1	CL	Land	Imp	Total	1	Net Change	
AR _	22,040	113,390	135,430		AR	8,840	113,390	122,230	Ι _	-13,200	
Total _	22,040	113,390	135,430	1	Total	8,840	113,390	122,230	Ι_	-13,200	
Ass	sessed Prior t	o Correction:			Assesse	ed After Correction	on:				
CL	Land	Imp	Total		CL	Land	lmp	Total	1	Net Change	
AR _	6,612	28,348	34,960	I	AR _	2,652	28,348	31,000	I	-3,960	
Total	6,612	28,348	34,960		Total	2,652	28,348	31,000	I	-3,960	
SDX			0		SDX			0	SDX	0	
SDX	Comment:	 2023 PAYMENT U		1	SDX		-	0	SDX	0	
SDX	Comment:	2023 PAYMENT U		1		RK SECTION (Ta)	- () <u>Feb</u>		'	0 Chairez Order to	Print
	Comment:			1	CLEI	,	k) <u>Feb</u>		'		<u>Print</u>
Γax Prio				1	CLEI	er Correction	k) <u>Feb</u> Gen Tax		'	Chairez Order to	Print
Гах Prio	r to Correctio	n	NDER PROTE	1	CLEI	er Correction	,	26 2024 10:57	'	Chairez Order to	Print
Levy <u>12</u>	r to Correctio	n Gen Tax SDX \$	NDER PROTE 4.380.70	1	CLEI Tax Aft Levy	er Correction	Gen Tax	26 2024 10:57 3.884.50	'	Chairez Order to Net Change -496.20	Print
Tax Prior Levy <u>12</u>	r to Correctio 25.30600	n Gen Tax SDX \$	4.380.70 0.00	1	CLEI Tax Aft Levy	er Correction 125.30600	Gen Tax	26 2024 10:57 3,884.50 0.00	'	Chairez Order to Net Change -496.20 0.00	Print
Tax Prior Levy <u>12</u>	r to Correctio 25.30600	n Gen Tax SDX \$	4.380.70 0.00	 	CLEI Tax Aft Levy SDX Ta	er Correction 125.30600	Gen Tax SDX \$	26 2024 10:57 3,884.50 0.00	'	Chairez Order to Net Change -496.20 0.00	Print
Tax Prior Levy 12 SDX Tax	r to Correction 25.30600 Comment:	n Gen Tax SDX \$	4.380.70 0.00	 	CLEI Tax Aft Levy SDX Ta	er Correction 125.30600 EX Dollars	Gen Tax SDX \$	26 2024 10:57 3,884.50 0.00	'	Chairez Order to Net Change -496.20 0.00	Print
Tax Prior Levy 12 SDX Tax Net Char (no SDX	c Dollars Comment: nge in Assess	n Gen Tax SDX \$	4,380.70 0.00 4,380.70	 	CLEI Tax Aft Levy SDX Ta	er Correction 125.30600 ax Dollars RER SECTION (So Type of Correct Correction Cod	Gen Tax SDX \$ ummary) ion Abate e TP	26 2024 10:57 3,884.50 0.00	'	Chairez Order to Net Change -496.20 0.00	Print
Tax Prior Levy 12 SDX Tax Net Char Ino SDX	c Dollars Comment: nge in Assess influence) ble Mill Levy	n Gen Tax SDX \$ 	4.380.70 0.00 4.380.70	 	CLEI Tax Aft Levy SDX Ta REASUR 960	er Correction 125.30600 EX Dollars RER SECTION (So Type of Correct Correction Cod Tax Statement #	Gen Tax SDX \$ ummary) ion Abate e TP # 9243	26 2024 10:57 3,884.50 0.00	'	Chairez Order to Net Change -496.20 0.00	Print
Tax Prior Levy 12 SDX Tax Net Char (no SDX Applicab	c Dollars Comment: nge in Assess influence) ble Mill Levy nge in Levied	n Gen Tax SDX \$	4.380.70 0.00 4.380.70	 	CLEI Tax Aft Levy SDX Ta REASUR 960 600 6.20	er Correction 125.30600 EX Dollars RER SECTION (So Type of Correct Correction Cod Tax Statement # Owner ALGROO	Gen Tax SDX \$ ummary) ion Abate e TP # 9243	26 2024 10:57 3,884.50 0.00 3,884.50	'AM Mia	Chairez Order to Net Change -496.20 0.00	Print
Tax Prior Levy 12 SDX Tax Net Char (no SDX Applicab Net Char	c Dollars Comment: nge in Assess influence) ble Mill Levy nge in Levied	n Gen Tax SDX \$	4.380.70 0.00 4.380.70	 	CLEI Tax Aft Levy SDX Ta REASUR 960	er Correction 125.30600 EX Dollars RER SECTION (So Type of Correct Correction Cod Tax Statement # Owner ALGROO ALGRIM	Gen Tax SDX \$ Jummary) Jon Abate F 1P F 9243 J0006	26 2024 10:57 3,884.50 0.00 3,884.50	'AM Mia	Chairez Order to Net Change -496.20 0.00	Print
Tax Prior Levy 12 SDX Tax Net Char (no SDX Applicab Net Char	c Dollars Comment: nge in Assess influence) ble Mill Levy nge in Levied	n Gen Tax SDX \$	4.380.70 0.00 4.380.70	 	CLEI Tax Aft Levy SDX Ta REASUR 960 600 6.20 0.00	er Correction 125.30600 EX Dollars RER SECTION (So Type of Correct Correction Cod Tax Statement # Owner ALGRIM 2714 N	Gen Tax SDX \$ ummary) ion Abate e TP # 9243	26 2024 10:57 3.884.50 0.00 3.884.50 SSICA ADRIAN	'AM Mia	Chairez Order to Net Change -496.20 0.00	Print

By order of the Board of County Commissioners of (Per K.S.A. 79-1475, 79-1701, 79-1701a, and 79-1702)	Finney County	, Kansas.	(Date)
Approved by Commission:			
Attest by County Clerk:			

TAX ROLL CORRECTION - REAL ESTATE AAELT014

Printed by / Date Time mchairez 2/26/2024 10:57:23AM

Taxpayer WHAR00012

System Control #

2024000088

Tax Year <u>2023</u>

WHARTON'S LIMITED LLC

User Control # <u>2024000088</u> CAMA # <u>274-18-0-20-02-002-00-0-01</u> **Tract #** 0 01058 0000(**Type of Correction** Abate

906 N 10TH ST

GARDEN CITY, KS 67846-5208

Tax Unit 1 GARDEN CITY

Quick Ref. R11362 JONES ADDITION---205, S18, T24, R32W,

Parcel <u>2741802002002000</u>

BLOCK 20, Lot 27 - 28

USD <u>USD 457</u>

Check I	Payable to: W	'HARTON'S LIMITE	DLLC			Property L	ocation 310) W Kansas A\	/E - Gar	den City, KS 67846	
					APPRAI	SER SECTION (Va	lue) <u>Feb</u>	16 2024 8:58	AM Sond	ra Kendall Approved	
Δ	Appraised Prio	r to Correction:			Appra	ised After Correcti	on:				
CL	Land	Imp	Total	-	CL	Land	lmp	Total		Net Change	
CU .	23,520	46,760	70,280	-	CU	23,520	35,110	58,630	I _	-11,650	
Total	23,520	46,760	70,280	1	Total	23,520	35,110	58,630	I _	-11,650	
As	sessed Prior t	o Correction:			Asses	sed After Correction	n:				
CL	Land	Imp	Total	Ι	CL	Land	Imp	Total		Net Change	
CU	5,880	11,690	17,570	ĺ	CU	5,880	8,778	14,658	1	-2,912	
Total	5,880	11,690	17,570	Ì	Total	5,880	8,778	14,658	Ī	-2,912	
SDX			0	ı	SDX			0	SDX	0	
	Comment:	2023 PAYMENT U	JNDER PROTE	ST			-				
					CLI	ERK SECTION (Tax	:) <u>Feb</u>	26 2024 10:57	7AM Mia	Chairez Order to Prir	<u>nt</u>
Tax Pric	or to Correctio	n			Tax A	fter Correction				Net Change	
Levy 1	60.03300	Gen Tax	<u>2,811.78</u>	Ι			Gen Tax	2,345.76		<u>-466.02</u>	
		SDX \$	0.00	ļ			SDX \$	0.00		0.00	
SDX Ta	x Dollars		<u>2,811.78</u>		SDX 1	Tax Dollars		<u>2,345.76</u>		<u>-466.02</u>	
	Comment:			•					•		
				T	REASU	RER SECTION (Su	ımmary)				
Net Cha	ange in Assess	sed Value		<u>-2</u>	<u>,912</u>	Type of Correcti	on Abate				
(no SD)	K influence)					Correction Code	<u>TP</u>				
Applica	ble Mill Levy		<u>16</u>	0.0	<u>3300</u>	Tax Statement #	<u>10754</u>				
Net Cha	ange in Levied	Tax Dollars		<u>-46</u>	6.02	Owner WHAR0					
Net Cha	ange in SDX Ex	xemption			0.00		ON'S LIMITED	LLC			
Net Cha	ange in Total T	ax Dollars		<u>-46</u>	6.02	906 N 10	<u>) 1 H S I</u> N CITY, KS 67	846-5208			
Pafund	Amount			16	6 02	GARDEI	N OH 1, NO 01	040-0200			

Comment:

Refund Amount

by order of the board of County Commissioners of	Finney County	, Kansas	
(Per K.S.A. 79-1475, 79-1701, 79-1701a, and 79-1702)			(Date)
Approved by Commission:			
Attest by County Clerk:			

466.02

TAX ROLL CORRECTION - REAL ESTATE AAELT014

Printed by / Date Time mchairez 2/26/2024 10:57:23AM

Taxpayer WHAR00012

System Control #

<u>2024000089</u> Tax Year <u>2023</u>

WHARTON'S LIMITED LLC

User Control # 2024000089

Tract # 0 00211 00000 **Type of Correction** Abate

906 N 10TH ST

CAMA # 274-18-0-40-20-001-00-0-01

Quick Ref. R12089

GARDEN CITY, KS 67846-5208

 Tax Unit
 1
 GARDEN CITY

 Parcel
 2741804020001000

<u>ORIGINAL PLAT SUB OF BLK 22---310, S18, T24, R32W, BLOCK 22, Lot E - F, & E2 LOT D</u>

USD <u>USD 457</u>

	RTON'S LIMITE	<u>D LLC</u>		Property I	ocation 209	9 N 7th ST - Ga	arden Ci	ty, KS 67846	
			APPRAI	SER SECTION (Va	lue) <u>Feb</u>	16 2024 9:02A	M Sondi	ra Kendall Approv	<u>ed</u>
Appraised Prior to	Correction:		Apprai	ised After Correct	ion:				
CL Land	Imp	Total	CL	Land	Imp	Total		Net Change	
CU 10,520	156,510	167,030	l cn	10,520	146,950	157,470	Ι _	-9,560	
Total 10,520	156,510	167,030	Total	10,520	146,950	157,470	Ι _	-9,560	
Assessed Prior to Co	orrection:		Assess	sed After Correction	on:				
CL Land	lmp	Total	CL	Land	lmp	Total	1	Net Change	
CU 2,630	39,128	41,758	CU	2,630	36,738	39,368	Ī	-2,390	
Total 2,630	39,128	41,758	Total	2,630	36,738	39,368	i i	-2,390	
SDX	_	0	SDX		_	0	SDX	0	
Comment: 202	23 PAYMENT U	NDER PROTE	ST						
			CLE	RK SECTION (Tax	() <u>Feb</u>	26 2024 10:57	AM Mia	Chairez Order to	Print
Tax Prior to Correction			Tax Af	ter Correction				Net Change	
Levy <u>160.03300</u>	Gen Tax	<u>6,682.66</u>	Levy	160.03300	Gen Tax	6,300.18	1	<u>-382.48</u>	
	SDX \$	0.00			SDX \$	0.00	İ	0.00	
SDX Tax Dollars		<u>6,682.66</u>	SDX T	ax Dollars		6,300.18		<u>-382.48</u>	
Comment:			•				1		
			TREASU	RER SECTION (S	ımmary)				
Net Change in Assessed \(\) (no SDX influence)	Value	160	<u>-2,390</u>	Correction Cod	<u>TP</u>				
	Dollars								
-			<u>0.00</u>			LLC			
Net Change in Total Tax D			-382.48	906 N 1					
Refund Amount		:	382.48	GARDE	N CITY, KS 67	<u>846-5208</u>			
•	Dollars		Correction Code TP 160.03300 Tax Statement # 395 -382.48 Owner WHAR00012			DLLC			

by order of the board of County Commissioners of	Filliey County	, Nalisas	
(Per K.S.A. 79-1475, 79-1701, 79-1701a, and 79-1702)			(Date)
Approved by Commission:			
Attest by County Clerk:			

TAX ROLL CORRECTION - REAL ESTATE AAELT014

Printed by / Date Time mchairez 2/26/2024 10:57:23AM

Taxpayer AMER00085

System Control #

2024000090

AMERICAN IMPLEMENT INC

User Control# 2024000090 **CAMA#** <u>272-09-0-20-01-001-05-0-00</u> **Tax Year** 2023

Tract # 0 07400 00000 Type of Correction Abate

Quick Ref. R5820

Main and Palmer Family Dentistry Addition, S09, T24, R32W, BLOCK 01, Lot 01, ACRES 1.35

PO BOX 855

GARDEN CITY, KS 67846-0855

Tax Unit 2 **GARDEN CITY DD2**

Parcel <u>2720902001001050</u>

USD USD 457

			USD <u>US</u>	D 4	<u>·57</u>						
Check F	Payable to: AM	IERICAN IMPLEM	MENT INC			Property	Location 23	02 E Mary ST ·	- Gardeı	n City, KS 67846	
					APPRAI	SER SECTION (Value) <u>Feb</u>	16 2024 10:26	AM Son	dra Kendall Approved	<u></u>
Α	ppraised Prior	to Correction:			Appra	ised After Corre	ction:				
CL	Land	Imp	Total	١	CL	Land	lmp	Total	1	Net Change	
CU	166,430	1,066,350	1,232,780	1	CU	166,430	1,059,540	1,225,970	Ι _	-6,810	
Total	166,430	1,066,350	1,232,780		Total	166,430	1,059,540	1,225,970	Ι_	-6,810	
As	sessed Prior to	Correction:			Assess	sed After Correc	tion:				
CL	Land	Imp	Total		CL	Land	Imp	Total		Net Change	
CU _	41,608	266,588	308,196	Ι	CU	41,608	264,885	306,493	I	-1,703	
Total	41,608	266,588	308,196		Total	41,608	264,885	306,493	1	-1,703	
SDX			0	Ι	SDX			0	SDX	0	
	Comment:	2023 PAYMENT	UNDER PROTE	ST							
					CLE	ERK SECTION (T	'av) Fel	26 2024 10:57	ΔM Mia	Chairez Order to Pri	int
Tay Deia	or to Correction					·	ax) <u>1 Ck</u>	<u> </u>	AIVI IVIIA		<u>111.</u>
	61.55100	Gen Tax	49,789.38			fter Correction	O T	40 544 00		Net Change	
, _		00V A			Levy	<u>161.55100</u>	Gen Tax	49,514.26		<u>-275.12</u>	
		SDX \$	0.00	l			SDX \$	0.00	¦	0.00	
SDX Tax	Dollars		<u>49,789.38</u>	į	SDX 1	ax Dollars		<u>49,514.26</u>	i	<u>-275.12</u>	
	Comment:										
				T	REASU	RER SECTION (Summary)				
Net Cha	nge in Assesse	ed Value		<u>-1</u>	,703	Type of Correc	ction Abate				
•	(influence)					Correction Co					
	ble Mill Levy		<u>16</u>	1.5	<u>5100</u>	Tax Statement					
Net Cha	Change in Levied Tax Dollars			<u>-27</u>	5.12	Owner AMER	<u></u>				
Net Cha	nge in SDX Exe	emption			0.00		ICAN IMPLEME OX 855	<u>ENT INC</u>			
Net Cha	nge in Total Ta	x Dollars		<u>-27</u>	5.12	-	<u>DA 600</u> EN CITY, KS 67	7846-0855			
Refund	Amount			<u>27</u>	<u>′5.12</u>	<u> </u>	,				
	Comment:										

By order of the Board of County Commissioners of	Finney County	, Kansas.	
(Per K.S.A. 79-1475, 79-1701, 79-1701a, and 79-1702)			(Date)
Approved by Commission:			
Attest by County Clerk:			

TAX ROLL CORRECTION - REAL ESTATE AAELT014

Printed by / Date Time mchairez 2/26/2024 10:57:23AM

Taxpayer CJME00001

System Control #

2024000091

Tax Year 2023

Quick Ref. R3246

Tract #

CJM ENTERPRISES LLC

User Control # 2024000091 CAMA # 261-11-0-20-04-019-00-0-00

Type of Correction Abate

1810 AMIR CIR

GARDEN CITY, KS 67846-6922

Tax Unit 93 GC 457 DD1

Parcel <u>2611102004019000</u>

USD <u>USD 457</u>

<u>S11, T24, R33W, BEG 380.92` N OF SW COR OTTO HUND`S WEST LINK SUB TH W 290.4`</u>

TH N 115` TH E 290.4` TH S 115` TO POB

			<u>03D</u> <u>03</u> 1	<u>U 4</u> .	<u>57</u>	Property	Location 2	211 Menke ST	. Garde	en City, KS 67846
				_	APPRAI	SER SECTION (ndra Kendall Approved
Ap	praised Prio	to Correction:			Appra	ised After Corre	ction:			
CL .	Land	Imp	Total	1	CL	Land	lmp	Total	1	Net Change
CR _	16,400	284,990	301,390	İ	CR	16,400	270,070	286,470	İ	-14,920
Total	16,400	284,990	301,390		Total	16,400	270,070	286,470	1	-14,920
Ass	essed Prior t	o Correction:			Assess	sed After Correc	tion:			
CL	Land	lmp	Total	ı	CL	Land	lmp	Total	1	Net Change
CR _	4,100	71,248	75,348	İ	CR	4,100	67,518	71,618	İ	-3,730
Total	4,100	71,248	75,348		Total	4,100	67,518	71,618	İ	-3,730
SDX			0	ı	SDX			0	SDX	0
	Comment:	- 2023 PAYMENT U	INDER PROTE	ST					•	
						EDK SECTION (T	av) E	sh 26 2024 10:5	7 / 1 / 1 / 1	ia Chairez Order to Print
Tax Prior	r to Correction	n				ERK SECTION (T	ax) <u>- c</u>	50 20 2024 10.5	AIVI IVII	Net Change
Levy <u>12</u>		Gen Tax	9,421.14	ı		fter Correction 125.03500	Gen Tax	8,954.76	1	-466.38
		SDX \$	0.00	i	•		SDX \$	0.00	i	<u></u>
SDX Tax	Dollars		9,421.14	ļ	SDX 1	Tax Dollars		<u>8,954.76</u>		<u>-466.38</u>
	Comment:			ı					I	
				Т	REASU	RER SECTION (Summary)			
Net Char	nge in Assess	ed Value			,730	Type of Correct				
	influence)	ou ruido		<u>-U</u>	<u>,700</u>	Correction Co				
Applicab	le Mill Levy		<u>125</u>	5.03	<u>3500</u>	Tax Statement	# <u>6510</u>			
Net Char	nge in Levied	Tax Dollars		-46	6.38	Owner CJME				
Net Char	nge in SDX Ex	emption			0.00		NTERPRISES	S LLC		
Net Char	nge in Total Ta	ax Dollars	:	-46	6.38		<u>(MIR CIR</u> EN CITY, KS (67846-6922		
Refund A	Amount				0.00	SAILD	2.1 011 1, 110 1	51 5 10 GOLL		
	0									
	Comment:									

By order of the Board of County Commissioners of (Per K.S.A. 79-1475, 79-1701, 79-1701a, and 79-1702)	Finney County	, Kansas	(Date)
Approved by Commission:			
Attest by County Clerk:			

TAX ROLL CORRECTION - REAL ESTATE AAELT014

Printed by / Date Time mchairez 2/26/2024 10:57:23AM

Taxpayer CJME00001

CJM ENTERPRISES LLC

1810 AMIR CIR **GARDEN CITY, KS 67846-6922** System Control # 2024000092 User Control# 2024000092 **CAMA#** <u>272-04-0-00-01-009-03-0-00</u>

Tax Year 2023 Tract #

Type of Correction Abate Quick Ref. R5610

<u>SPANIER ADDITION---711, S04, T24, R32W, BLOCK 01, Lot 01 - 03, ACRES 3.63</u>

Parcel <u>2720400001009030</u> <u>USD 457</u> USD

Tax Unit <u>85</u> <u>GC 457 DD2</u>

		<u>03D</u>	<u>401</u>	Property l	Location 300	05 E Mary ST	- Garder	n City, KS 67846
			APPRA	ISER SECTION (V	alue) <u>Feb</u>	16 2024 11:02/	AM Sono	dra Kendall Approved
Appraised Prior	to Correction:		Appra	aised After Correc	tion:			
CL Land	Imp	Total	CL	Land	lmp	Total	1	Net Change
CR 439,870	1,291,280	1,731,150	CR	439,870	1,247,520	1,687,390	I _	-43,760
otal 439,870	1,291,280	1,731,150	Total	439,870	1,247,520	1,687,390	1	-43,760
Assessed Prior to	Correction:		Asses	sed After Correcti	on:		_	
CL Land	Imp	Total	CL	Land	Imp	Total	1	Net Change
CR 109,968	322,820	432,788	CR	109,968	311,880	421,848	1	-10,940
otal 109,968	322,820	432,788	Total	109,968	311,880	421,848	İ	-10,940
SDX		0	SDX			0	SDX	0
Comment:	2023 PAYMENT	UNDER PROTES	<u>T</u>		•			
			CLI	ERK SECTION (Ta	x) <u>Feb</u>	26 2024 10:57	'AM Mia	Chairez Order to Print
ax Prior to Correction			Tax A	fter Correction				Net Change
evy <u>123.83800</u>	Gen Tax	53,595.60	Levy	123.83800	Gen Tax	52,240.82	1	<u>-1,354.78</u>
	SDX \$	0.00			SDX \$	0.00		0.00
DX Tax Dollars		<u>53,595.60</u>	SDX	Tax Dollars		<u>52,240.82</u>	1	<u>-1,354.78</u>
Comment:		'					'	
			TREASU	IRER SECTION (S	ummary)			
let Change in Assesse	d Value	<u>-1</u>	10,940	Type of Correct				
no SDX influence)		100		Correction Cod				
Applicable Mill Levy	D. II		<u>83800</u>	Tax Statement : Owner CJME0				
let Change in Levied 1		<u>-1,3</u>	<u>354.78</u>		<u>JUU I</u> ITERPRISES I	LC		
let Change in SDX Exe			0.00		MIR CIR			
let Change in Total Ta	x Dollars	<u>-1,3</u>	354.78	GARDE	N CITY, KS 67	<u> 1846-6922</u>		
Refund Amount			0.00					
Comment:								

By order of the Board of County Commissioners of	Finney County	, Kansas.	
(Per K.S.A. 79-1475, 79-1701, 79-1701a, and 79-1702)			(Date)
Approved by Commission:			
Attest by County Clerk:			

Taxpayer WHAR00012

WHARTON'S LIMITED LLC

TAX ROLL CORRECTION - REAL ESTATE

Printed by / Date Time mchairez 2/26/2024 10:57:23AM

AAELT014

System Control #

2024000093

User Control # 2024000093 CAMA # 274-18-0-10-08-005-00-0-01 **Tax Year** 2023

Tract # 0 01544 0000(
Type of Correction Abate

Quick Ref. R11029

CTEEN 0

STEEN & LAGESSE W2 BLK 36 & E2 BLK 37,

S18, T24, R32W, Lot 8 - 10

<u>906 N 10TH ST</u>

Refund Amount

Comment:

GARDEN CITY, KS 67846-5208

Tax Unit 1 GARDEN CITY

Parcel <u>2741801008005000</u>

USD <u>USD 457</u>

. .	5		- 03D <u>00</u> 1	<u> </u>	<u>.57</u>			0.14/1/	. .	1 0" 100 070 40
Cneck	Record Payable to: W⊦	HARTON'S LIMITE	<u>-D LLC</u>			Property I	ocation 11	8 W Kansas AV	/E - Gar	den City, KS 67846
					APPRAIS	SER SECTION (Va	ilue) <u>Feb</u>	16 2024 11:20/	AM Sono	Ira Kendall Approved
	Appraised Prior	to Correction:			Apprai	sed After Correct	ion:			
CL	Land	Imp	Total		CL	Land	lmp	Total		Net Change
CU	30,280	128,860	159,140		CU	30,280	112,300	142,580	_	-16,560
Total	30,280	128,860	159,140		Total	30,280	112,300	142,580	Ι _	-16,560
	Assessed Prior to	Correction:			Assess	sed After Correction	on:			
CL	Land	Imp	Total		CL	Land	Imp	Total		Net Change
CU	7,570	32,215	39,785	ı	CU	7,570	28,075	35,645	1	-4,140
Total	7,570	32,215	39,785		Total	7,570	28,075	35,645	Ī	-4,140
SDX			0	ı	SDX			0	SDX	0
	Comment:	- 2023 PAYMENT U	JNDER PROTE	ST						
					CLE	RK SECTION (Tax	() <u>Fel</u>	b 26 2024 10:57	7AM Mia	Chairez Order to Print
	rior to Correction	Gen Tax	6,366.92			ter Correction				Net Change
Levy	160.03300			ļ	Levy	160.03300	Gen Tax	<u>5,704.38</u>		<u>-662.54</u>
		SDX \$	0.00				SDX \$	<u>0.00</u>		0.00
SDX 1	Tax Dollars		<u>6,366.92</u>	i	SDX T	ax Dollars		<u>5,704.38</u>		<u>-662.54</u>
	Comment:									
				1	REASU	RER SECTION (S	ımmary)			
Net C	hange in Assesse	ed Value		<u>-4</u>	<u>,140</u>	Type of Correct	ion <u>Abate</u>			
•	DX influence)					Correction Cod				
Applic	cable Mill Levy		<u>160</u>	0.0	<u>3300</u>	Tax Statement #	<u>1151</u>			
Net C	hange in Levied 1	Tax Dollars	:	-66	<u> 2.54</u>	Owner WHARO				
Net C	hange in SDX Exe	emption			0.00	<u>WHART</u> 906 N 1	<u>ON'S LIMITE</u> OTH ST	<u>D LLC</u>		
Net C	hange in Total Ta	x Dollars	:	<u>-66</u>	<u> 2.54</u>	·	N CITY, KS 6	7846-520 <u>8</u>		
				~						

By order of the Board of County Commissioners of (Per K.S.A. 79-1475, 79-1701, 79-1701a, and 79-1702)

Approved by Commission:

Attest by County Clerk:

662.54

TAX ROLL CORRECTION - REAL ESTATE AAELT014

Printed by / Date Time mchairez 2/26/2024 10:57:23AM

Taxpayer RUSS00055

<u>RUSS00055</u>

 System Control #
 2024000094

 User Control #
 2024000094

CAMA# <u>275-15-0-00-07-002-04-0-01</u>

Tract # 1 00374 2200(
Type of Correction Abate

RUSSELL MICHAEL L & KYRA

2301 N ZIPPER ST GARDEN CITY, KS 67846-3681

Approved by Commission:

Attest by County Clerk:

Tax Unit 90 GC 457

 Quick Ref.
 R12540

 Airlinks Industrial Park Replat Lots 4, 10, & 16, S15, T24, R32W, Lot 22, ACRES 4.4

Tax Year 2023

Parcel 2751500007002040

				Α	PPRAISE	R SECTION (Va	lue) Feb 1	6 2024 11:30	AM Sond	dra Kendall Approved
Apprais	sed Prior to	Correction:			Appraise	d After Correct	ion:			
CL	Land	Imp	Total		CL	Land	lmp	Total		Net Change
R 14	47,300	90,510	237,810		CR	0	0	0	_	-237,810
R	0	0	0	1	RR	99,900	90,510	190,410	_	190,410
otal 14	47,300	90,510	237,810	1	Total	99,900	90,510	190,410	I _	-47,400
Assesse	d Prior to C	orrection:			Assessed	After Correction	on:			
L	Land	Imp	Total		CL	Land	lmp	Total		Net Change
٦	36,825	22,628	59,453	1	CR _	0	0	0	Ι	-59,453
R	0	0	0		RR _	11,489	10,409	21,898		21,898
otal	36,825	22,628	59,453	-	Total	11,489	10,409	21,898	Ι.,	-37,555
DX			0	:	SDX			4,836	SDX	4,836
Com	nment: 20	- 23 PAYMENT U	NDER PROTE	ST			_			
		Gen Tax	<u>7,272.30</u>			C SECTION (Tax Correction 22.32000	Gen Tax	<u>2,678.56</u>	<u> </u>	Chairez Order to Print Net Change -4.593.74
		Gen Tax SDX \$	7,272.30 0.00		Tax Afte	Correction	,		 	Net Change
evy <u>122.320</u>	000	SDX \$		 	Tax After Levy <u>1</u>	Correction	Gen Tax SDX \$	<u>2,678.56</u>	 	Net Change -4,593.74
evy <u>122.320</u>	000	SDX \$	0.00	 	Tax After Levy <u>1</u> SDX Tax	Correction 22.32000 (Gen Tax SDX \$	2,678.56 96.72	 	Net Change -4.593.74 96.72
evy 122.320 DX Tax Dolla Com	ars	SDX \$	0.00	 	Tax After Levy 1 SDX Tax REASURE	Correction 22.32000 Dollars	Gen Tax SDX \$	2,678.56 96.72	AMI MIIA	Net Change -4.593.74 96.72
DX Tax Dolla Com et Change in	arsnment:	SDX \$	0.00 7.272.30	 	Tax After Levy 1 SDX Tax REASURE	Correction 22.32000 Dollars	Gen Tax SDX \$ ummary)	2,678.56 96.72	AM MIA	Net Change -4.593.74 96.72
DX Tax Dolla Com et Change in to SDX influe	arsnment:	SDX \$	0.00 7,272.30	 	Tax After Levy 1 SDX Tax REASURE	Correction 22.32000 Dollars	Gen Tax SDX \$ Immary) on Abate a TP	2,678.56 96.72	AM MIA	Net Change -4.593.74 96.72
DX Tax Dolla Com et Change in so SDX influe	nment: Assessed ence)	SDX \$ Value	0.00 7,272.30 :	 	Tax After Levy 1. SDX Tax REASURE 555	Correction 22.32000 Dollars R SECTION (Surpress of Correction Code	Gen Tax SDX \$ Immary) Ion Abate Fig. 1586	2,678.56 96.72	AM MIA	Net Change -4.593.74 96.72
Com let Change in no SDX influe upplicable Millet Change in	n Assessed ence) II Levy	SDX \$ Value	0.00 7,272.30 :	TR-37,5	Tax After Levy 1. SDX Tax REASURE 555	Correction 22.32000 Dollars	Gen Tax SDX \$ Immary) on Abate 1586 1586 ILMICHAEL L	2.678.56 96.72 2.581.84	AM MIA	Net Change -4.593.74 96.72
ax Prior to Converse to Company t	nment: Assessed ence) Il Levy Levied Tax	SDX \$ Value c Dollars	0.00 7.272.30 : 122 -4	TR -37,5	Tax After Levy 1. SDX Tax SEASURE 555 - 000 - 74 - 72	Dollars	Gen Tax SDX \$ Immary) Ion Abate 1586 1055 L MICHAEL L 8	2.678.56 96.72 2.581.84	AM MIA	Net Change -4.593.74 96.72
Com let Change in no SDX influe spelicable Millet Change in let Change in let Change in let Change in let Change in	arsnment: n Assessed ence) II Levy n Levied Tax n SDX Exem	SDX \$ Value c Dollars	0.00 7,272.30 : : 122 -4	TR -37.55	Tax After Levy 1. SDX Tax REASURE	Dollars	Gen Tax SDX \$ Immary) on Abate 1586 1586 ILMICHAEL L	2.678.56 96.72 2.581.84	AM MIA	Net Change -4.593.74 96.72
EDX Tax Dolla Com Let Change in no SDX influe Applicable Millet Change in let Change in let Change in let Change in Refund Amou	arsnment: n Assessed ence) II Levy n Levied Tax n SDX Exem	SDX \$ Value c Dollars	0.00 7,272.30 : : 122 -4	TR -37,5	Tax After Levy 1. SDX Tax REASURE	Dollars	Gen Tax SDX \$ Immary) Ion Abate 1586 1055 L MICHAEL L 8	2.678.56 96.72 2.581.84	AMI MIIA	Net Change -4.593.74 96.72
EDX Tax Dolla Com Let Change in no SDX influe Applicable Millet Change in let Change in let Change in let Change in Refund Amou	ars nment: n Assessed ence) II Levy n Levied Tax n SDX Exem	SDX \$ Value c Dollars	0.00 7,272.30 : : 122 -4	TRR-37,5	Tax After Levy 1. SDX Tax REASURE	Dollars	Gen Tax SDX \$ Immary) Ion Abate 1586 1055 L MICHAEL L 8	2.678.56 96.72 2.581.84	AMI MIIA	Net Change -4.593.74 96.72
Levy 122.320 Com Let Change in no SDX influe Applicable Millet Change in let Change in let Change in let Change in let Change in Cefund Amou	ars nment: n Assessed ence) II Levy n Levied Tax n SDX Exem n Total Tax I	SDX \$ Value c Dollars	0.00 7.272.30	TR -37.5	Tax After Levy 1. SDX Tax REASURE	Dollars	Gen Tax SDX \$ Immary) Ion Abate 1586 1586 1055 L MICHAEL L S	2.678.56 96.72 2.581.84		Net Change -4.593.74 96.72

TAX ROLL CORRECTION - REAL ESTATE AAELT014

Printed by / Date Time mchairez 2/26/2024 10:57:23AM

Taxpayer JJCO00002

J & J CONSTRUCTION LLC

2033 E LABRADOR BLVD STE C GARDEN CITY, KS 67846-4076

 System Control #
 2024000095

 User Control #
 2024000095

 CAMA #
 273-08-0-20-10-032-01-0-01

Tax Year 2023
Tract # 0 05779 0100(
Type of Correction Abate
Quick Ref. R305890

Tax Unit 1 GARDEN CITY

Parcel <u>2730802010032010</u>

USD <u>USD 457</u>

Elmhurst Subdivision, S08, T24, R32W, Lot 02, ACRES 0.36

					Property Lo	ocation 130	07 Cloud CIR -	Garden	City, KS 67846
				APPRAI	ISER SECTION (Val	ue) <u>Feb</u>	16 2024 11:37A	M Sond	ra Kendall Approve
Ap	praised Prior	to Correction:		Appra	ised After Correction	on:			
CL	Land	Imp	Total	CL	Land	Imp	Total		Net Change
ou _	34,860	23,280	58,140	l on	34,860	12,800	47,660	I _	-10,480
otal	34,860	23,280	58,140	Total	34,860	12,800	47,660	I	-10,480
Ass	essed Prior to	o Correction:		Assess	sed After Correctio	n:			
CL	Land	Imp	Total	CL	Land	lmp	Total	I	Net Change
OU	10,458	6,984	17,442	OU	10,458	3,840	14,298	·	-3,144
Total	10,458	6,984	17,442	Total	10,458	3,840	14,298	 	-3,144
SDX —			0	SDX			0	SDX	0
	Comment:	2023 PAYMENT U	,,,,,,,,,,,,,,,,,,,,,,,,,,,,,,,,,,,,,,		ERK SECTION (Tax)) <u>Feb</u>	26 2024 10:57	AM Mia	Chairez Order to P
Tax Prior	to Correction	n		Tax A	fter Correction				Net Change
_evy <u>16</u>	0.03300	Gen Tax	<u>2,791.30</u>	Levy	<u>160.03300</u>	en Tax	<u>2,288.16</u>		<u>-503.14</u>
		SDX \$	0.00			SDX \$	0.00		0.00
3DX Tax	Dollars		<u>2,791.30</u>	SDX 1	Γax Dollars		<u>2,288.16</u>	 	<u>-503.14</u>
	Comment:							'	
				TREASU	RER SECTION (Su	mmary)			
	nge in Assess influence)	ed Value		<u>-3,144</u>	Type of Correction Code				
Applicab	le Mill Levy		<u>160.</u>	03300	Tax Statement #	<u>11942</u>			
Net Chan	ige in Levied	Tax Dollars	<u>-:</u>	503.14	Owner JJCO000				
let Chan	ige in SDX Ex	emption		0.00		<u>NSTRUCTIO</u> ABRADOR B			
Net Chan	nge in Total Ta	ax Dollars	=	<u>503.14</u>	<u></u>	I CITY, KS 67	-		
Refund A	Mount			0.00					
	Comment:								

By order of the Board of County Commissioners of	Finney County	, Kansas.	
(Per K.S.A. 79-1475, 79-1701, 79-1701a, and 79-1702)			(Date)
Approved by Commission:			
Attest by County Clerk:			

TAX ROLL CORRECTION - REAL ESTATE AAELT014

CAMA # 274-18-0-10-34-011-01-0-01

Printed by / Date Time

mchairez 2/26/2024 10:57:23AM

Taxpayer WHAR00008

System Control #

2024000096 Tax Year 2023 Tract #

WHARTON'S LTD LLC

User Control# 2024000096

Type of Correction Abate

906 N 10TH ST

Quick Ref. R311714

GARDEN CITY, KS 67846-5208

Tax Unit 1 **GARDEN CITY** Parcel <u>2741801034011010</u>

STEVENS 2ND ADDITION---392, S18, T24, R32W, BLOCK 39, TR BEG 319.2' NWLY NE COR BLK 30 TH SWLY 140' TH W 25.9' TH N

USD <u>USD 457</u> 106.4` TH NELY 103` TH SELY 100` TO POB

Check P	Payable to: W	HARTON'S LTD LL	<u>.C</u>		Property L	ocation 118	Stevens AVE	- Garde	n City, KS 67846	
				APPRAIS	ER SECTION (Va	alue) Feb 10	6 2024 11:51/	AM Sond	ra Kendall Approved	
А	ppraised Prior	r to Correction:		Apprais	ed After Correct	ion:				
CL	Land	Imp	Total	CL	Land	Imp	Total		Net Change	
CU	15,000	12,380	27,380	CU	15,000	4,130	19,130	I _	-8,250	
Total _	15,000	12,380	27,380	Total	15,000	4,130	19,130	Ι _	-8,250	
As	sessed Prior t	o Correction:		Assesse	d After Correction	on:				
CL	Land	Imp	Total	CL	Land	lmp	Total		Net Change	
CU	3,750	3,095	6,845	l ^{CU} _	3,750	1,033	4,783	1 .	-2,062	
Total	3,750	3,095	6,845	Total _	3,750	1,033	4,783	1	-2,062	
SDX			0	SDX			0	SDX	0	
	Comment:	2023 PAYMENT U	JNDER PROTES	<u>ST</u>		_		,		
				CLER	RK SECTION (Tax	v) Feb 2	26 2024 10·57	7AM Mia	Chairez Order to Pri	
Tax Prio	or to Correction	n			•	i) <u>1002</u>	10 Z0Z+ 10.01	7 (W) WIIG	Net Change	<u></u>
	60.03300	 Gen Tax	1,095.44		er Correction 160.03300	Gen Tax	765.44	1	-330.00	
		SDX \$	0.00			SDX \$	0.00	ļ	0.00	
SDX Tax	c Dollars		<u>1,095.44</u>	SDX Ta	x Dollars		<u>765.44</u>		<u>-330.00</u>	
	Comment:			ı				1		
				TREASUR	ER SECTION (S	ummary)				
Net Cha	nge in Assess	ed Value		<u>-2,062</u>	Type of Correct	ion Abate				
•	(influence)				Correction Cod	_				
Applical	ble Mill Levy		<u>160</u>	.03300	Tax Statement #	‡ <u>1064</u>				
Net Cha	nge in Levied	Tax Dollars	=	330.00	Owner WHAR0	8000				

Comment:

Refund Amount

Net Change in SDX Exemption

Net Change in Total Tax Dollars

By order of the Board of County Commissioners of	Finney County	, Kansas.	
(Per K.S.A. 79-1475, 79-1701, 79-1701a, and 79-1702)			(Date)
Approved by Commission:			
Attest by County Clerk:			

0.00

<u>-330.00</u>

330.00

WHARTON'S LTD LLC

GARDEN CITY, KS 67846-5208

906 N 10TH ST

TAX ROLL CORRECTION - REAL ESTATE

Printed by / Date Time mchairez 2/26/2024 10:57:23AM

AAELT014

2024000097

MAIN & PALMER ENTERPRISES LLC

System Control # User Control# 2024000097 CAMA# 272-09-0-20-01-001-06-0-00

Tract # 0 07400 00000

*** NRP ***

Type of Correction Abate

2304 E MARY ST

Taxpayer MAIN00016

GARDEN CITY DD2 Tax Unit 2

Quick Ref. R312938

Tax Year 2023

GARDEN CITY, KS 67846-3868

Parcel <u>2720902001001060</u>

Main and Palmer Family Dentistry Addition, S09, T24, R32W, BLOCK 01, Lot 02, ACRES 0.99

USD <u>USD 457</u>

Check	Payable to: M	AIN & PALMER EN	NTERPRISES LL	<u>_C</u>	Property	Location 23	04 E Mary ST	- Garden	City, KS 67846	
				APPRAI	SER SECTION (\	/alue) Feb	16 2024 1:31F	M Sond	ra Kendall Approve	<u></u> <u>∍d</u>
,	Appraised Prior	r to Correction:		Appra	ised After Correc	ction:				
CL	Land	Imp	Total	CL	Land	Imp	Total	1	Net Change	
CU	123,840	1,771,000	1,894,840	CU	123,840	1,427,170	1,551,010	Ι _	-343,830	
Γotal	123,840	1,771,000	1,894,840	Total	123,840	1,427,170	1,551,010	Ι _	-343,830	
A	ssessed Prior t	o Correction:		Assess	sed After Correct	ion:				
CL	Land	Imp	Total	CL	Land	lmp	Total		Net Change	
CU	30,960	442,750	473,710	l ^{CU}	30,960	356,793	387,753	1	-85,957	
Total	30,960	442,750	473,710	Total	30,960	356,793	387,753	1	-85,957	
SDX			0	SDX			0	SDX	0	
	Comment:	2023 PAYMENT	UNDER PROTE	<u>ST</u>						
				CLE	RK SECTION (T	ex) <u>Feb</u>	26 2024 10:57	'AM Mia	Chairez Order to F	<u>Print</u>
Гах Pri	or to Correctio	n		Tax Af	ter Correction				Net Change	
_evy _1	<u>161.55100</u>	Gen Tax	<u>76,528.32</u>	Levy	<u>161.55100</u>	Gen Tax	62,641.88	1	<u>-13,886.44</u>	
		SDX \$	0.00			SDX \$	0.00	!	0.00	
SDX Ta	x Dollars		76,528.32	SDX T	ax Dollars		62,641.88		<u>-13,886.44</u>	
	Comment:			•				'		
				TREASU	RER SECTION (S	Summary)				
	ange in Assess	sed Value	=	<u>-85,957</u>	Type of Correct					
•	X influence) able Mill Levy		161	1.55100	Correction Co Tax Statement					
.pp.i.cc	acio mini Lovy		<u>10 1</u>	1.00 100	.ax otatoment	,, <u>1000</u>				

Owner MAIN00016

2304 E MARY ST

MAIN & PALMER ENTERPRISES LLC

GARDEN CITY, KS 67846-3868

-13,886.44

-13,886.44

13,886.44

0.00

Comment:

Refund Amount

Net Change in Levied Tax Dollars

Net Change in SDX Exemption

Net Change in Total Tax Dollars

By order of the Board of County Commissioners of	Finney County	, Kansas.	
$(\text{Per K.S.A.}\ 79\text{-}1475,\ 79\text{-}1701,\ 79\text{-}1701a,\ and\ 79\text{-}1702)$			(Date)
Approved by Commission:			
Attest by County Clerk:			

TAX ROLL CORRECTION - REAL ESTATE AAELT014

Printed by / Date Time mchairez 2/26/2024 10:57:23AM

Taxpayer MOSS00005

System Control #

2024000098

Tax Year 2023

Tract #

MOSS JR JIMMY JOE & DEBORAH LE

(Per K.S.A. 79-1475, 79-1701, 79-1701a, and 79-1702)

Approved by Commission:

Attest by County Clerk:

User Control# 2024000098 **CAMA#** 261-12-0-30-02-007-01-0-01

Type of Correction Abate

1406 MAC ST

GARDEN CITY, KS 67846

Tax Unit 93 GC 457 DD1

Quick Ref. R313166

WESTSIDE INDUSTRIAL SUB---470, S12, T24, R33W, BLOCK 02, Lot 06, ACRES 0.47, E 75`

(Date)

Parcel 2611203002007 01

				APPRA	ISER SECTION (Va	ilu e) <u>Feb 1</u>	<u>6 2024 1:38P</u>	M Sond	ra Kendall Approv
A	ppraised Prior t	o Correction:		Appr	aised After Correct	ion:			
CL	Land	Imp	Total	CL	Land	Imp	Total		Net Change
CR .	11,900	187,440	199,340	CR	0	0	0	I _	-199,340
RR .	0	0	0	RR	11,900	187,440	199,340	_	199,340
otal	11,900	187,440	199,340	Total	11,900	187,440	199,340	I _	0
As	sessed Prior to	Correction:	_	Asses	ssed After Correction	on:			
CL	Land	lmp	Total	CL	Land	lmp	Total		Net Change
R	2,975	46,860	49,835	CR	0	0	0	I	-49,835
R -	0	0	0	RR	1,369	21,556	22,925	1	22,925
otal	2,975	46,860	49,835	Total	1,369	21,556	22,925	İ	-26,910
DX			0	SDX			4,836	SDX	4,836
	Comment: 2	- 2023 PAYMENT U	NDER PROTES	<u>8T</u>		_			
				CI	ERK SECTION (Tax	() Feb	26 2024 10:57	ΔM Mia	Chairez Order to
ax Pric	r to Correction				After Correction	() <u>100</u>	LO 202+ 10.01	7 (IVI IVIIC	Net Change
.evy <u>1</u>	<u>25.03500</u>	Gen Tax	6,231.12			Gen Tax	2,866.44	I	<u>-3,364.68</u>
		SDX \$	0.00			SDX \$	96.72	į	96.72
)X Ta	Dollars		6,231.12	SDX	Tax Dollars	i	2,769.72		<u>-3,461.40</u>
	Comment:			!				1	
				TREASI	JRER SECTION (S	ımmary)			
		<u> 26,910</u>							
	influence) ble Mill Levy		125	.03500	Correction Cod Tax Statement #				
Net Change in Levied Tax Dollars			364.68	Owner MOSSO					
Net Change in SDX Exemption 96 Net Change in Total Tax Dollars -3,461		96.72	MOSS ID IIMMV IOE & DEDODALLE			<u>LE</u>			
		461.40	1406 MAC ST						
		345.84	<u>GARDEN CITY, NS 67846</u>						
	Commont								
	Comment:								

TAX ROLL CORRECTION - REAL ESTATE AAELT014

Printed by / Date Time mchairez 2/26/2024 10:57:23AM

Taxpayer BUCK00001

System Control #

2024000099

Tax Year 2023

Tract #

BUCKNER LOIS E

User Control# 2024000099 **CAMA#** 273-08-0-20-05-001-00-0-01

Type of Correction Abate

626 E MARY ST

GARDEN CITY, KS 67846-3300

Tax Unit 1 **GARDEN CITY** Quick Ref. R8991

Parcel <u>2730802005001000</u>

Briar Hill Addition, S08, T24, R32W, BLOCK 03, Lot 33

<u>USD 457</u> USD

				APPRAI	SER SECTION (Va	lue) <u>Feb</u>	16 2024 1:44P	M Sond	ra Kendall Approv
	Appraised Prior	to Correction:		Appra	ised After Correcti	on:			
CL	Land	Imp	Total	CL	Land	lmp	Total		Net Change
RU	27,040	238,680	265,720	RU	27,040	233,980	261,020	_	-4,700
Total	27,040	238,680	265,720	Total	27,040	233,980	261,020	1	-4,700
As	ssessed Prior to	Correction:		Assessed After Correction:				_	
CL	Land	Imp	Total	CL	Land	Imp	Total	1	Net Change
RU	3,110	27,448	30,558	RU	3,110	26,908	30,018	i I	-540
Total	3,110	27,448	30,558	Total	3,110	26,908	30,018	İ	-540
SDX			4,836	SDX			4,836	SDX	0
	Comment:	- 2023 PAYMENT U	JNDER PROTES	<u>ST</u>		-			
				CLE	ERK SECTION (Tax) <u>Feb</u>	26 2024 10:57	AM Mia	Chairez Order to
Tax Prior to Correction			Tax After Correction				Net Change		
Levy 1	60.03300	Gen Tax	<u>4,890.30</u>	Levy	<u>160.03300</u>	Gen Tax	<u>4,803.88</u>		<u>-86.42</u>
		SDX \$	96.72	ļ		SDX \$	96.72		0.00
SDX Ta	x Dollars		4,793.58	ן SDX ד	Tax Dollars		<u>4,707.16</u>	 	<u>-86.42</u>
	Comment:			•				'	
				TREASU	RER SECTION (Su	mmary)			
	ange in Assesse	d Value		<u>-540</u>	Type of Correcti				
	X influence)				Correction Code				
	ible Mill Levy		<u>160</u>	.03300	Tax Statement #				
		<u>-86.42</u>	BLICKNED LOIS E						
Net Change in SDX Exemption			626 E MARY ST						
Net Change in Total Tax Dollars			<u>-86.42</u>	86.42 GARDEN CITY, KS 67846-3300					
Refund Amount			0.00						
Comment:									

By order of the Board of County Commissioners of (Per K.S.A. 79-1475, 79-1701, 79-1701a, and 79-1702)	Finney County	, Kansas.	(Date)	
Approved by Commission:				
Attest by County Clerk:				

TAX ROLL CORRECTION - REAL ESTATE AAELT014

Printed by / Date Time mchairez 2/26/2024 10:57:23AM

Taxpayer GRAN00015

GRANT COUNTY BANK %JOI UMBERGER 201 S MAIN ST ULYSSES, KS 67880-2521

 System Control #
 2024000100

 User Control #
 2024000100

 CAMA #
 266-23-0-00-01-002-01-0-00

Tax Year 2023 Tract #

Type of Correction Abate

Quick Ref. R5368

Sagebrush Estates, S23, T24, R33W, BLOCK

01, Lot 44, ACRES 3.2

Tax Unit 90 GC 457

Parcel <u>2662300001002010</u>

USD <u>USD 457</u>

Appraised Prior to Correction:							Property L	ocation 25	75 Riverview D	R - Ga	rden City, KS 67846	
CL Land Imp Total CL Land Imp Total Net Change RR 46,400 320,470 366,870 RR 46,400 304,790 351,190 -15,680 Total 46,400 320,470 366,870 Total 46,400 304,790 351,190 -15,680 Assessed Prior to Correction: CL Land Imp Total CL Land Imp Total Net Change RR 5,336 36,854 42,190 RR 5,336 35,051 40,387 -1,803 SDX 4,836 SDX 4,836 SDX 0 -1,803 SDX 4,836 SDX 4,836 SDX 0 CLERK SECTION (Tax) Feb 26 2024 10:57AM Mia Chairez Order to Pri Tax Prior to Correction Net Change Levy 122,32000 Gen Tax 5,160.68 EV 122,32000 Gen Tax 4,940.14 -220.54 SDX \$						APPRAI	SER SECTION (Va	lue) <u>Feb</u>	16 2024 1:48F	M Son	dra Kendall Approved	
RR		Appraised Prior	to Correction:			Apprai	ised After Correcti	on:				
Total 46,400 320,470 366,870 Total 46,400 304,790 351,190 -15,680	CL	Land	Imp	Total		CL	Land	lmp	Total		Net Change	
Assessed Prior to Correction: CL Land Imp Total CL Land Imp Total Net Change RR 5,336 36,854 42,190 RR 5,336 35,051 40,387 -1,803 Total 5,336 36,854 42,190 Total 5,336 35,051 40,387 -1,803 SDX	RR	46,400	320,470	366,870		RR	46,400	304,790	351,190	Ι.	-15,680	
CL Land Imp Total CL Land Imp Total Net Change RR 5,336 36,854 42,190 RR 5,336 35,051 40,387 -1,803 Total 5,336 36,854 42,190 Total 5,336 35,051 40,387 -1,803 SDX 4,836 SDX 4,836 SDX 4,836 SDX 0 Comment: 2023 PAYMENT UNDER PROTEST CLERK SECTION (Tax) Feb 26 2024 10:57AM Mia Chairez Order to Pri Tax Prior to Correction Tax After Correction Net Change Net Change Net Change Net Change Net Change Net Change Net Change Net Change 1.22.32000 Gen Tax 4.940.14 -220.54 -220.54 -220.54 Owner Net Change 1.843.42 -220.54 -220.54 -220.54 -220.54 Net Change in Assessed Value -1.803 Type of Correction Code TP -220.54 -220.54 -220.54 Owner WILS00155 Net Change in SDX Exemption	Total	46,400	320,470	366,870		Total	46,400	304,790	351,190	Ι.	-15,680	
RR	A	ssessed Prior to	o Correction:			Assess	sed After Correctio	n:				
Total	CL	Land	Imp	Total		CL	Land	Imp	Total	1	Net Change	
Comment: 2023 PAYMENT UNDER PROTEST	RR	5,336	36,854	42,190	l	RR	5,336	35,051	40,387	I	-1,803	
Comment: 2023 PAYMENT UNDER PROTEST CLERK SECTION (Tax) Feb 26 2024 10:57AM Mia Chairez Order to Pri Tax Prior to Correction Tax After Correction Net Change Levy 122.32000 Gen Tax 4.940.14 -220.54 SDX \$ 96.72 SDX \$ 96.72 0.00 SDX Tax Dollars	Total	5,336	36,854	42,190	l	Total	5,336	35,051	40,387	1	-1,803	
CLERK SECTION (Tax) Feb 26 2024 10:57AM Mia Chairez Order to Prince	SDX			4,836	l	SDX			4,836	SDX	0	
Tax Prior to Correction		Comment:	2023 PAYMENT U	JNDER PROTES	ST							
Levy 122.32000 Gen Tax 5.160.68 Levy 122.32000 Gen Tax 4.940.14 -220.54						CLE	ERK SECTION (Tax) <u>Feb</u>	26 2024 10:57	'AM Mia	a Chairez Order to Print	
SDX \$ 96.72 SDX \$ 96.72 0.00			n			Tax Af	ter Correction				Net Change	
SDX Tax Dollars	Levy <u>1</u>	122.32000	Gen Tax	<u>5,160.68</u>		Levy	<u>122.32000</u>	en Tax	<u>4,940.14</u>		<u>-220.54</u>	
TREASURER SECTION (Summary) Net Change in Assessed Value (no SDX influence) Applicable Mill Levy 122.32000 Net Change in Levied Tax Dollars Net Change in SDX Exemption Net Change in Total Tax Dollars Refund Amount Type of Correction Abate Correction Code TP Tax Statement # 9570 Owner WILS00155 WILSON DALE F & SUSAN MARY 2575 W RIVERVIEW DR GARDEN CITY, KS 67846-8838			SDX \$	<u>96.72</u>				SDX \$	96.72		0.00	
TREASURER SECTION (Summary) Net Change in Assessed Value (no SDX influence) Applicable Mill Levy 122,32000 Net Change in Levied Tax Dollars Net Change in SDX Exemption Net Change in Total Tax Dollars -220.54 Refund Amount Type of Correction Abate Correction Code TP Tax Statement # 9570 Owner WILSO0155 WILSON DALE F & SUSAN MARY 2575 W RIVERVIEW DR GARDEN CITY, KS 67846-8838	SDX Ta	ax Dollars		<u>5,063.96</u>	 	SDX T	ax Dollars		<u>4,843.42</u>		<u>-220.54</u>	
Net Change in Assessed Value (no SDX influence) Applicable Mill Levy Net Change in Levied Tax Dollars Net Change in SDX Exemption Net Change in Total Tax Dollars Page 1.803 Type of Correction Abate Correction Code TP Tax Statement # 9570 Owner WILSON 0155 WILSON DALE F & SUSAN MARY 2575 W RIVERVIEW DR GARDEN CITY, KS 67846-8838 GARDEN CITY, KS 67846-8838		Comment:			-							
(no SDX influence) Applicable Mill Levy 122.32000 Net Change in Levied Tax Dollars Net Change in SDX Exemption Net Change in Total Tax Dollars Perfund Amount Correction Code TP Tax Statement # 9570 Owner WILS00155 WILSON DALE F & SUSAN MARY 2575 W RIVERVIEW DR GARDEN CITY, KS 67846-8838					T	REASU	RER SECTION (Su	mmary)				
Net Change in Levied Tax Dollars Net Change in SDX Exemption Net Change in Total Tax Dollars Net Change in Total Tax Dollars Pefund Amount Output Owner WILSO0155 WILSON DALE F & SUSAN MARY 2575 W RIVERVIEW DR GARDEN CITY, KS 67846-8838	(no SD	X influence)	ed Value	122			Correction Code	<u>TP</u>				
Net Change in SDX Exemption 0.00 WILSON DALE F & SUSAN MARY Net Change in Total Tax Dollars -220.54 GARDEN CITY, KS 67846-8838 Refund Amount 0.00		_	Tax Dollars									
Net Change in Total Tax Dollars -220.54 Refund Amount 0.00 2575 W RIVERVIEW DR GARDEN CITY, KS 67846-8838				<u> </u>					<u>USAN MARY</u>			
Refund Amount 0.00							2575 W RIVERVIEW DR					
Comment:		•		_			GARDEN	N CITY, KS 67	<u>′846-8838</u>			
		Comment:										

By order of the Board of County Commissioners of	Finney County	, Kansas.	
(Per K.S.A. 79-1475, 79-1701, 79-1701a, and 79-1702)			(Date)
Approved by Commission:			
Attest by County Clerk:			

TAX ROLL CORRECTION - REAL ESTATE AAELT014

Printed by / Date Time mchairez 2/26/2024 10:57:23AM

Taxpayer WHAR00038

WHARTON GEORGE EARNEST &

DEBORAH ELAINE 906 N 10TH ST

GARDEN CITY, KS 67846-5208

System Control # 2024000101 User Control# 2024000101 CAMA# <u>273-08-0-20-10-039-00-0-01</u>

Tax Year 2023 Tract # 0 05789 00000 Type of Correction Abate Quick Ref. R9158

R32W, W 30` LOT 10 & LOT 11

ELMHURST SUBDIVISION---086, S08, T24,

Tax Unit 1 **GARDEN CITY**

Parcel <u>2730802010039000</u>

Chaal. D		DTON CEODO		<u>D 4</u>	<u>57</u>	Duamantu I	t i 120	M Claud CID	Candan	O:h : KC 07040	
Sneck P	ayable to: WHA	ARTON GEORGE	EARNEST&		APPRAIS	Property L SER SECTION (Va				City, KS 67846 ra Kendall Approved	
۸۰	opraised Prior to	Correction:			Annraid	sed After Correcti	ion:				
CL	Land	Imp	Total	ı	CL	Land	Imp	Total	1	Net Change	
RU	34,430	400,530	434,960	i	RU	34,430	382,110	416,540	i	-18,420	
— Гotal	34,430	400,530	434,960	ı	Total	34,430	382,110	416,540	- 	-18,420	
Δες	sessed Prior to C	Correction:	-	·	Δεερεεί	ed After Correction	n.		· –		
CL	Land	Imp	Total	ı	CL	Land	Imp	Total	ı	Net Change	
RU	3,959	46,061	50,020	i	RU	3,959	43,943	47,902	i	-2,118	
– Total	3,959	46,061	50,020	i	Total	3,959	43,943	47,902		-2,118	
SDX			4,836	ı	SDX			4,836	SDX	0	
	Comment: 2	- 023 PAYMENT U	NDER PROTE	ST			-		•		
					CLE	RK SECTION (Tax	r) <u>Feb</u>	26 2024 10:57	'AM Mia	Chairez Order to Pri	<u>nt</u>
Tax Prio	r to Correction				Tax Aft	er Correction				Net Change	
L evy <u>16</u>	0.03300	Gen Tax	<u>8,004.86</u>		Levy	<u>160.03300</u>	Gen Tax	<u>7,665.90</u>		<u>-338.96</u>	
		SDX \$	<u>96.72</u>				SDX \$	<u>96.72</u>		0.00	
SDX Tax	Dollars		<u>7,908.14</u>		SDX Ta	ax Dollars		7,569.18	 	<u>-338.96</u>	
	Comment:			•					•		
				Т	REASUR	RER SECTION (Su	ımmary)				
Net Char	nge in Assessed	Value		<u>-2</u>	,118	Type of Correcti	on Abate				
•	influence)					Correction Code					
Applicab	ole Mill Levy		<u>160</u>	0.03	<u>3300</u>	Tax Statement #	6602				
Net Char	nge in Levied Ta	x Dollars		<u>-33</u>	<u>8.96</u>	Owner WHARO		EADNEOT 2			
Net Change in SDX Exemption					0.00		ON GEORGE OTH ST	EARNESI &			
Net Char	nge in Total Tax	Dollars		906 N 10TH ST -338.96 GARDEN CITY, KS 67846-5208							
Refund A	Amount			<u>33</u>	<u>8.96</u>		·	<u> </u>			

By order of the Board of County Commissioners of	Finney County	, Kansas.	
(Per K.S.A. 79-1475, 79-1701, 79-1701a, and 79-1702)			(Date)
Approved by Commission:			
Attest by County Clerk:			

TAX ROLL CORRECTION - REAL ESTATE AAELT014

Printed by / Date Time mchairez 2/26/2024 10:57:23AM

Taxpayer WELL00058

WELLS FARGO

ATTN: TAX DEPARTMENT

PO BOX 10335

DES MOINES, IA 50306-0335

 System Control #
 2024000102

 User Control #
 2024000102

CAMA# 277-25-0-00-01-002-01-0-00

Tax Unit 90 GC 457

Parcel <u>2772500001002010</u> USD <u>USD 457</u> Tax Year 2023

Tract #

Type of Correction Abate

Quick Ref. R13332

S25, T24, R32W, ACRES 11.2, A TR BEG 1250'(S) W & 385.6' N OF INTER OF N/L OLD POST RD & W/L RACEWAY RD TH W 314' TH N 509.1' TH W 667.2' TH N 383.5' TH E 985'(S)

			USD US	J 4	<u>57</u>			<u>N 509.1`</u>	<u>TH W 6</u>	<u>667.2` TH N 383.5` TH I</u>	<u>E 9</u>
						Property	Location 64	55 Old Post RD	- Gard	den City, KS 67846	
					APPRAI	SER SECTION (Value) <u>Feb</u>	16 2024 1:57F	M Son	dra Kendall Approved	
A	ppraised Prio	r to Correction:			Apprai	ised After Corre	ction:				
CL	Land	Imp	Total		CL	Land	lmp	Total		Net Change	
RR -	61,000	451,090	512,090		RR	54,210	427,130	481,340	Ι.	-30,750	
Гotal -	61,000	451,090	512,090	1	Total	54,210	427,130	481,340	Ι.	-30,750	
As	sessed Prior t	o Correction:			Assess	sed After Correct	tion:				
CL	Land	Imp	Total		CL	Land	lmp	Total		Net Change	
RR .	7,015	51,875	58,890	I	RR	6,234	49,120	55,354	1	-3,536	
Гotal -	7,015	51,875	58,890	I	Total	6,234	49,120	55,354	1	-3,536	
SDX			4,836		SDX			4,836	SDX	0	
	Comment:	2023 PAYMENT	JNDER PROTE	ST							
					CLE	RK SECTION (T	ax) Feb	26 2024 10:57	'AM Mia	a Chairez Order to Print	
Tax Pric	or to Correctio	n				ter Correction	, <u></u>			Net Change	
Levy 1	22.32000	Gen Tax	7,203.42	ı		122.32000	Gen Tax	6,770.90	ı	<u>-432.52</u>	
		SDX \$	<u>96.72</u>	į			SDX \$	<u>96.72</u>	į	0.00	
SDX Ta	x Dollars		7,106.70		SDX T	ax Dollars		<u>6,674.18</u>		<u>-432.52</u>	
	Comment:			'					ı		
				1	REASU	RER SECTION (Summary)				
Net Cha	inge in Assess	sed Value		<u>-3</u>	3 <u>,536</u>	Type of Correc	ction Abate				
•	(influence)					Correction Co					
• •	ble Mill Levy		<u>122</u>	2.32	<u> 2000</u>	Tax Statement					
	inge in Levied			-43	2.52	Owner SMITO	<u>0040</u> I VERNON L & .	ANNETTE I			
	inge in SDX Ex				0.00	·	OLD POST RI				
	inge in Total T	ax Dollars		<u>-43</u>	2.52	·	EN CITY, KS 67				
Refund	Amount				0.00						
	Comment:										

by order of the board of County Commissioners of	Finney County	, Kansas.	
(Per K.S.A. 79-1475, 79-1701, 79-1701a, and 79-1702)			(Date)
Approved by Commission:			
Attest by County Clerk:			

TAX ROLL CORRECTION - REAL ESTATE AAELT014

Printed by / Date Time mchairez 2/26/2024 10:57:23AM

Taxpayer BORS00008
BORS PROPERTIES LLC

System Control #

2024000103

User Control # 2024000103 CAMA # 274-18-0-10-44-006-00-0-01 Tax Year 2023
Tract # 0 0149

Tract # <u>0 01493 0000(</u>

Type of Correction <u>Abate</u>

Quick Ref. R11340

<u>118 W PINE ST</u>

GARDEN CITY, KS 67846-5444

Tax Unit 1 GARDEN CITY

Parcel <u>2741801044006000</u>

USD <u>USD 457</u>

MENKE'S SUBDIVISION BLK 30 STEVENS 2ND---273, S18, T24, R32W, Lot 02, W 28.2

						Property I	Location 118	8 W Pine - Ga	rden City	y, KS 67846	
					APPRAI	SER SECTION (V	alue) <u>Feb</u>	16 2024 2:01F	PM Sono	Ira Kendall Approved	
4	Appraised Prior	to Correction:			Appra	ised After Correct	tion:				
CL	Land	lmp	Total	-	CL	Land	lmp	Total		Net Change	
CU	7,380	187,690	195,070		CU	7,380	166,540	173,920	Ι _	-21,150	
Total	7,380	187,690	195,070		Total	7,380	166,540	173,920	Ι _	-21,150	
A	ssessed Prior to	o Correction:			Asses	sed After Correcti	on:				
CL	Land	Imp	Total		CL	Land	Imp	Total		Net Change	
CU	1,845	46,923	48,768	Ι	CU	1,845	41,635	43,480	1	-5,288	
Total	1,845	46,923	48,768		Total	1,845	41,635	43,480	1	-5,288	
SDX			0	I	SDX			0	SDX	0	
	Comment:	2023 PAYMENT U	JNDER PROTE	ST			·				
					CLI	ERK SECTION (Ta	x) <u>Feb</u>	26 2024 10:57	7AM Mia	Chairez Order to Prin	<u>ıt</u>
Tax Pri	ior to Correction	n			Tax A	fter Correction				Net Change	
Levy _	160.03300	Gen Tax	<u>7,804.50</u>	Ι	Levy	160.03300	Gen Tax	6,958.24	I	<u>-846.26</u>	
		SDX \$	0.00	ļ			SDX \$	0.00		0.00	
SDX Ta	ax Dollars		<u>7,804.50</u>		SDX 1	Tax Dollars		6,958.24	 	<u>-846.26</u>	
	Comment:			1					'		
				1	REASU	RER SECTION (S	ummary)				
	Net Change in Assessed Value (no SDX influence)					Type of Correct Correction Cod					
Applica	Applicable Mill Levy <u>16</u>				<u>3300</u>	Tax Statement	# <u>2708</u>				
Net Ch	ange in Levied	Tax Dollars		<u>-84</u>	<u>-846.26</u> Owner <u>BORS00008</u>						
Net Ch	Net Change in SDX Exemption				0.00		PROPERTIES	<u>LLC</u>			
Net Change in Total Tax Dollars				118 W PINE ST -846.26 GARDEN CITY, KS 67846-5444							
Refund	d Amount				0.00		,				

Comment:

By order of the Board of County Commissioners of	Finney County	, Kansas.	
(Per K.S.A. 79-1475, 79-1701, 79-1701a, and 79-1702)			(Date)
Approved by Commission:			
Attest by County Clerk:			

TAX ROLL CORRECTION - REAL ESTATE AAELT014

Printed by / Date Time mchairez 2/26/2024 10:57:23AM

Taxpayer THEV00002

System Control #

2024000105

Tax Year 2023
Tract # 0 02273

THE VALLEY STATE BANK

User Control#

2024000105

Tract # 0 02273 0000(
Type of Correction Abate

CAMA # <u>273-07-0-40-24-003-00-0-01</u>

Quick Ref. R8513

<u>PO BOX 1768</u> <u>GARDEN CITY, KS 67846-1768</u>

Tax Unit 1 GARDEN CITY

G Ferman Addition, S07, T24, R32W, BLOCK 01,

Parcel <u>2730704024003000</u>

Lot 01, ACRES 0.18

USD USD 457

			USD USE	457	-						
Checl	k Payable to: <u>FE</u>	RMAN GERMAN	<u>G</u>			Property Lo	ocation 208	3 W Albert ST	- Garde	n City, KS 67846	
				APPRAISER SECTION (Value) Feb 16 2024 3:00PM Sondra Kendall Approved							
	Appraised Prior	to Correction:		4	Apprai	ised After Correcti	on:				
CL	Land	Imp	Total		CL	Land	Imp	Total	1	Net Change	
RU	16,320	153,200	169,520	F	RU	16,320	61,760	78,080	Ι_	-91,440	
Total	16,320	153,200	169,520	1	Total	16,320	61,760	78,080	Ι_	-91,440	
Assessed Prior to Correction:				Α	ssess	sed After Correctio	n:				
CL	Land	Imp	Total	(CL	Land	lmp	Total	1	Net Change	
RU	1,877	17,618	19,495	l R	RU	1,877	7,102	8,979	I	-10,516	
Total	1,877	17,618	19,495	T	otal	1,877	7,102	8,979		-10,516	
SDX			4,836	S	DX			4,836	SDX	0	
	Comment:	2023 PAYMENT U	JNDER PROTE	<u>ST</u>			_				
					CLE	RK SECTION (Tax) <u>Feb</u>	26 2024 10:57	'AM Mia	Chairez Order to Print	
Тах Р	rior to Correction	l		-	Tax Af	ter Correction				Net Change	
Levy	160.03300	Gen Tax	3,119.84				Sen Tax	<u>1,436.94</u>	I	<u>-1,682.90</u>	
		SDX \$	<u>96.72</u>	ĺ			SDX \$	<u>96.72</u>	•	0.00	
SDX 1	Tax Dollars		3,023.12	{	SDX T	ax Dollars		1,340.22	 	<u>-1,682.90</u>	
Comment:				•					'		
				TRI	EASUI	RER SECTION (Su	mmary)				
Net Change in Assessed Value			=	-10.516 Type of Correction Abate							
(no SDX influence)					Correction Code						
Applicable Mill Levy			.0330		Tax Statement #						
Net Change in Levied Tax Dollars			<u>-1.</u>	1,682.90 Owner <u>FERM00004</u>							
Net C	hange in SDX Ex	emption		0.0	<u>00</u>	<u>FERMAN</u> 401 N 4T	<u>I GERMAN G</u> 'H ST				
Net C	hange in Total Ta	x Dollars	_1	682 (an	4011141	1101				

Comment:

Refund Amount

Net Change in Total Tax Dollars

By order of the Board of County Commissioners of	Finney County	, Kansas	
(Per K.S.A. 79-1475, 79-1701, 79-1701a, and 79-1702)			(Date)
Approved by Commission:			
Attest by County Clerk:			

GARDEN CITY, KS 67846-5675

<u>-1,682.90</u>

171.34

TAX ROLL CORRECTION - REAL ESTATE AAELT014

Printed by / Date Time mchairez 2/26/2024 10:57:23AM

Taxpayer GARD00331

GARDEN CITY CITY OF

RUSSELL CHILD DEVELOPMENT

PO BOX 998

GARDEN CITY, KS 67846-0998

 System Control #
 2024000107

 User Control #
 2024000107

CAMA # 266-13-0-20-01-001-05-0-01

Tax Year 2022

Tract #

Type of Correction $\,\underline{\mbox{Abate}}$

Quick Ref. R315547

S13, T24, R33W, ACRES 1.47, Tracts AC & AD

Tax Unit 93 GC 457 DD1

					APPRAI	SER SECTION (Val	ue) <u>Feb 20</u>	2024 2:13PM S	Sondra Kendall App	roved
Ar	praised Prior	to Correction:			Appra	ised After Correction	on:			
CL	Land	Imp	Total	1	CL	Land	lmp	Total	Net Change	
ΞM	0	0	0		EM	1,180	4,420	5,600	5,600	
DR _	1,180	4,420	5,600		OR	0	0	0	-5,600	
otal	1,180	4,420	5,600		Total	1,180	4,420	5,600	0	
Ass	essed Prior to	Correction:			Assess	sed After Correctio	 n:			
CL	Land	Imp	Total		CL	Land	lmp	Total	Net Change	e
ΞM	0	0	0	ı	EM	0	0	0		0
OR _	354	1,326	1,680	I	OR	0	0	0	-1,68)
Гotal _	354	1,326	1,680		Total	0	0	0	-1,680)
SDX			0	I	SDX			0 8	SDX ()
	Comment:	2023-1439-TX Pur	suant 79-201	a S	econd		_			-
					CLI	ERK SECTION (Tax)	Feb 2		Mia Chairez Order	to Pri
ax Prio	r to Correction	1			Tax A	fter Correction			Net Change	е
evy <u>12</u>	<u>9.89300</u>	Gen Tax	<u>218.22</u>		Levy	<u>129.89300</u>	en Tax	0.00	<u>-218.22</u>	2
		SDX \$	0.00				SDX \$	0.00	0.00	<u>)</u>
DX Tax	Dollars		218.22	¦	SDX 1	Tax Dollars		0.00	<u>-218.22</u>	2
	Comment:			•				·		
				T	REASU	RER SECTION (Su	mmary)			
	nge in Assesse	ed Value		<u>-1</u>	,680	Type of Correction	on Abate			
	influence)		40	2 04	2000	Correction Code Tax Statement #				
Applicable Mill Levy 129.89300 Not Change in Levied Tax Pollers 240.33						Owner GARD00	<u>15579</u> 331			
Net Change in Levied Tax Dollars -218.22 Net Change in SDX Exemption 0.00							<u>001</u> I CITY CITY OF	=		
Net Change in Total Tax Dollars -218.22						PO BOX	998			
Refund Amount 218.22						<u>GARDEN CITT, NS 67646-0996</u>				
	Comment:									

By order of the Board of County Commissioners of	Finney County	, Kansas.	
(Per K.S.A. 79-1475, 79-1701, 79-1701a, and 79-1702)			(Date)
Approved by Commission:			
Attest by County Clerk:			

TAX ROLL CORRECTION - REAL ESTATE AAELT014

Printed by / Date Time mchairez 2/26/2024 10:57:23AM

Taxpayer GARD00331

GARDEN CITY CITY OF

RUSSELL CHILD DEVELOPMENT

GARDEN CITY, KS 67846-0998

Approved by Commission:

Attest by County Clerk:

System Control # 2024000108 User Control# 2024000108

CAMA# <u>266-13-0-20-01-001-05-0-01</u>

Tax Year 2023

Tract #

Type of Correction Abate

Quick Ref. <u>R315547</u>

S13, T24, R33W, ACRES 1.47, Tracts AC & AD

Tax Unit 93 GC 457 DD1 Parcel <u>2661302001001050</u>

					DDDAIC	ED SECTION (Val	uo)	2024 0:40	OM C	ro Kondoll America
				Α		ER SECTION (Val		J 2024 2:18I	rivi Sond	ra Kendall Approved
		to Correction:				ed After Correction				
CL	Land	Imp	Total		CL	Land	lmp	Total		Net Change
EM	0	0 _	0		EM	2,210	5,040	7,250	_	7,250
OR	2,210	5,040	7,250		OR	0	0	0	Ι_	-7,250
Total	2,210	5,040	7,250		Total	2,210	5,040	7,250	Ι_	0
Asses	sed Prior to	Correction:			Assesse	d After Correction	n:			
CL	Land	Imp	Total	l	CL	Land	Imp	Total		Net Change
EM	0	0	0	ı	EM	0	0	0	1	0
OR _	663	1,512	2,175		OR _	0	0	0	i	-2,175
Total	663	1,512	2,175		Total _	0	0	0		-2,175
SDX			0	l	SDX			0	SDX	0
c	comment:	2023-1439-TX Purs	suant 79-201 a	Se	cond		_			
					CLER	K SECTION (Tax)	Feb 2	P6 2024 10:5	7AM Mia	Chairez Order to Prin
Tax Prior t	o Correction	1					1001	.0 2021 10.01	7 1111 11110	Net Change
Levy <u>125.</u>		Gen Tax	<u>271.96</u>	ı		r Correction 25.03500 G	en Tax	0.00	ı	-271.96
		SDX \$	0.00	i		<u> </u>	SDX \$	0.00		0.00
SDX Tax D	ollars		<u>271.96</u>	į	SDX Tax	Dollars	02/14	0.00	į	<u>-271.96</u>
c	comment:			I					I	
				TF	REASURI	ER SECTION (Sur	mmary)			
Net Chang	e in Assess	ed Value		<u>-2,</u>	<u>175</u>	Type of Correction	on Abate			
(no SDX in	fluence)					Correction Code	<u>BO</u>			
Applicable	Mill Levy		<u>125.</u>	.03	<u>500</u>	Tax Statement #	<u>161</u>			
Net Chang	e in Levied	Tax Dollars	=2	271	.96	Owner GARD003		_		
Net Chang	e in SDX Ex	emption		<u>C</u>	0.00	GARDEN PO BOX	CITY CITY OI	Ē		
Net Chang	e in Total Ta	x Dollars	==	271	.96	-	990 CITY, KS 678	46-0998		
Refund Am	ount		2	<u>271</u>	1.96					
c	comment:									
By order	of the Board	d of County Comm	issioners of	Fi	inney Cou	ıntv		, Kans	as	

TAX ROLL CORRECTION - REAL ESTATE

Printed by / Date Time mchairez 2/26/2024 10:57:23AM

AAELT014

System Control #

2024000109

Tax Year 2023

Tract #

CITY OF GARDEN CITY

Taxpayer CITY00001

User Control# 2024000109 **CAMA#** <u>261-01-0-00-01-026-00-0-01</u>

Type of Correction Abate Quick Ref. R3098

PO BOX 998

GARDEN CITY, KS 67846-0998

Tax Unit 93 GC 457 DD1

S01, T24, R33W, ACRES 1, TR BEG 1140` N & 50` W SE COR SW4 TH ALG RR R/W N 150` TH

IECK P	ayable to: <u>CIT</u>	Y OF GARDEN CI	<u>TY</u>		Property L	ocation 2840	N VFW RD - G	Sarden City, KS 67846
				APPRAI	SER SECTION (Va	lue) <u>Feb 20</u>	2024 2:43PM	Sondra Kendall Approved
Αŗ	praised Prior t	o Correction:		Appra	ised After Correcti	on:		
CL	Land	Imp	Total	CL	Land	Imp	Total	Net Change
<u></u>	0	0	0	EM	1,500	2,510	4,010	4,010
)R _	1,500	2,510	4,010	OR	0	0	0	-4,010
otal _	1,500	2,510	4,010	Total	1,500	2,510	4,010	0
Ass	essed Prior to	Correction:		Assess	sed After Correctio	n:		
CL	Land	Imp	Total	CL	Land	lmp	Total	Net Change
:M	0	0	0	EM	0	0	0	0
)R _	450	753	1,203	OR	0	0	0	-1,203
otal _	450	753	1,203	Total	0	0	0	-1,203
DX			0	SDX			0 9	SDX 0
	Comment: 2	 2023-1440-TX Pur	suant 79-201 a	Second				
				CLE	ERK SECTION (Tax) <u>Feb 2</u>	6 2024 10:57AN	1 Mia Chairez Order to Print
ax Prio	r to Correction			Tax At	fter Correction			Net Change
evy <u>12</u>	5.03500	Gen Tax	<u>150.42</u>			Gen Tax	0.00	<u>-150.42</u>
		SDX \$	0.00			SDX \$	0.00	0.00
DX Tax	Dollars		<u>150.42</u>	SDX T	Tax Dollars		0.00	<u>-150.42</u>
	Comment:			1			'	
				TREASU	RER SECTION (Su	mmary)		
let Char	nge in Assesse	d Value		<u>-1,203</u>	Type of Correction	on <u>Abate</u>		
	influence)				Correction Code			
	ole Mill Levy			<u>.03500</u>	Tax Statement #			
	nge in Levied To		=	150.42	Owner CITY000 CITY OF	<u>01</u> GARDEN CITY	,	
	nge in SDX Exe			0.00	PO BOX		-	
	nge in Total Tax Amount	Dollars		150.42	<u>GARDEN</u>	N CITY, KS 6784	<u> 16-0998</u>	
eruna A	Amount			<u>150.42</u>				

, Kansas. By order of the Board of County Commissioners of **Finney County** (Per K.S.A. 79-1475, 79-1701, 79-1701a, and 79-1702) (Date) Approved by Commission: Attest by County Clerk:

TAX ROLL CORRECTION - REAL ESTATE AAELT014

Printed by / Date Time mchairez 2/26/2024 10:57:23AM

Taxpayer CITY00001

System Control #

2024000110

Tax Year 2022 Tract #

CITY OF GARDEN CITY

Approved by Commission:

Attest by County Clerk:

User Control # 2024000110

CAMA# 266-13-0-20-01-011-10-0-01

Type of Correction Abate

PO BOX 998

GARDEN CITY, KS 67846-0998

Tax Unit 93 GC 457 DD1

Quick Ref. R315546

Parcel <u>2661302001011100</u>

Wheatland Electric COOP, S13, T24, R33W, Lot TR AA - TR AB, ACRES 0.54

				APPRAISI	ER SECTION (Val	ue) <u>Feb 20</u>	2024 2:46PM S	ondra Kendall Approv
Арр	oraised Prior to	Correction:		Apprais	ed After Correcti	on:		
CL	Land	Imp	Total	CL	Land	lmp	Total	Net Change
EM	0	0	0	EM	430	1,280	1,710	1,710
OR _	430	1,280	1,710	OR	0	0	0	-1,710
otal	430	1,280	1,710	Total	430	1,280	1,710	0
Asse	ssed Prior to C	orrection:		Assesse	d After Correctio	n:		
CL	Land	Imp	Total	CL	Land	Imp	Total	Net Change
ΞM	0	0	0	EM _	0	0	0	0
OR _	129	384	513	OR	0	0	0	-513
Total	129	384	513	Total	0	0	0	-513
SDX			0	SDX			0 St	OX 0
(Comment: 20	23-1441-TX Purs	suant 79-201 a	Second				
				CLER	RK SECTION (Tax) Feb 2	6 2024 10:57AM I	Mia Chairez Order to I
Tax Prior	to Correction				er Correction			Net Change
Levy <u>129</u>	.89300	Gen Tax	<u>66.64</u>			Sen Tax	0.00	<u>-66.64</u>
		SDX \$	0.00			SDX \$	0.00	0.00
SDX Tax E	Oollars		<u>66.64</u>	SDX Tax	c Dollars		0.00	<u>-66.64</u>
				l			'	
(Comment:							
	Comment:			TREASURI	ER SECTION (Su	mmary)		
Net Chanç	ge in Assessed	Value			ER SECTION (Su			
Net Chanç (no SDX iı	ge in Assessed nfluence)	Value	400	<u>-513</u>	Type of Correction Code	on Abate BO		
Net Chang (no SDX ii Applicable	ge in Assessed nfluence) e Mill Levy			<u>-513</u> 89300	Type of Correction Correction Code Tax Statement #	Abate BO 15578		
Net Chang (no SDX ii Applicable Net Chang	ge in Assessed nfluence) e Mill Levy ge in Levied Tax	o Dollars		-513 89300 -66.64	Type of Correction Code Tax Statement # Owner CITY000	DN Abate BO 15578	,	
Net Chang (no SDX ii Applicable Net Chang Net Chang	ge in Assessed nfluence) e Mill Levy ge in Levied Tax ge in SDX Exem	Dollars		-513 89300 -66.64 0.00	Type of Correction Code Tax Statement # Owner CITY000	on <u>Abate</u> <u>BO</u> <u>15578</u> 01 GARDEN CITY	<u>, </u>	
Net Chang (no SDX ii Applicable Net Chang Net Chang	ge in Assessed offluence) e Mill Levy ge in Levied Tax ge in SDX Exem ge in Total Tax I	Dollars		-513 89300 -66.64	Type of Correction Code Tax Statement # Owner CITY000 CITY OF PO BOX	on <u>Abate</u> <u>BO</u> <u>15578</u> 01 GARDEN CITY		
Net Chanç (no SDX ii Applicable Net Chanç Net Chanç Net Chanç Refund Ar	ge in Assessed nfluence) e Mill Levy ge in Levied Tax ge in SDX Exem ge in Total Tax I	Dollars		-513 89300 -66.64 0.00 -66.64	Type of Correction Code Tax Statement # Owner CITY000 CITY OF PO BOX	DN Abate BO 15578 01 GARDEN CITY 998		
Net Chang (no SDX ii Applicable Net Chang Net Chang Net Chang Refund Ar	ge in Assessed offluence) e Mill Levy ge in Levied Tax ge in SDX Exem ge in Total Tax I	Dollars		-513 89300 -66.64 0.00 -66.64	Type of Correction Code Tax Statement # Owner CITY000 CITY OF PO BOX	DN Abate BO 15578 01 GARDEN CITY 998		
Net Chang (no SDX ii Applicable Net Chang Net Chang Net Chang Refund Ar	ge in Assessed nfluence) e Mill Levy ge in Levied Tax ge in SDX Exem ge in Total Tax I	Dollars		-513 89300 -66.64 0.00 -66.64	Type of Correction Code Tax Statement # Owner CITY000 CITY OF PO BOX	DN Abate BO 15578 01 GARDEN CITY 998		
Net Chang (no SDX ii Applicable Net Chang Net Chang Net Chang Refund Ar	ge in Assessed nfluence) e Mill Levy ge in Levied Tax ge in SDX Exem ge in Total Tax I	Dollars		-513 89300 -66.64 0.00 -66.64	Type of Correction Code Tax Statement # Owner CITY000 CITY OF PO BOX	DN Abate BO 15578 01 GARDEN CITY 998		

TAX ROLL CORRECTION - REAL ESTATE AAELT014

Printed by / Date Time mchairez 2/26/2024 10:57:23AM

Taxpayer CITY00001

System Control #

CITY OF GARDEN CITY

User Control # 2024000111 CAMA # 266-13-0-20-01-011-10-0-01

Tract #
Type of Correction Abate

PO BOX 998

GARDEN CITY, KS 67846-0998

Approved by Commission:

Attest by County Clerk:

Tax Unit 93 GC 457 DD1

Quick Ref. <u>R315546</u>

Parcel <u>2661302001011100</u>

Wheatland Electric COOP, S13, T24, R33W, Lot TR AA - TR AB, ACRES 0.54

				APPRAISE	R SECTION (Val	lue) <u>Feb 20</u>	2024 2:49PM S	ondra Kendall Approved
App	raised Prior to	Correction:		Appraise	d After Correcti	on:		
CL	Land	Imp	Total	CL	Land	lmp	Total	Net Change
ΞM	0	0	0	EM	810	1,470	2,280	2,280
OR _	810	1,470	2,280	OR	0	0	0	-2,280
otal	810	1,470	2,280	Total	810	1,470	2,280	0
Asse	ssed Prior to Co	orrection:	_	Assessed	After Correctio	n:	_	
CL	Land	Imp	Total	CL	Land	Imp	Total	Net Change
EM	0	0	0	EM	0	0	0	0
OR _	243	441	684	OR	0	0	0	-684
Total	243	441	684	Total	0	0	0	-684
SDX			0	SDX			0 S I	OX 0
(Comment: 20	 23-1441-TX Purs	uant 79-201 a	Second				
				CI EDI	SECTION (Tax	Fob 20	6 2024 10:57AM I	Mia Chairez Order to Prir
Tax Prior t	o Correction					<u> </u>	0 2024 10.37 AIVI I	Net Change
_evy <u>125.</u>		Gen Tax	<u>85.52</u>	lax Aπer Levy <u>12</u>	Correction 25 03500	Sen Tax	0.00	-85.52
						SDX \$		0.00
		SDX \$	<u>0.00</u>			SDV A	<u>0.00</u> I	<u>0.00</u>
DX Tax D	ollars	·	0.00 85.52	SDX Tax	Dollars	3DX \$	0.00 0.00	<u>-85.52</u>
	oollars	·		SDX Tax	Dollars	3DA \$		
		·			Dollars			
Net Chang	Comment:			TREASURE		mmary)		
Net Chang	Comment: ge in Assessed v		85.52	TREASURE -684 1	R SECTION (Su Type of Correction Correction Code	mmary) on <u>Abate</u> BO		
Net Chang no SDX ir Applicable	Comment: ge in Assessed volumence) ge Mill Levy	 Value	85.52 125.	TREASURE -684 1 03500 1	R SECTION (Su Type of Correction Correction Code Tax Statement #	mmary) on Abate BO 160		
Net Chang (no SDX ir Applicable Net Chang	Comment: ge in Assessed volumence) e Mill Levy ge in Levied Tax	Value Dollars	85.52 125.	TREASURE -684 1 0 03500 1 -85.52 0	R SECTION (Su Type of Correction Correction Code Tax Statement #	mmary) on Abate BO 160	0.00	
Net Chang no SDX in Applicable Net Chang	Comment: ge in Assessed V fluence) Mill Levy ge in Levied Tax ge in SDX Exem	Value Dollars ption	85.52 125.	TREASURE -684 1 03500 1 -85.52 0 0.00	R SECTION (Su Type of Correction Correction Code Tax Statement #	mmary) on Abate BO 160 01 GARDEN CITY	0.00	
Net Chang (no SDX ir Applicable Net Chang Net Chang	Comment: ge in Assessed Valuence) Mill Levy ge in Levied Tax ge in SDX Exem ge in Total Tax D	Value Dollars ption	85.52 125.	TREASURE -684 03500 1 -85.52 0.00 -85.52	R SECTION (Surveyed of Correction Code Fax Statement # Owner CITY OF PO BOX	mmary) on Abate BO 160 01 GARDEN CITY	0.00	
Net Chang no SDX ir Applicable Net Chang Net Chang	Comment: ge in Assessed Valuence) Mill Levy ge in Levied Tax ge in SDX Exem ge in Total Tax D	Value Dollars ption	85.52 125.	TREASURE -684 1 03500 1 -85.52 0 0.00	R SECTION (Surveyed of Correction Code Fax Statement # Owner CITY OF PO BOX	mmary) on Abate BO 160 01 GARDEN CITY 998	0.00	
Net Chang no SDX in Applicable Net Chang Net Chang Net Chang	Comment: ge in Assessed Valuence) Mill Levy ge in Levied Tax ge in SDX Exem ge in Total Tax D	Value Dollars ption	85.52 125.	TREASURE -684 03500 1 -85.52 0.00 -85.52	R SECTION (Surveyed of Correction Code Fax Statement # Owner CITY OF PO BOX	mmary) on Abate BO 160 01 GARDEN CITY 998	0.00	
Net Chang Ino SDX in Applicable Net Chang Net Chang Net Chang Refund An	comment: ge in Assessed V iffluence) e Mill Levy ge in Levied Tax ge in SDX Exem ge in Total Tax D nount	Value Dollars ption	85.52 125.	TREASURE -684 03500 1 -85.52 0.00 -85.52	R SECTION (Surveyed of Correction Code Fax Statement # Owner CITY OF PO BOX	mmary) on Abate BO 160 01 GARDEN CITY 998	0.00	
Net Chang Ino SDX in Applicable Net Chang Net Chang Net Chang Refund An	comment: ge in Assessed V iffluence) e Mill Levy ge in Levied Tax ge in SDX Exem ge in Total Tax D nount	Value Dollars ption	85.52 125.	TREASURE -684 03500 1 -85.52 0.00 -85.52	R SECTION (Surveyed of Correction Code Fax Statement # Owner CITY OF PO BOX	mmary) on Abate BO 160 01 GARDEN CITY 998	0.00	

TAX ROLL CORRECTION - REAL ESTATE

Printed by / Date Time

AAELT014

mchairez 2/26/2024 10:57:23AM

Taxpayer CITY00001 CITY OF GARDEN CITY System Control # 2024000112 User Control# 2024000112 Tax Year 2023

Quick Ref. R5623

Tract #

CAMA# <u>272-04-0-00-01-011-00-0-01</u>

Type of Correction Abate

PO BOX 998

GARDEN CITY, KS 67846-0998

Approved by Commission:

Attest by County Clerk:

Tax Unit 85 GC 457 DD2 Parcel 2720400001011000

S04, T24, R32W, ACRES 2.34, TR BEG 430.57` N SE COR TH N 358` TH W 235.8` TH SWLY

			Parcel 2720 USD USE			<u>000</u>		25` TH S 386 POB	`TH E 217.8` TH NELY 57` TO
heck Pa	ayable to: <u>CITY</u>	OF GARDEN CI	ΓY			Property Lo	cation 2740	N Jennie Barker	RD - Garden City, KS 67846
				Α	PPRAIS	ER SECTION (Valu	ue) <u>Feb 20</u>	2024 2:56PM S	Sondra Kendall Approved
Ap	praised Prior to	Correction:			Apprais	ed After Correction	on:		
CL	Land	Imp	Total		CL	Land	Imp	Total	Net Change
:M	0	0	0		EM	3,510	14,410	17,920	17,920
R	3,510	14,410	17,920		OR	0	0	0	-17,920
otal _	3,510	14,410	17,920	I	Total	3,510	14,410	17,920	0
Ass	essed Prior to C	orrection:			Assesse	d After Correction	1:		
L	Land	Imp	Total		CL	Land	lmp	Total	Net Change
Μ	0	0	0	ا ا	EM _	0	0	0	0
R _	1,053	4,323	5,376	'	OR _	0	0	0	-5,376
otal _	1,053	4,323	5,376	Ι.	Total _	0	0	0	-5,376
DX			0	:	SDX			0 S	DX 0
	Comment: 20	<u></u> 23-1442-TX Purs	 suant 79-201 a	Sec	cond		_		
DX Tax	Dollars	SDX \$ 	<u>0.00</u> <u>665.76</u>	 	SDX Ta	x Dollars	SDX \$	0.00 0.00	<u>0.00</u> -665.76
	Comment:			•				'	
				TR	REASUR	ER SECTION (Sur	nmary)		
	nge in Assessed	Value		<u>-5,3</u>	<u>376</u>	Type of Correctio			
	influence) le Mill Levy		123	.838	300	Correction Code Tax Statement #	<u>BO</u> 3788		
	nge in Levied Tax	c Dollars		-665		Owner CITY0000			
	nge in SDX Exem		_		.00	CITY OF C	GARDEN CITY	<u>,</u> -	
let Chan	nge in Total Tax [Dollars	=	-665	<u>.76</u>	PO BOX S	9 <u>98</u> CITY, KS 6784	16_0008	
Refund A	Amount			<u>665</u>	.76	GARDEN	<u> </u>	+U-U33U	
	Comment:								
By orde	er of the Board o	f County Comm	issioners of	<u> </u>	nney Co	unty		, Kansas.	
(Per K.S	S.A. 79-1475, 79-	1701, 79-1701a,	and 79-1702)						(Date)

TAX ROLL CORRECTION - REAL ESTATE AAELT014

Printed by / Date Time mchairez 2/26/2024 10:57:23AM

Taxpayer CITY00001

System Control #

2024000113

CITY OF GARDEN CITY

User Control# 2024000113 **CAMA #** 275-22-0-00-01-004-00-0-01 Tax Year 2023

Tract #

Type of Correction Abate

Quick Ref. R13138 Renick's Subdivision, S22, T24, R32W, Lot 06 -

07, ACRES 0.34, S 105'

PO BOX 998

GARDEN CITY, KS 67846-0998

Tax Unit 100 GC 457 SD1

Parcel <u>2752200001004000</u>

USD USD 457

			USD USI	<u>D 4</u>	<u>.57</u>						
Check F	Payable to: CI	TY OF GARDEN C	<u>ITY</u>			Property	/ Location	4624 E Hwy 50 -	Garder	n City, KS 67846	
					APPRAI	SER SECTION (Value)	Feb 20 2024 3:06F	PM Son	dra Kendall Approved	
A	ppraised Prior	to Correction:			Apprai	sed After Corre	ction:				
CL	Land	Imp	Total		CL	Land	lm	p Total		Net Change	
EM	0	0	0		EM	510	5,7	30 6,240		6,240	
OR	510	5,730	6,240	1	OR	0		0 0		-6,240	
Total	510	5,730	6,240	١	Total	510	5,7	30 6,240		0	
As	sessed Prior to	Correction:	_		Assess	sed After Correc	tion:				
CL	Land	Imp	Total		CL	Land	lmp	Total		Net Change	
EM	0	0	0	I	EM	0		0 0	I	0	
OR	153	1,719	1,872	İ	OR	0		0 0	i	-1,872	
Total	153	1,719	1,872	İ	Total	0		0 0	İ	-1,872	
SDX			0		SDX			0	SDX	0	
	Comment:	2023-1443-TX Pui	suant 79-201 a	S	econd						
					CLE	RK SECTION (T	ax)	Feb 26 2024 10:57	7AM Mi	a Chairez Order to Print	
Tax Pric	or to Correction	ı			Tax Af	ter Correction				Net Change	
Levy 1	24. <u>90500</u>	Gen Tax	233.82	I	Levy	124.90500	Gen Tax	0.00	1	<u>-233.82</u>	
		SDX \$	0.00	ļ			SDX \$	0.00		0.00	
SDX Tax	x Dollars		233.82		SDX T	ax Dollars		0.00		<u>-233.82</u>	
	Comment:			'					'		
				1	REASU	RER SECTION (Summary)				
Net Cha	inge in Assess	ed Value		<u>-1</u>	<u>,872</u>	Type of Corre	ction Abate	2			
(no SDX	(influence)					Correction Co	de <u>BO</u>				

Applicable Mill Levy 124.90500 Net Change in Levied Tax Dollars -233.82

Tax Statement # 5325 Owner CITY00001

CITY OF GARDEN CITY

PO BOX 998

GARDEN CITY, KS 67846-0998

-233.82

0.00

Refund Amount 233.82

Comment:

Net Change in SDX Exemption

Net Change in Total Tax Dollars

By order of the Board of County Commissioners of (Per K.S.A. 79-1475, 79-1701, 79-1701a, and 79-1702)	Finney County	, Kansas.	(Date)
Approved by Commission:			
Attest by County Clerk:			

PO BOX 998

TAX ROLL CORRECTION - REAL ESTATE AAELT014

Printed by / Date Time mchairez 2/26/2024 10:57:23AM

Taxpayer GARD00333 **GARDEN CITY CITY OF**

Approved by Commission:

Attest by County Clerk:

System Control #

2024000114

User Control# 2024000114 **CAMA#** <u>272-04-0-00-04-001-00-0-01</u> **Tax Year** 2022 Tract #

<u>0 07600 11020</u> Type of Correction Abate

Quick Ref. R5642

Northeast Business Center 1st, S04, T24, R32W, BLOCK 02, PARCEL 4

SARDEN	<u>CITY, KS 67846</u>	-0998	Tax Unit 2	GARDEN	CITY DD2			siness Center 1st, S04, T24, R3
			Parcel 2720 USD USD	04000040010 0 457	000		BLOCK 02, P	ARCEL 4
heck Pa	yable to: GAR	DEN CITY CITY	<u>OF</u>		Property L	ocation Labra	ador BLVD - Gar	den City, KS 67846
				APPRAISE	R SECTION (Va	lue) Feb 20) 2024 3:21PM S	Sondra Kendall Approved
Ар	praised Prior to	Correction:		Appraise	ed After Correcti	on:		
CL	Land	Imp	Total	CL	Land	Imp	Total	Net Change
EM	0	0	0	EM	3,240	0	3,240	3,240
/U _	3,240	0	3,240	VU	0	0	0	-3,240
otal	3,240	0	3,240	Total	3,240	0	3,240	0
Asse	essed Prior to C	Correction:		Assesse	d After Correction	n:		
CL	Land	Imp	Total	CL	Land	Imp	Total	Net Change
EM	0	0	0	I EM _	0	0	0	0
/U _	389	0	389	I ^{VU} _	0	0	0	-389
Total	389	0	389	Total	0	0	0	-389
DX _			0	SDX			0 s	DX 0
	Comment: 20	– 023-1444-TX Pui	suant 79-201 a	Second		_		
				CLER	K SECTION (Tax	() <u>Feb 2</u>	<u>6 2024 10:57AM</u>	Mia Chairez Order to Print
ax Prior evy <u>166</u>	to Correction	Gen Tax	<u>64.86</u>		r Correction			Net Change
-evy <u>100</u>	<u>5.73000</u>			Levy <u>1</u> 	<u>66.73000</u>	Gen Tax	0.00	<u>-64.86</u>
ODV Tour	Dellana	SDX \$	0.00	 CDV T	. Dallana	SDX \$	0.00	0.00
	Dollars		<u>64.86</u>	SDX lax	Dollars		0.00	<u>-64.86</u>
	Comment:							
				TREASURE	ER SECTION (Su	ımmary)		
	ge in Assessed	Value			Type of Correcti			
	influence) le Mill Levy		166		Correction Code Tax Statement #			
	ge in Levied Ta	x Dollars			Owner GARD00			
	ge in SDX Exen			0.00		N CITY CITY OF	<u>-</u>	
	ge in Total Tax	-		-64.86	PO BOX		46 0000	
Refund A	-			64.86	<u>GARDE</u>	N CITY, KS 6784	<u>40-U998</u>	
	Comment							
	Comment:							
By orde	er of the Board o	of County Comn	nissioners of	Finney Cou	ınty		, Kansas.	
-		-1701, 79-1701a,					,	(Date)

TAX ROLL CORRECTION - REAL ESTATE AAELT014

Printed by / Date Time mchairez 2/26/2024 10:57:23AM

Taxpayer GARD00333

System Control #

GARDEN CITY CITY OF

User Control # 2024000115 CAMA # 272-04-0-00-04-001-00-0-01

Tract # 0 07600 11020 **Type of Correction** Abate

PO BOX 998

GARDEN CITY, KS 67846-0998

Tax Unit 2 GARDEN CITY DD2

Quick Ref. R5642 Northeast Business Center 1st, S04, T24, R32W,

BLOCK 02, PARCEL 4

				ΔΡΕ	RAISER SECTION (Va	alue) Feb 21	2024 11:07AM 9	Sondra Kendall Approved
							2024 TI.OTAW	Boridra Rendali Approved
	praised Prior to		Tatal		oraised After Correct		Tatal	Not Change
CL ≣M	Land	Imp	Total	0		lmp	Total	Net Change
-IVI — /U	3,240		3 240	E	<u> </u>	0 _	3,240	-3,240 -3,240
_			3,240	ı				
otal —	3,240	0	3,240	To	al 3,240	0	3,240	0
	essed Prior to Co	orrection:		As	essed After Correcti	on:		
CL	Land	Imp	Total	C	Land	Imp	Total	Net Change
EM			0	l EV			0	0
/U _	389		389	l VL			0	-389
Total	389	0	389	То	ol	0	0	-389
SDX			0	SE	(0 s	DX 0
	Comment: 20	— 23-1444-TX Purs	uant 79-201 a	Seco	d	_		
evy <u>161</u>	to Correction 1.55100 (Gen Tax SDX \$	62.84 0.00		x After Correction yy 161.55100	Gen Tax SDX \$	0.00 0.00	Net Change <u>-62.84</u> <u>0.00</u>
SDX Tax I	Dollars		<u>62.84</u>	S	X Tax Dollars	-	0.00	<u>-62.84</u>
	Comment:						•	
				TRE	SURER SECTION (S	ummary)		
no SDX i	ge in Assessed \ influence) le Mill Levy	Value	<u>161</u>	<u>-389</u> .55100	Type of Correct Correction Cod Tax Statement	е <u>ВО</u>		
Net Chan	ge in Levied Tax	Dollars		<u>-62.8</u>	Owner GARD0			
	ge in SDX Exem			0.00	GARDE PO BO	N CITY CITY OF	-	
	ge in Total Tax D	ollars		<u>-62.8</u>		<u> </u>	16-0998	
Refund A	mount			62.84				
	_							
	Comment:							

By order of the Board of County Commissioners of Finney County , Kansas. (Per K.S.A. 79-1475, 79-1701, 79-1701a, and 79-1702) (Date)

Approved by Commission:

Attest by County Clerk:

TAX ROLL CORRECTION - REAL ESTATE AAELT014

Printed by / Date Time mchairez 2/26/2024 10:57:23AM

Taxpayer GARD00333

 System Control #
 2024000116

 User Control #
 2024000116

Tax Year 2022

GARDEN CITY CITY OF

CAMA # 272-04-0-00-02-007-00-0-01

Tract # <u>0 07600 1103C</u> **Type of Correction** <u>Abate</u>

PO BOX 998

Tax Unit 2 GARDEN CITY DD2

Quick Ref. R5630

<u>GARDEN CITY, KS 67846-0998</u>

Parcel 2720/00002007000

Northeast Business Center 1st, S04, T24, R32W, BLOCK 03, PARCEL 5

				04000020070 0 457	<u>00</u>			
heck Pa	yable to: GARE	DEN CITY CITY	<u>OF</u>		Property Lo	ocation Labra	ador BLVD - Gar	den City, KS 67846
				APPRAISE	R SECTION (Val	ue) <u>Feb 20</u>	2024 3:26PM S	Sondra Kendall Approved
Арј	praised Prior to	Correction:		Appraise	ed After Correction	on:		
CL	Land	Imp	Total	CL	Land	lmp	Total	Net Change
EM	0	0	0	EM	3,240	0	3,240	3,240
V U	3,240	0	3,240	VU	0	0	0	-3,240
Total	3,240	0	3,240	Total	3,240	0	3,240	0
Asse	essed Prior to C	orrection:		Assessed	d After Correctio	n:		
CL	Land	Imp	Total	CL	Land	Imp	Total	Net Change
EM	0	0	0	I EM _	0	0	0	0
νυ <u> </u>	389	0	389	I VU _	0	0	0	-389
Total	389	0	389	Total	0	0	0	-389
SDX			0	SDX			0 \$	DX 0
	Comment: 20	– 23-1445-TX Pur	 suant 79-201 a	Second		_		
_evy <u>166</u>	<u>5.73000</u>	Gen Tax SDX \$	64.86 0.00	Levy <u>1</u> (66.73000 G	Sen Tax SDX \$	0.00 0.00	<u>-64.86</u> 0.00
Levy 166	<u>73000</u>			Levy <u>1</u>	<u>66.73000</u> G		- :	
SDX Tax I	Dollars		<u>64.86</u>	SDX Tax	Dollars	ODA	0.00	-64.8 <u>6</u>
	Comment:			I				
				TREASURE	R SECTION (Su	mmarv)		
Net Chan	ge in Assessed	Value			Type of Correction			
(no SDX i	•				Correction Code			
Applicabl	e Mill Levy		<u>166</u>	.73000	Tax Statement #	<u>2543</u>		
Net Chan	ge in Levied Tax	Dollars		<u>-64.86</u>	Owner GARD00			
Net Chan	ge in SDX Exem	ption		0.00		I CITY CITY OF	<u>-</u>	
Net Chan	ge in Total Tax D	Dollars		<u>-64.86</u>	PO BOX GARDEN	<u>998</u> I CITY, KS 6784	16-0998	
Refund A	mount			<u>64.86</u>	ONNE	10111, 110 010-	10 0000	
	Comment:							
By orde	r of the Board o	f County Comm	issioners of	Finney Cou	ntv		, Kansas.	
-	s.A. 79-1475, 79-	-					,	(Date)
(Per K.S	5.A. 79-1475, 79-	1701, 79-1701a,	and 79-1702)					(Date)

By order of the Board of County	Commissioners of	Finney County	, Kansas.	
(Per K.S.A. 79-1475, 79-1701, 79-	-1701a, and 79-1702)			(Date)
Approved by Commission:				
_				
Attest by County Clerk:				
Attest by County Clerk:				

TAX ROLL CORRECTION - REAL ESTATE AAELT014

Printed by / Date Time mchairez 2/26/2024 10:57:23AM

Taxpayer GARD00333

System Control #

GARDEN CITY CITY OF

User Control # 2024000117

Tract # 0 07600 11030

Type of Correction Abate

CAMA # 272-04-0-00-02-007-00-0-01

Quick Ref. R5630

<u>PO BOX 998</u> GARDEN CITY, KS 67846-0998

Approved by Commission:

Attest by County Clerk:

Tax Unit 2 GARDEN CITY DD2

Northeast Business Center 1st, S04, T24, R32W,

Parcel 2720400002007000

BLOCK 03, PARCEL 5

			APPRAIS	ER SECTION (Val	lue) <u>Feb 21</u>	2024 10:56AI	M Sondra Kendall Approve
Appraised Prior to C	orrection:		Apprais	ed After Correcti	on:		
CL Land	Imp	Total	CL	Land	lmp	Total	Net Change
EM 0	0	0	EM	3,240	0	3,240	3,240
U 3,240	0	3,240	VU		0	0	-3,240
otal 3,240	0	3,240	Total	3,240	0	3,240	0
Assessed Prior to Cor	rection:		Assesse	d After Correctio	n:		
L Land	lmp	Total	CL	Land	lmp	Total	Net Change
M 0	0	0	I ^{EM}	0	0	0	0
/U 389	0	389	' vu =	0	0	0	-389
otal 389	0	389	Total	0	0	0	-389
DX		0	SDX			0	SDX 0
Comment: 2023	— 3-1445-TX Purs	 suant 79-201 a	Second				
	en Tax	62.84	Levy ₋ 	<u>161.55100</u> G	Sen Tax	0.00	<u>-62.84</u>
	SDX \$	0.00 62.84	 	x Dollars	SDX \$	0.00 0.00 0.00	<u>-62.84</u> 0.00 <u>-62.84</u>
		0.00	 			0.00	0.00
DX Tax Dollars		0.00	 SDX Ta:		SDX \$	0.00	0.00
Comment:	SDX \$	0.00	 SDX Ta:	x DollarsER SECTION (Su	SDX \$ mmary) on Abate	0.00	0.00
Comment: let Change in Assessed Vano SDX influence)	SDX \$	0.00 62.84	SDX Ta: TREASUR -389	x DollarsER SECTION (Su Type of Correction Correction Code	mmary) on Abate BO	0.00	0.00
Comment: Comment: Net Change in Assessed Vano SDX influence) Applicable Mill Levy	SDX \$	0.00 62.84	SDX Ta	x DollarsER SECTION (Su	mmary) on Abate BO 14866	0.00	0.00
SDX Tax Dollars	SDX \$ slue	0.00 62.84	SDX Ta: TREASUR -389 .55100	ER SECTION (Su Type of Correction Correction Code Tax Statement # Owner GARD00 GARDEN	mmary) on Abate BO 14866 333	0.00 0.00	0.00
Comment: Comment: Net Change in Assessed Vano SDX influence) Applicable Mill Levy Net Change in Levied Tax D	SDX \$ alue Pollars	0.00 62.84 161	TREASUR -389 -55100 -62.84	ER SECTION (Su Type of Correction Correction Code Tax Statement # Owner GARDOO GARDEN PO BOX	mmary) on Abate BO 14866 333 I CITY CITY OF	0.00 0.00	0.00
Comment: Comment: Net Change in Assessed Vaino SDX influence) Applicable Mill Levy Net Change in Levied Tax D	SDX \$ alue Pollars	0.00 62.84 161	TREASUR -389 .55100 -62.84 0.00	ER SECTION (Su Type of Correction Correction Code Tax Statement # Owner GARDOO GARDEN PO BOX	mmary) on Abate BO 14866 333	0.00 0.00	0.00
Comment: Comment: Net Change in Assessed Vano SDX influence) Applicable Mill Levy Net Change in Levied Tax Elet Change in SDX Exempt	SDX \$ alue Pollars	0.00 62.84 161	TREASUR -389 -55100 -62.84 0.00 -62.84	ER SECTION (Su Type of Correction Correction Code Tax Statement # Owner GARDOO GARDEN PO BOX	mmary) on Abate BO 14866 333 I CITY CITY OF	0.00 0.00	0.00
Comment: Comment: Net Change in Assessed Vano SDX influence) Applicable Mill Levy Net Change in Levied Tax Det Change in SDX Exempt Net Change in Total Tax Do	SDX \$ alue Pollars	0.00 62.84 161	TREASUR -389 -55100 -62.84 0.00 -62.84	ER SECTION (Su Type of Correction Correction Code Tax Statement # Owner GARDOO GARDEN PO BOX	mmary) on Abate BO 14866 333 I CITY CITY OF	0.00 0.00	0.00
Comment: Comment: Net Change in Assessed Vano SDX influence) Applicable Mill Levy Net Change in Levied Tax Det Change in SDX Exempt Net Change in Total Tax Do	SDX \$ slue Oollars tion Ilars	0.00 62.84	TREASUR -389 -55100 -62.84 0.00 -62.84	ER SECTION (Su Type of Correction Correction Code Tax Statement # Owner GARDON GARDEN PO BOX GARDEN	mmary) on Abate BO 14866 333 I CITY CITY OF	0.00 0.00	<u>0.00</u> <u>-62.84</u>

Taxpayer GARD00333

GARDEN CITY CITY OF

TAX ROLL CORRECTION - REAL ESTATE

Printed by / Date Time mchairez 2/26/2024 10:57:23AM

AAELT014

System Control #

2024000118

User Control# 2024000118 **CAMA#** <u>272-04-0-00-02-005-00-0-01</u> **Tax Year** 2022

Tract # 0 07600 11030 Type of Correction Abate

Quick Ref. R5628

Northeast Business Center 1st, S04, T24, R32W, BLOCK 03, ACRES 0.28, PARCEL 1

PO BOX 998

GARDEN CITY, KS 67846-0998

Tax Unit 2 **GARDEN CITY DD2** Parcel 2720400002005000

				-	APPRAISE	R SECTION (Valu	ie) Feb 20	2024 4:14P	M Sond	ra Kendall Approved
۸n	praised Prior to C	orroction:			Annraise	d After Correction				
CL Ap	Land	Imp	Total	ı	CL	Land	Imp	Total	ı	Net Change
ΞM	0	0	0	 	EM	980	0	980	ı I	980
/U —	980	0	980	i	VU -			0	' - i	-980
— Total	980	0	980	i	Total	980	0	980	· -	0
Asse	essed Prior to Cor	rection:			Assessed	After Correction			_	
CL	Land	Imp	Total	I	CL	Land	Imp	Total	I	Net Change
ΞM	0	0	0	İ	EM	0	0	0	1	0
/U _	118	0	118		VU _	0	0	0		-118
Total	118	0	118		Total	0	0	0		-118
SDX			0		SDX			0	SDX	0
	Comment: 2023	— 3-1446-TX Purs	 uant 79-201 a	Se	cond					
evy <u>166</u>		en Tax	<u>19.68</u>				en Tax	0.00		Net Change -19.68
		SDX \$	0.00	į			SDX \$	0.00	ļ	0.00
SDX Tax	Dollars		<u>19.68</u>		SDX Tax	Dollars		0.00	 	<u>-19.68</u>
	Comment:									
				T	REASURE	R SECTION (Sun	nmary)			
						(0.000				
Net Chan	ge in Assessed Va	alue		=		Type of Correctio				
Net Chan no SDX i	ge in Assessed Va influence) le Mill Levy	alue	<u>166</u>				n <u>Abate</u> <u>BO</u> <u>11684</u>			
Net Chan no SDX i Applicabl	nfluence)		<u>166</u>	.73	000	Type of Correctio	<u>BO</u> 11684			
Net Chan no SDX i Applicabl	nfluence) le Mill Levy	Dollars	<u>166</u>	5.73 -19	000	Type of Correction Code Tax Statement # Owner GARD003 GARDEN	<u>BO</u> <u>11684</u> <u>33</u> CITY CITY OF	:		
Net Chan no SDX i Applicabl Net Chan	influence) le Mill Levy ge in Levied Tax [Dollars tion	<u>166</u>	5.73 -19	000 9.68	Type of Correction Code Tax Statement # Owner GARD003 GARDEN PO BOX 9	BO 11684 33 CITY CITY OF			
Net Chan no SDX i Applicabl Net Chan	influence) le Mill Levy ge in Levied Tax I ge in SDX Exemp ge in Total Tax Do	Dollars tion	<u>166</u>	5.73 -19 (0000 - 9.68 0	Type of Correction Code Tax Statement # Owner GARD003 GARDEN PO BOX 9	<u>BO</u> <u>11684</u> <u>33</u> CITY CITY OF			
Net Chan no SDX i Applicabl Net Chan Net Chan Net Chan Refund A	influence) le Mill Levy ge in Levied Tax I ge in SDX Exemp ge in Total Tax Do	Dollars tion	<u>166</u>	5.73 -19 (0000 - 000 0000 - 000 0000 - 000	Type of Correction Code Tax Statement # Owner GARD003 GARDEN PO BOX 9	BO 11684 33 CITY CITY OF			
Net Chan no SDX i Applicabl Net Chan Net Chan Net Chan Refund A	influence) le Mill Levy ge in Levied Tax I ge in SDX Exempt ge in Total Tax Do mount	Dollars tion	<u>166</u>	5.73 -19 (0000 - 000 0000 - 000 0000 - 000	Type of Correction Code Tax Statement # Owner GARD003 GARDEN PO BOX 9	BO 11684 33 CITY CITY OF			
Net Chan no SDX i Applicabl Net Chan Net Chan Net Chan Refund A	influence) le Mill Levy ge in Levied Tax I ge in SDX Exempt ge in Total Tax Do mount	Dollars tion	<u>166</u>	5.73 -19 (0000 - 000 0000 - 000 0000 - 000	Type of Correction Code Tax Statement # Owner GARD003 GARDEN PO BOX 9	BO 11684 33 CITY CITY OF			
Net Chan no SDX i Applicabl Net Chan Net Chan Refund A	influence) le Mill Levy ge in Levied Tax I ge in SDX Exempt ge in Total Tax Do mount	Dollars tion bllars County Commi	ssioners of	-19 -19 -19 -19	0000 - 000 0000 - 000 0000 - 000	Type of Correction Code Tax Statement # Dwner GARD003 GARDEN PO BOX 9 GARDEN	BO 11684 33 CITY CITY OF		s	(Date)

By order of the Board of County Commissioners of	Finney County	, Kansas.	
(Per K.S.A. 79-1475, 79-1701, 79-1701a, and 79-1702)			(Date)
Approved by Commission:			
Attest by County Clerk:			

TAX ROLL CORRECTION - REAL ESTATE AAELT014

Printed by / Date Time mchairez 2/26/2024 10:57:23AM

Taxpayer GARD00333

System Control #

2024000119

GARDEN CITY CITY OF

User Control# 2024000119 **CAMA#** <u>272-04-0-00-02-005-00-0-01</u> **Tax Year** 2023 Tract # <u>0 07600 11030</u>

Type of Correction Abate

Quick Ref. R5628

PO BOX 998

GARDEN CITY, KS 67846-0998

Tax Unit 2 **GARDEN CITY DD2** Northeast Business Center 1st, S04, T24, R32W, BLOCK 03, ACRES 0.28, PARCEL 1

	yable to: GARD		<u></u>		11000119	2101	Labrador BEVB	- Garden City, KS 67846
				APPRA	ISER SECTION (Va	lue) <u>Feb 20</u>	2024 4:17PM S	Sondra Kendall Approved
Арр	raised Prior to	Correction:		Appr	aised After Correct	ion:		
CL	Land	Imp	Total	CL	Land	Imp	Total	Net Change
:M	0	0	0	EM	1,120	0	1,120	1,120
′U	1,120	0	1,120	VU	0	0	0	-1,120
otal	1,120	0	1,120	Total	1,120	0	1,120	0
Asse	ssed Prior to Co	orrection:	_	Asses	ssed After Correction	 on:	_	
CL	Land	Imp	Total	CL	Land	Imp	Total	Net Change
EM	0	0	0	EM	0	0	0	0
/U	134	0	134	VU	0	0	0	-134
otal	134	0	134	Total	0	0	0	-134
DX			0	SDX			0 S	SDX 0
	Comment: 20	— 23-1446-TX Purs	 uant 79 - 201 a	Second		_	<u> </u>	
ax Prior to	to Correction	Gen Tax	<u>21.66</u>	Tax A	After Correction 161.55100	Gen Tax	<u>0.00</u>	Mia Chairez Order to Prin Net Change -21.66
•		SDX \$	0.00	Levy 	101.33100	SDX \$	0.00	0.00
DX Tax E	ollars	·	21.66	SDX	Tax Dollars	·	0.00	<u>-21.66</u>
(Comment:			l			<u> </u>	
				TREASI	JRER SECTION (Su	ımmarv)		
no SDX ii	ge in Assessed \ nfluence) e Mill Levy	Value	<u>161</u>	<u>-134</u> .55100	Type of Correction Code Tax Statement #	<u>BO</u>		
let Chanç	ge in Levied Tax	Dollars		<u>-21.66</u>	Owner GARD00	0333		
let Chanç	ge in SDX Exem	ption		0.00	GARDE PO BOX	N CITY CITY OF	: -	
let Chanç	ge in Total Tax D	ollars		<u>-21.66</u>	<u></u>	<u>. 998</u> N CITY, KS 6784	<u> 16-0998</u>	
Refund Ar	nount			<u>21.66</u>				
	Comment:							
	- ·							

(Per K.S.A. 79-1475, 79-1701, 79-1701a, and 79-1702)

(Date)

Approved by Commission:

Attest by County Clerk:

TAX ROLL CORRECTION - REAL ESTATE AAELT014

Printed by / Date Time mchairez 2/26/2024 10:57:23AM

Taxpayer GARD00333

GARDEN CITY CITY OF

 System Control #
 2024000120

 User Control #
 2024000120

 CAMA #
 275-16-0-40-03-010-00-0-01

 Tax Year
 2022

 Tract #
 0 07893 011

 Type of Correction Abate

PO BOX 998

GARDEN CITY, KS 67846-0998

Attest by County Clerk:

Tax Unit 1 GARDEN CITY

Parcel <u>2751604003010000</u>

USD <u>USD 457</u>

Quick Ref. R13116

MCNAUGHTON'S SECOND REPLAT---550. S16, T24, R32W, BLOCK 01, Lot 09 - 12,

ACRES 1.23

				AP	PRAISE	R SECTION (Va	lue) Feb 20	2024 4:38P	M Sondr	a Kendall Appro
Ap	praised Prior t	o Correction:		4	ppraise	d After Correct	ion:			
CL	Land	Imp	Total	1 '	CL	Land	lmp	Total		Net Change
CU	9,420	283,430	292,850	(CU	0	0	0		-292,850
M _	0	0	0	E	EM -	13,520	283,430	296,950	_	296,950
/U _	4,100	0	4,100	\	/U _	0	0	0	_	-4,100
otal	13,520	283,430	296,950	1	otal	13,520	283,430	296,950	I _	0
Ass	essed Prior to	Correction:		Α	ssessed	After Correction	on:			
CL	Land	Imp	Total	0	L	Land	Imp	Total		Net Change
U _	2,355	70,858	73,213	l C	U _	0	0	0	Ι.	-73,213
ΞM	0	0	0	E	М	0	0	0		0
/U _	492	0	492	V	U _	0	0	0		-492
otal	2,847	70,858	73,705	To	otal	0	0	0		-73,705
SDX		_	0	S	DX		_	0	SDX	0
	Comment: 2	<u>–</u> 2023-1447-TX Pur	 suant 79-201 a	Seco	<u>nd</u>		_		-	
ıx Prior	to Correction			7		CSECTION (Tax Correction	() <u>Feb 2</u>	6 2024 10:57	AM Mia (Chairez Order to Net Change
evy <u>16</u>	5.04300	Gen Tax	12,164.50				Gen Tax	0.00	I	<u>-12,164.50</u>
		SDX \$	0.00	į			SDX \$	0.00	į	0.00
DV T	Dollars		12,164.50	{	DX Tax	Dollars		0.00	 	<u>-12,164.50</u>
JX Tax				I						
DX IAX	Comment:									
	Comment:			TRE	ASURE	R SECTION (Si	ımmary)			
	Comment:			TRE		R SECTION (Si				
let Chan	ge in Assessed	d Value		73,70	<u>15</u> T	ype of Correct Correction Cod	on <u>Abate</u> e <u>BO</u>			
let Chan no SDX pplicab	ge in Assessed influence) le Mill Levy		<u>165.</u>	73,70	15 1 00 1	ype of Correct Correction Cod ax Statement #	ion <u>Abate</u> e <u>BO</u> ± 5298			
let Chan no SDX Applicab let Chan	ge in Assessed influence) le Mill Levy ge in Levied Ta	ax Dollars	<u>165.</u>	73,70 .0430 164.5	0 <u>5</u> 1 0 <u>0</u> 1	ype of Correct correction Cod ax Statement #	6on Abate BO 5298	=		
Net Chan no SDX Applicab Net Chan	ge in Assessed influence) le Mill Levy ge in Levied Ta ge in SDX Exe	ax Dollars mption	<u>165.</u> -12,	73,70 .0430 164.5	5 1 60 1 60 0	ype of Correct correction Cod ax Statement #	on Abate BO 5298 N CITY CITY O	<u> </u>		
let Chan no SDX Applicab let Chan let Chan	ge in Assessed influence) le Mill Levy ge in Levied Ta ge in SDX Exe ge in Total Tax	ax Dollars mption	<u>165.</u> -12,	73,70 .0430 164.5 0.0	50 C	ype of Correct Correction Cod Cax Statement # Owner GARDO GARDE PO BOX	on Abate BO 5298 N CITY CITY O	_		
let Chan no SDX pplicab let Chan let Chan	ge in Assessed influence) le Mill Levy ge in Levied Ta ge in SDX Exe ge in Total Tax	ax Dollars mption	<u>165.</u> -12,	73,70 .0430 164.5	50 C	ype of Correct Correction Cod Cax Statement # Owner GARDO GARDE PO BOX	ion Abate BO 5298 N CITY CITY OF	_		
let Chan no SDX Applicab let Chan let Chan	ge in Assessed influence) le Mill Levy ge in Levied Ta ge in SDX Exe ge in Total Tax	ax Dollars mption	<u>165.</u> -12,	73,70 .0430 164.5 0.0	50 C	ype of Correct Correction Cod Cax Statement # Owner GARDO GARDE PO BOX	ion Abate BO 5298 N CITY CITY OF	_		
Net Chan Ino SDX Applicab Net Chan Net Chan Net Chan Refund A	ge in Assessed influence) le Mill Levy ge in Levied Ta ge in SDX Exe ge in Total Tax mount Comment:	ax Dollars mption	165. -12, -12, 12,	73,70 .0430 164.5 0.0 164.5	50 C	cype of Correct Correction Cod Fax Statement # Owner GARDO GARDE PO BOX GARDE	ion Abate BO 5298 N CITY CITY OF	_		(Date)

TAX ROLL CORRECTION - REAL ESTATE AAELT014

Printed by / Date Time mchairez 2/26/2024 10:57:23AM

Taxpayer GARD00333

GARDEN CITY CITY OF

 System Control #
 2024000121

 User Control #
 2024000121

 CAMA #
 275-16-0-40-03-010-00-0-01

 Tax Year
 2023

 Tract #
 0 07893 011

 Type of Correction
 Abate

Quick Ref. R13116

PO BOX 998

GARDEN CITY, KS 67846-0998

Approved by Commission:

Attest by County Clerk:

Tax Unit 1 GARDEN CITY

MCNAUGHTON'S SECOND REPLAT---550, S16, T24, R32W, BLOCK 01, Lot 09 - 12,

Parcel <u>2751604003010000</u>

heck			USD US	D 4	<u>57</u>			ACRES 1.2	<u>3</u>
	Payable to: GAR	DEN CITY CITY	<u>OF</u>			Property I	ocation 145	Harvest - Garde	en City, KS 67846
				-	APPRAIS	ER SECTION (Va	lue) Feb 20	2024 4:40PM	Sondra Kendall Approved
	Appraised Prior to	Correction:			Apprais	ed After Correct	ion:		
CL	Land	Imp	Total	-	CL	Land	lmp	Total	Net Change
CU	44,620	302,780	347,400	-	CU	0	0	0	-347,400
ΕM	0	0	0		EM	44,620	302,780	347,400	347,400
otal	44,620	302,780	347,400	1	Total	44,620	302,780	347,400	0
A	Assessed Prior to C	Correction:			Assesse	d After Correction	on:		
CL	Land	Imp	Total		CL	Land	Imp	Total	Net Change
CU	11,155	75,695	86,850	ı	CU	0	0	0	-86,850
ΞM	0	0	0	İ	EM	0	0	0	0
Total	11,155	75,695	86,850		Total	0	0	0	-86,850
SDX		_	0		SDX			0	SDX 0
	Comment: 20	- 023-1447-TX Pu	suant 79-201 a	s Se	econd			_	
SDX T	ax Dollars	SDX \$ 	0.00 13.898.88	 	SDX Ta	x Dollars	SDX\$	0.00 0.00	<u>0.00</u> <u>-13,898.88</u>
SDX T		·		 		x Dollars			·
Net Cl			13.898.88	<u>-86</u> ,			ummary) ion Abate e BO		·
Net Ch no SE Applic	Comment: nange in Assessed	Value	13.898.88	-86, 0.03	REASUR .850	ER SECTION (So Type of Correct Correction Cod Tax Statement # Owner GARD0	ummary) ion Abate e BO # 975	0.00	·
Net Ch (no SE Applic	Comment: nange in Assessed OX influence) cable Mill Levy	Value x Dollars	13.898.88	-86, 0.03	REASUR 850 300	ER SECTION (So Type of Correct Correction Cod Tax Statement # Owner GARDO	ummary) ion Abate e BO f 975 0333 N CITY CITY OF	0.00	·
Net Ch no SE Applic Net Ch Net Ch	Comment: nange in Assessed DX influence) cable Mill Levy nange in Levied Tal	Value x Dollars	13.898.88 160 -13	-86, 0.03 ,89	850 300 8.88 0.00 8.88	ER SECTION (So Type of Correct Correction Cod Tax Statement # Owner GARDO GARDE PO BOX	ummary) ion Abate e BO f 975 0333 N CITY CITY OF	0.00	·
Net Ch (no SE Applic Net Ch Net Ch	Comment: nange in Assessed DX influence) cable Mill Levy nange in Levied Ta	Value x Dollars	13.898.88 160 -13	-86, 0.03 ,89	REASUR 850 300 8.88 0.00	ER SECTION (So Type of Correct Correction Cod Tax Statement # Owner GARDO GARDE PO BOX	ummary) ion Abate e BO f 975 0333 N CITY CITY OF	0.00	·
Net Ch (no SE Applic Net Ch Net Ch	Comment: nange in Assessed DX influence) cable Mill Levy nange in Levied Tal	Value x Dollars	13.898.88 160 -13	-86, 0.03 ,89	850 300 8.88 0.00 8.88	ER SECTION (So Type of Correct Correction Cod Tax Statement # Owner GARDO GARDE PO BOX	ummary) ion Abate e BO f 975 0333 N CITY CITY OF	0.00	·
Net Ch (no SE Applic Net Ch Net Ch	Comment: nange in Assessed DX influence) cable Mill Levy nange in Levied Tax nange in SDX Exen nange in Total Tax	Value x Dollars	13.898.88 160 -13	-86, 0.03 ,89	850 300 8.88 0.00 8.88	ER SECTION (So Type of Correct Correction Cod Tax Statement # Owner GARDO GARDE PO BOX	ummary) ion Abate e BO f 975 0333 N CITY CITY OF	0.00	·
Net Cr (no SE Applic Net Cr Net Cr Net Cr Refund	Comment: nange in Assessed DX influence) cable Mill Levy nange in Levied Tax nange in SDX Exen nange in Total Tax	Value x Dollars nption Dollars	13.898.88 160 -13 13	-86. 0.03 ,896 .896	850 300 8.88 0.00 8.88	ER SECTION (So Type of Correct Correction Cod Tax Statement # Owner GARDO GARDE PO BOX GARDE	ummary) ion Abate e BO f 975 0333 N CITY CITY OF	0.00	-13,898.88

TAX ROLL CORRECTION - REAL ESTATE AAELT014

Printed by / Date Time mchairez 2/26/2024 10:57:23AM

Taxpayer GARD00369

GARDEN CITY CITY OF

%DAIRY FARMERS OF AMERICA

1405 N 98TH ST

KANSAS CITY, KS 66111-1865

Attest by County Clerk:

System Control # 2024000122 User Control# 2024000122 **CAMA#** 275-21-0-00-001-01-0-01

Tax Year 2022

Tract #

Type of Correction Abate

Quick Ref. <u>R314342</u> S21, T24, R32W, ACRES 0.62

Tax Unit 90 GC 457

Parcel <u>2752100000001010</u>

IISD 457

			USD USD		Property L	ocation E Hw	y 50 <i>-</i> Garder	n City, KS 67846
				APPRAISI	ER SECTION (Va	llue) <u>Feb 21</u>	2024 8:19AM	1 Sondra Kendall Approved
Ар	praised Prior to	Correction:		Apprais	ed After Correct	ion:		
CL	Land	Imp	Total	CL	Land	lmp	Total	Net Change
CR _	24,950	0	24,950	CR	0	0	0	-24,950
ΞM	0	0	0	EM	24,950	0	24,950	24,950
otal _	24,950	0	24,950	Total	24,950	0	24,950	0
Ass	essed Prior to Co	orrection:		Assesse	d After Correction	on:		
CL	Land	Imp	Total	CL	Land	Imp	Total	Net Change
CR _	6,238	0	6,238	CR	0	0	0	-6,238
ΞM	0	0	0	EM	0	0	0	0
Total _	6,238	0	6,238	Total	0	0	0	-6,238
SDX			0	SDX			0	SDX 0
	Comment: 202	<u></u> 23-1448-TX Purs	suant 79-201 a	Second				
				CLEB	RK SECTION (Tax	n Feb 26	3 2024 10·57A	.M Mia Chairez Order to Print
Tax Prior	r to Correction					1 1 1 1 1 1 1 1 1 1 1 1 1 1 1 1 1 1 1	0 2024 10.077	Net Change
Levy <u>12</u>		Sen Tax	<u>793.30</u>		er Correction 127.17100	Gen Tax	<u>0.00</u>	<u>-793.30</u>
		SDX \$	<u>0.00</u>			SDX \$	0.00	0.00
SDX Tax	Dollars		<u>793.30</u>	SDX Tax	x Dollars		0.00	<u>-793.30</u>
	Comment:							
				TREASURI	ER SECTION (Su	ımmary)		
Net Char	nge in Assessed \	/alue		-6,238	Type of Correct	on Abate		
	influence)		•		Correction Code			
Applicab	le Mill Levy		<u>127.</u>	<u>17100</u>	Tax Statement #	<u>15493</u>		
Net Chan	nge in Levied Tax	Dollars	<u>-ī</u>	793.30	Owner GARDO			
Net Chan	nge in SDX Exem	otion		0.00		<u>N CITY CITY OF</u> 98TH ST		
Net Chan	nge in Total Tax D	ollars	<u>-7</u>	793.30		<u>8 CITY, KS 6611</u>	<u>1-1865</u>	
Refund A	Amount			0.00				
	Comment:							
-	er of the Board of S.A. 79-1475, 79-1	-		Finney Cou	<u>unty</u>		, Kansas	(Date)
,		,						(===)

TAX ROLL CORRECTION - REAL ESTATE AAELT014

Printed by / Date Time mchairez 2/26/2024 10:57:23AM

Taxpayer CITY00001

System Control #

2024000123

User Control# 2024000123 Tax Year 2023

Tract #

CITY OF GARDEN CITY

CAMA# 275-21-0-00-001-01-0-01

Type of Correction Abate Quick Ref. R314342

PO BOX 998

GARDEN CITY, KS 67846-0998

Tax Unit 90 GC 457

S21, T24, R32W, ACRES 0.62, TR BEG 526.76` S & 40` W NE COR NE4 TH W 75` TH N 412.75`

			Parcel 275			<u>)1010</u>				TH SELY 139.07` TH	
Checl	k Payable to: <u>C</u>	ITY OF GARDEN CI		<u>U 4</u>	<u>.51</u>	Property Lo	ocation E Hv		en City, I	S 67846	
					APPRAI	SER SECTION (Val	lue) Feb 21	I 2024 8:21A	M Sond	ra Kendall Approved	
	Appraised Prio	r to Correction:			Δnnra	ised After Correcti	on:				
CL	Land	Imp	Total	ı	CL	Land	Imp	Total	ı	Net Change	
CR	24,950	0	24,950	i	CR	0	0	0	i	-24,950	
EM	0	0	0	i	EM	24,950	0	24,950	· -	24,950	
Total	24,950	0	24,950	١	Total	24,950	0	24,950		0	
	Assessed Prior t	to Correction:			Assess	sed After Correctio	n:		_		
CL	Land	Imp	Total	ı	CL	Land	lmp	Total	I	Net Change	
CR	6,238	0	6,238	i	CR	0	0	0	İ	-6,238	
EM	0	0	0	ŀ	EM	0	0	0	i	0	
Total	6,238	0	6,238	i	Total	0	0	0		-6,238	
SDX			0	ı	SDX			0	SDX	0	
	Comment:	2023-1448-TX Pur	suant 79-201 a	a Se	econd		_				
					CLI	ERK SECTION (Tax) <u>Feb 2</u>	6 2024 10:57	'AM Mia	Chairez Order to Pri	<u>nt</u>
Тах Р	rior to Correctio	n			Tax A	After Correction Net Change					
Levy	122.32000	Gen Tax	<u>763.04</u>		Levy	<u>122.32000</u>	Gen Tax	0.00	ļ	<u>-763.04</u>	
		SDX \$	0.00				SDX \$	<u>0.00</u>		0.00	
SDX 1	Tax Dollars		<u>763.04</u>	i	SDX 1	Tax Dollars		0.00		<u>-763.04</u>	
	Comment:										
				T	REASU	RER SECTION (Su	mmary)				
	hange in Assess	sed Value		<u>-6</u>	,238	Type of Correction					
•	DX influence)		400		2000	Correction Code					
	cable Mill Levy	Toy Dollaro			2000	Tax Statement # Owner CITY000					
	hange in Levied hange in SDX E		:		3.04		<u>UI</u> GARDEN CITY	<u>(</u>			
	hange in Total T				0.00 3.04	PO BOX	998				
	nd Amount		:		3.04 3.04	<u>GARDEN</u>	N CITY, KS 6784	46-099 <u>8</u>			
	Comment:										
	Comment:										

By order of the Board of County Commissioners of Finney County , Kansas. (Per K.S.A. 79-1475, 79-1701, 79-1701a, and 79-1702) (Date) Approved by Commission: Attest by County Clerk:

TAX ROLL CORRECTION - REAL ESTATE AAELT014

Printed by / Date Time mchairez 2/26/2024 10:57:23AM

Taxpayer CITY00001

System Control #

2024000124 **Tax Year** 2022

CITY OF GARDEN CITY

User Control# 2024000124

CAMA# 275-22-0-00-01-003-01-0-01

Tract #

PO BOX 998

GARDEN CITY, KS 67846-0998

Attest by County Clerk:

Tax Unit 100 GC 457 SD1

Type of Correction Abate Quick Ref. R315076

Parcel 2752200001003010

Renick's Subdivision, S22, T24, R32W, Lot 06 - 10, ACRES 4.03, EX S 105' LOTS 06-07

Sneck P	ayable to: Cl	TY OF GARDEN (<u> </u>		Property	Location 4570) E HWy 50 - €	Garden	City, KS 6/846
				APPR	AISER SECTION (Value) Feb 2	1 2024 8:27A	M Sond	ra Kendall Approved
Α	ppraised Prior	to Correction:		Арр	raised After Corre	ction:			
CL	Land	Imp	Total	CL	Land	Imp	Total		Net Change
EM _	0	0	0	EM	100,750	16,800	117,550	I _	117,550
OR _	100,750	16,800	117,550	OR	0	0	0	_	-117,550
Total _	100,750	16,800	117,550	Tota	100,750	16,800	117,550	Ι _	0
Ass	sessed Prior to	o Correction:		Asse	ssed After Correc	tion:			
CL	Land	Imp	Total	CL	Land	lmp	Total		Net Change
ΞM _	0	0	0	l EM	0	0	0	I	0
OR -	30,225	5,040	35,265	OR	0	0	0	I	-35,265
Total _	30,225	5,040	35,265	Total	0	0	0	I	-35,265
SDX			0	SDX			0	SDX	0
	Comment:	2023-1449-TX Pu	rsuant 79-201 a	Second					
				C	LERK SECTION (T	ax) Feb 2	6 2024 10:57	AM Mia	Chairez Order to Prin
	r to Correction	-		Tax	After Correction				Net Change
Levy <u>13</u>	<u>30.15300</u>	Gen Tax	<u>4,589.86</u>	Levy	130.15300	Gen Tax	0.00	!	<u>-4,589.86</u>
		SDX \$	<u>0.00</u>			SDX \$	0.00		0.00
SDX Tax	Dollars		<u>4,589.86</u>	SDX	Tax Dollars		0.00		<u>-4,589.86</u>
	Comment:								
				TREAS	URER SECTION (Summary)			
	nge in Assess	ed Value	=3	<u>35,265</u>	Type of Correc				
	influence)		400	45000	Correction Co				
	ole Mill Levy nge in Levied	Tay Dollars		15300	Owner CITY0				
	nge in SDX Ex		<u>-4,:</u>	589.86		OF GARDEN CIT	<u>(</u>		
	nge in Total Ta	-	4.1	0.00		OX 998	_		
	Amount	ax Dollars		589.86 589.86	GARD	EN CITY, KS 678	<u>46-0998</u>		
rtoraria :	Amount		<u> </u>	<u>500.00</u>					
	Comment:								
		d of County Com 79-1701, 79-1701a		Finney	County		, Kansa	as	(Date)

TAX ROLL CORRECTION - REAL ESTATE AAELT014

Printed by / Date Time mchairez 2/26/2024 10:57:23AM

Taxpayer CITY00001

System Control #

2024000125

CITY OF GARDEN CITY

User Control# 2024000125 Tax Year 2023

Tract #

CAMA# 275-22-0-00-01-003-01-0-01

Type of Correction Abate

Quick Ref. R315076

Renick`s Subdivision, S22, T24, R32W, Lot 06 - 10, ACRES 4.03, EX S 105` LOTS 06-07

PO BOX 998

GARDEN CITY, KS 67846-0998

Approved by Commission:

Attest by County Clerk:

Tax Unit 100 GC 457 SD1

Parcel <u>2752200001003010</u>

				APPRAISE	R SECTION (Va	llue) Feb 21	I 2024 8:30A	M Sond	lra Kendall Appro
Appraised	l Prior to	Correction:		Appraise	ed After Correcti	ion:			
	ınd	Imp	Total	CL	Land	lmp	Total	I	Net Change
EM	0	0	0	EM	135,900	25,230	161,130	İ	161,130
DR 135,	900	25,230	161,130	OR	0	0	0		-161,130
otal 135,	900	25,230	161,130	Total	135,900	25,230	161,130		0
Assessed F	Prior to Co	orrection:		Assesse	d After Correction	 on:			
CL L	and	Imp	Total	CL	Land	Imp	Total		Net Change
EM	0	0	0	EM	0	0	0	I	0
OR 40),770	7,569	48,339	OR _	0	0	0		-48,339
otal 40),770	7,569	48,339	Total	0	0	0		-48,339
DX			0	SDX			0	SDX	0
Comm	ent: <u>20</u>	- <u>23-1449-TX Pu</u>	rsuant 79-201 a	Second					
									01 1 0 1 1
ax Prior to Cor	va atlan				K SECTION (Tax	() <u>Feb 2</u>	6 2024 10:57	AM Mia	Chairez Order t
		Gen Tax	6,037.78 ı		r Correction	Gen Tax	0.00		Net Change
evv 124.90500									
.evy <u>124.90500</u>			0 00 I	Levy <u>1</u>	24.90500 (0.00 0.00	 	<u>-6,037.78</u>
		SDX \$	0.00 6.037.78		24.90500 (SDX\$	0.00	 	0.00
DX Tax Dollars		SDX \$	0.00 6.037.78			SDX\$		 	
DX Tax Dollars		SDX \$		SDX Tax		SDX \$	0.00		0.00
DX Tax Dollars Comm	ent:	SDX \$	6.037.78	SDX Tax	Dollars	SDX \$	0.00		0.00
DX Tax Dollars	ent:	SDX \$	6.037.78	SDX Tax TREASURE	Dollars	SDX \$ ummary) on Abate	0.00		0.00
DX Tax Dollars Comm	ent: ssessed '	SDX \$	6.037.78	SDX Tax TREASURE	Dollars	SDX \$ ummary) on Abate a BO	0.00	 	0.00
COMM Comm let Change in A no SDX influence	ent: ssessed \(\) ce)	SDX \$ Value	6.037.78	SDX Tax TREASURE 18,339 90500	ER SECTION (Su Type of Correcti Correction Code Tax Statement #	SDX \$ ummary) on Abate BO 15502	0.00 0.00	 	0.00
Comm Tet Change in Ano SDX influence with the complicable Mill Let Change in Let Change in S	ent: ssessed 'ce) evy evied Tax	SDX \$ Value Dollars ption	6.037.78	SDX Tax TREASURE 18.339 90500	ER SECTION (Surveyed of Correction Code Tax Statement # Owner CITYOOC	SDX \$ Immary) on Abate BO 15502 001 GARDEN CITY	0.00 0.00	 	0.00
Comm Tet Change in Ano SDX influence opplicable Mill Let Change in Let	ent: ssessed 'ce) evy evied Tax	SDX \$ Value Dollars ption	6.037.78 -4 -4 124.	SDX Tax TREASURE 18,339 90500 037.78	ER SECTION (Surveyed Section Code Tax Statement # Owner CITY OF PO BOX	SDX \$ Immary) on Abate BO 15502 001 GARDEN CITY 1998	0.00	 	0.00
Comm Tet Change in Ano SDX influence with the complicable Mill Let Change in Let Change in S	ent: ssessed 'ce) evy evied Tax	SDX \$ Value Dollars ption	6.037.78 -4.00 -6.	SDX Tax TREASURE 18.339 90500 037.78 0.00	ER SECTION (Surveyed Section Code Tax Statement # Owner CITY OF PO BOX	SDX \$ Immary) on Abate BO 15502 001 GARDEN CITY	0.00	 	0.00
Comm Tet Change in A The SDX influence To SDX influence To SDX in SD	ent: ssessed 'ce) evy evied Tax DX Exem otal Tax C	SDX \$ Value Dollars ption	6.037.78 -4.00 -6.	SDX Tax TREASURE 18,339 90500 037.78 0.00	ER SECTION (Surveyed Section Code Tax Statement # Owner CITY OF PO BOX	SDX \$ Immary) on Abate BO 15502 001 GARDEN CITY 1998	0.00		0.00
Comm Tet Change in Ano SDX influence Applicable Mill Let Change in Let Change in Set Change in Tet	ent: ssessed 'ce) evy evied Tax DX Exem otal Tax C	SDX \$ Value Dollars ption	6.037.78 -4.00 -6.	SDX Tax TREASURE 18,339 90500 037.78 0.00	ER SECTION (Surveyed Section Code Tax Statement # Owner CITY OF PO BOX	SDX \$ Immary) on Abate BO 15502 001 GARDEN CITY 1998	0.00		0.00
Comm Tet Change in Ano SDX influence Applicable Mill Let Change in Let Change in Set Change in Tet	ent: ssessed 'ce) evy evied Tax DX Exem otal Tax C	SDX \$ Value Dollars ption	6.037.78 -4.00 -6.	SDX Tax TREASURE 18,339 90500 037.78 0.00	ER SECTION (Surveyed Section Code Tax Statement # Owner CITY OF PO BOX	SDX \$ Immary) on Abate BO 15502 001 GARDEN CITY 1998	0.00		0.00

TAX ROLL CORRECTION - REAL ESTATE AAELT014

CAMA# 274-18-0-10-16-002-00-0-01

Printed by / Date Time mchairez 2/26/2024 10:57:23AM

Taxpayer CHUR00041

503 SAINT JOHN ST

GARDEN CITY, KS 67846-5247

Attest by County Clerk:

ST MARY CATHOLIC CHURCH OF GARDEN CITY KS

System Control #

2024000126

Tax Year 2023 Tract #

User Control#

GARDEN CITY

2024000126

Type of Correction Abate

Quick Ref. R11112

Parcel <u>2741801016002000</u>

Tax Unit 1

Stevens, J A Addition, S18, T24, R32W, BLOCK 14, Lot 01, & N2 Lot 2

Columbia Columbia				USD USD	45	57	<u>,,,,,,,,,,,,,,,,,,,,,,,,,,,,,,,,,,,,,</u>					
Appraised Prior to Correction:							Property	Location 8	312 N Fifth ST - 0	Garden	City, KS 67846	
Land Imp					4	APPRAI	ISER SECTION (V	alue) <u>Fe</u>	b 21 2024 10:52	AM Son	dra Kendall Approved	
Comment Comm	Ap	opraised Prior	to Correction:			Appra	ised After Correc	tion:				
16,740	CL	Land	Imp	Total		CL	Land	Imp	Total		Net Change	
tal 16,740	ER _	0	0	0		ER	16,740	244,220	260,960	_	260,960	
Assessed Prior to Correction: L Land Imp Total CL Land Imp Total Net Change C	RU _	16,740	244,220	260,960		RU	0	0	0	Ι _	-260,960	
Land Imp	Total _	16,740	244,220	260,960	l	Total	16,740	244,220	260,960	Ι _	0	
Comment Comm	Ass	sessed Prior to	Correction:			Asses	sed After Correcti	on:				
1,925	CL	Land	Imp	Total		CL	Land	Imp	Total		Net Change	
tal 1,925	ER _	0	0	0		ER	0	0	0	1	0	
Comment: 2023-2747-TX Pursuant K.S.A. 79-201 Seventh Comment: 2023-2747-TX Pursuant K.S.A. 79-201 Seventh	RU _	1,925	28,085	30,010		RU	0	0	0	İ	-30,010	
Comment: 2023-2747-TX Pursuant K.S.A. 79-201 Seventh	Total _	1,925	28,085	30,010		Total	0	0	0	ĺ	-30,010	
CLERK SECTION (Tax) Feb 26 2024 10:57AM Mia Chairez Order to Print	SDX			4,836		SDX			0	SDX	-4,836	
X Prior to Correction Tax After Correction Net Change Y 160.03300 Gen Tax 4.802.60 Levy 160.03300 Gen Tax 0.00 4.802.60 SDX \$ 96.72 SDX \$ 0.00 96.72 SDX \$ 0.00 4.705.88 SDX Tax Dollars D.00 4.705.88 SDX Tax Dollars D.00 A.705.88 SDX Tax Dollars D.00 A.705.88 SDX Tax Dollars D.00 A.705.88 SDX Tax Dollars D.00 A.705.88 SDX Tax Dollars D.00 A.705.88 D.00 A.705.88 D.00 A.705.88 D.00 A.705.88 D.00 D.00 A.705.88 D.00		Comment:	<u>2023-2747-ТХ Р</u> с	ırsuant K.S.A. 79	-20	01 Seve	<u>enth</u>					
X Prior to Correction Tax After Correction Net Change Y 160.03300 Gen Tax 4.802.60 Levy 160.03300 Gen Tax 0.00 4.802.60 SDX \$ 96.72 SDX \$ 0.00 96.72 SDX \$ 0.00 4.705.88 SDX Tax Dollars D.00 4.705.88 SDX Tax Dollars D.00 A.705.88 SDX Tax Dollars D.00 A.705.88 SDX Tax Dollars D.00 A.705.88 SDX Tax Dollars D.00 A.705.88 SDX Tax Dollars D.00 A.705.88 D.00 A.705.88 D.00 A.705.88 D.00 A.705.88 D.00 D.00 A.705.88 D.00						CLI	FRK SECTION (Ta	v) F ₄	ah 26 2024 10:57	7ΔM Mia	Chairez Order to Print	
Vy 160.03300 Gen Tax 4.802.60 Levy 160.03300 Gen Tax 0.00 4.802.60 SDX \$ 96.72 SDX \$ 0.00 -96.72 X Tax Dollars	Γax Prio	r to Correction	1					^) <u> </u>	<u> </u>	AIVI IVIIC		
SDX \$ 96.72 SDX \$ 0.00 -96.72	Levy <u>16</u>	0.03300	Gen Tax	4,802.60				Gen Tax	0.00	ı	_	
Comment:			SDX \$	96.72		•		SDX \$				
TREASURER SECTION (Summary)	SDX Tax	Dollars		<u>4,705.88</u>		SDX 1	Tax Dollars		0.00		<u>-4,705.88</u>	
t Change in Assessed Value SDX influence) SDX influence) SDX influence) Type of Correction Abate Correction Code BO Correction Code BO Tax Statement # 11013 Tax Statement # 11013 Owner CHUR00041 ST MARY CATHOLIC CHURCH OF GARDEN CITY KS 503 SAINT JOHN ST GARDEN CITY, KS 67846-5247 GARDEN CITY, KS 67846-5247 St Owner CHUR00041 ST MARY CATHOLIC CHURCH OF GARDEN CITY KS 503 SAINT JOHN ST GARDEN CITY, KS 67846-5247 GARDEN CITY, KS 67846-5247 St Owner CHUR00041 ST MARY CATHOLIC CHURCH OF GARDEN CITY KS 503 SAINT JOHN ST GARDEN CITY, KS 67846-5247 GARDEN CITY, KS 67846-5247 ST MARY CATHOLIC CHURCH OF GARDEN CITY KS 503 SAINT JOHN ST GARDEN CITY, KS 67846-5247 GARDEN CITY, KS 67846-5247 GARDEN CITY, KS 67846-5247 GARDEN CITY, KS 67846-5247 GARDEN CITY, KS 67846-5247 GARDEN CITY, KS 67846-5247 GARDEN CITY, KS 67846-5247 GARDEN CITY, KS 67846-5247 GARDEN CITY, KS 67846-5247 GARDEN CITY, KS 67846-5247 GARDEN CITY, KS 67846-5247 GARDEN CITY, KS 67846-5247 GARDEN CITY, KS 67846-5247 GARDEN CITY, KS 67846-5247 GARDEN CITY, KS 67846-5247 GARDEN CITY, KS 67846-5247 GARDEN CITY CHURCHON CHURCH OF GARDEN CITY KS 67846-5247 GARDEN CITY CHURCHON CHURCH OF GARDEN CITY KS 67846-5247		Comment:								I		
SDX influence) plicable Mill Levy 160.03300 Tax Statement # 11013 t Change in Levied Tax Dollars 4.802.60 Cowner CHUR00041 ST MARY CATHOLIC CHURCH OF GARDEN CITY KS 503 SAINT JOHN ST GARDEN CITY, KS 67846-5247 Storment: Storment: Storment St					TI	REASU	RER SECTION (S	ummary)				
SDX influence) plicable Mill Levy 160.03300 Tax Statement # 11013 t Change in Levied Tax Dollars 4.802.60 Cowner CHUR00041 ST MARY CATHOLIC CHURCH OF GARDEN CITY KS 503 SAINT JOHN ST GARDEN CITY, KS 67846-5247 Storment: Storment: Storment St	Net Char	nge in Assesse	ed Value	-3	30.	010	Type of Correc	t ion Abate				
t Change in Levied Tax Dollars t Change in SDX Exemption -96.72 t Change in Total Tax Dollars -4,705.88 fund Amount Comment: Sy order of the Board of County Commissioners of Per K.S.A. 79-1475, 79-1701a, and 79-1702) Owner CHUR00041 ST MARY CATHOLIC CHURCH OF GARDEN CITY KS 503 SAINT JOHN ST GARDEN CITY, KS 67846-5247 Finney County A Kansas. (Date)		-		_								
t Change in SDX Exemption t Change in Total Tax Dollars t Change in Total Tax Dollars fund Amount Comment: Sy order of the Board of County Commissioners of Per K.S.A. 79-1475, 79-1701, 79-1701a, and 79-1702) ST MARY CATHOLIC CHURCH OF GARDEN CITY KS 503 SAINT JOHN ST GARDEN CITY. KS 67846-5247 ST MARY CATHOLIC CHURCH OF GARDEN CITY KS 503 SAINT JOHN ST GARDEN CITY. KS 67846-5247 ST MARY CATHOLIC CHURCH OF GARDEN CITY KS 503 SAINT JOHN ST GARDEN CITY KS	Applicab	ole Mill Levy		<u>160.</u>	03	<u>300</u>	Tax Statement	# <u>11013</u>				
t Change in Total Tax Dollars -4,705.88 fund Amount Comment: Sy order of the Board of County Commissioners of Per K.S.A. 79-1475, 79-1701, 79-1701a, and 79-1702) 503 SAINT JOHN ST GARDEN CITY, KS 67846-5247 503 SAINT JOHN ST GARDEN CITY, KS 67846-5247 503 SAINT JOHN ST GARDEN CITY, KS 67846-5247 503 SAINT JOHN ST GARDEN CITY, KS 67846-5247 (Date)	Net Char	nge in Levied	Tax Dollars	<u>-4,8</u>	302	<u>2.60</u>						
# Change in Total Tax Dollars	Net Char	nge in SDX Ex	emption		<u>-96</u>	<u> 3.72</u>				<u>GARDEI</u>	N CITY KS	
Comment: By order of the Board of County Commissioners of Per K.S.A. 79-1475, 79-1701, 79-1701a, and 79-1702) Finney County (Date)	Net Char	nge in Total Ta	x Dollars	<u>-4,7</u>	705	5.88						
By order of the Board of County Commissioners of Finney County , Kansas Per K.S.A. 79-1475, 79-1701, 79-1701a, and 79-1702) (Date)	Refund A	Amount			<u>(</u>	0.00						
Per K.S.A. 79-1475, 79-1701, 79-1701a, and 79-1702) (Date)		Comment:										
Per K.S.A. 79-1475, 79-1701, 79-1701a, and 79-1702) (Date)												
	By orde	er of the Board	d of County Com	missioners of	<u> </u>	inney C	County		, Kans	as		
Approved by Commission:	(Per K.	S.A. 79-1475, 7	79-1701, 79-1701	i, and 79-1702)							(Date)	
	Approv	ed by Commis	ssion:									_

TAX ROLL CORRECTION - REAL ESTATE AAELT014

Printed by / Date Time mchairez 2/26/2024 10:57:23AM

Taxpayer GOLD00049

System Control #

2024000127

Tax Year 2020

GOLDEN PLAINS CREDIT UNION

User Control# 2024000127 CAMA# <u>273-06-0-30-01-002-05-0-01</u>

1 00242 03000 Type of Correction Abate

PO BOX 459

GARDEN CITY, KS 67846-0459

Check Payable to: REID DARON G

Tax Unit 90 GC 457

Quick Ref. R7000 S06, T24, R32W, ACRES 12, PT LOT 6 DESC

Parcel <u>2730603001002050</u>

AS BEG SE COR LOT 6 TH W 461.9` TH N 476` TH E 180` TH N 484` TH W 180` TH N 360.1` TH

Tract #

USD <u>USD 457</u> E 461.9` TH S 1320.1` TO POB

Property Location N Hwy 83 - Garden City, KS 67846

				APPRAI	SER SECTION (Val	lue) <u>Feb 22</u>	2 2024 9:22A	M Sond	ra Kendall Approve
Α	ppraised Prio	r to Correction:		Appra	ised After Correction	on:			
CL	Land	Imp	Total	CL	Land	lmp	Total		Net Change
OR	48,000	1,430	49,430	OR	0	0	0		-49,430
RR	0	0	0	RR	48,000	1,430	49,430	_	49,430
Total	48,000	1,430	49,430	Total	48,000	1,430	49,430	l _	0
As	sessed Prior t	o Correction:		Asses	sed After Correctio	n:			
CL	Land	Imp	Total	CL	Land	Imp	Total		Net Change
OR	14,400	429	14,829	l OR	0	0	0	1	-14,829
RR	0	0	0	RR	5,520	164	5,684		5,684
Total	14,400	429	14,829	Total	5,520	164	5,684		-9,145
SDX			0	SDX			2,300	SDX	2,300
	Comment:	2020 PAYMENT U	NDER PROTE	<u>ST</u>		_			

			CLERK SECTION	(Tax)	Feb 26 2024 10:57AM Mia Chairez Order to Prin			
Tax Prior to Correction	on		Tax After Correction	1		Net Change		
Levy <u>125.02893</u>	Gen Tax	<u>1,854.06</u>	Levy <u>125.02893</u>	Gen Tax	<u>710.66</u>	<u>-1,143.40</u>		
	SDX \$	0.00		SDX \$	<u>46.00</u>	46.00		
SDX Tax Dollars		<u>1,854.06</u>	SDX Tax Dollars		<u>664.66</u>	<u>-1,189.40</u>		

TREASURER SECTION (Summary)

Net Change in Assessed Value (no SDX influence)	<u>-9,145</u>	Type of Correction Abate Correction Code TP
Applicable Mill Levy	125.02893	Tax Statement # 8819
Net Change in Levied Tax Dollars	<u>-1,143.40</u>	Owner REID00015
Net Change in SDX Exemption	<u>46.00</u>	REID DARON G
Net Change in Total Tax Dollars	<u>-1,189.40</u>	3108 N US HIGHWAY 83 GARDEN CITY. KS 67846-8078
Refund Amount	<u>1,189.40</u>	<u> </u>

Comment:

Comment:

By order of the Board of County Commissioners of	Finney County	, Kansas.	
$(\text{Per K.S.A.}\ 79\text{-}1475,\ 79\text{-}1701,\ 79\text{-}1701a,\ \text{and}\ 79\text{-}1702)$			(Date)
Approved by Commission:			
Attest by County Clerk:			

Taxpayer GOLD00049

TAX ROLL CORRECTION - REAL ESTATE

Printed by / Date Time mchairez 2/26/2024 10:57:23AM

AAELT014

System Control #

2024000128

Tax Year 2021

GOLDEN PLAINS CREDIT UNION

User Control# 2024000128 CAMA # 273-06-0-30-01-002-05-0-01 Tract # 1 00242 03000 Type of Correction Abate

PO BOX 459

CARDENICITY KS 67846-0450

Tax Unit 90 GC 457

Quick Ref. R7000 S06, T24, R32W, ACRES 12, PT LOT 6 DESC

<u>GARD</u>	EN CITY, KS 678	<u>846-0459</u>	Parcel 2730	060300100 0457			TH E 180	SE COR	LOT 6 TH W 461.9° 484` TH W 180` TH N 20.1` TO POB	TH N 476`
Check	∢Payable to: R	EID DARON G	<u> </u>	<u> 101</u>	Property	/ Location N H				
				APPRA	ISER SECTION (Value) Feb 2	22 2024 9:24A	M Sond	ra Kendall Approved	
	Appraised Prio	r to Correction:		Appra	ised After Corre	ction:				
CL	Land	Imp	Total	CL	Land	Imp	Total		Net Change	
OR	48,000	1,350	49,350	OR	0	0	0	_	-49,350	
RR	0	0	0	RR	48,000	1,350	49,350	I _	49,350	
Total	48,000	1,350	49,350	Total	48,000	1,350	49,350	Ι _	0	
A	Assessed Prior t	o Correction:		Asses	sed After Correc	tion:				
CL	Land	Imp	Total	CL	Land	lmp	Total		Net Change	
OR	14,400	405	14,805	OR	0	0	0	1	-14,805	
RR	0	0	0	RR	5,520	155	5,675	1	5,675	
Total	14,400	405	14,805	Total	5,520	155	5,675	İ	-9,130	
SDX			0	SDX		_	2,300	SDX	2,300	
	Comment:	2021 PAYMENT U	JNDER PROTES	<u>ST</u>						
				CL	ERK SECTION (1	āx) <u>Feb</u>	<u>26 2024 10:57</u>	'AM Mia	Chairez Order to Pri	<u>nt</u>
Tax Pı	rior to Correctio	n		Tay A	fter Correction				Net Change	
Levy	<u>127.96300</u>	Gen Tax	<u>1,894.50</u>		<u>127.96300</u>	Gen Tax	726.20	I	<u>-1,168.30</u>	
		SDX \$	0.00			SDX \$	<u>46.00</u>		<u>46.00</u>	
SDX T	Tax Dollars		<u>1,894.50</u>	SDX -	Tax Dollars		680.20		<u>-1,214.30</u>	
	Comment:			-				•		
				TREASU	IRER SECTION (Summary)				
Net C	hange in Assess	sed Value		<u>-9,130</u>	Type of Corre	ction Abate				
•	DX influence)				Correction Co					
	cable Mill Levy	Too Dallana		<u>96300</u>	Tax Statemen					
Net Change in Levied Tax Dollars -1,168.30		Owner REIDO	DARON G							
Net Change in SDX Exemption 46.00		3108 N US HIGHWAY 83								
Net Change in Total Tax Dollars -1,214.30 Refund Amount 1,214.30		GARD	EN CITY, KS 678	<u>346-8078</u>						
Refull	a Amount		<u>.1</u>	<u>- 17.00</u>						
	Comment:									

by order of the board of County Commissioners of	Filling County	, Nalisas	
(Per K.S.A. 79-1475, 79-1701, 79-1701a, and 79-1702)			(Date)
Approved by Commission:			
Attest by County Clerk:			



MEMORANDUM

TO: County Commission

THRU:

FROM: Daunte Thompson, Planner

DATE: March 4, 2024

RE: Wavier Request for 4500 E. Mary Street, Finney County, Kansas

DISCUSSION:

Brian Olson, from the Western Kansas Research-Extension Center (WKREC), is requesting a wavier to allow three manufactured homes to be placed without a permanent foundation at 4500 E. Mary Street, Finney County, Kansas. The property is zoned "P-F" Public Facilities District and contains +/- 304.10 acres. The property is owned by the Finney County Board of County Commissioners and contains various research facilities. The zoning district "P-F" does not allow for manufactured homes.

The applicant intends to bring in three manufactured homes to house researchers as they work on the property, which would typically occur during the summer months. The applicant intends to place the manufactured homes towards the center of the property (Exhibit A) and on a non-permanent foundation. WKREC is requesting that the homes would be placed and used for no more than ten years. A building permit will be required, and the manufactured homes will need to be installed by a licensed contractor and meet the building code requirements. WKREC is also requesting a wavier from the requirement of a licensed contractor to install the manufactured homes. The applicant intends to hire a manufactured home installer and subcontractors instead. WKREC has not indicated where water and septic system connections will be; however, they will need to show the connection locations on a site plan that will need to be submitted with their building permit application.

ALTERNATIVES:

- 1. The Governing Body may approve the wavier.
- 2. The Governing Body may not approve the wavier.

RECOMMENDATION:

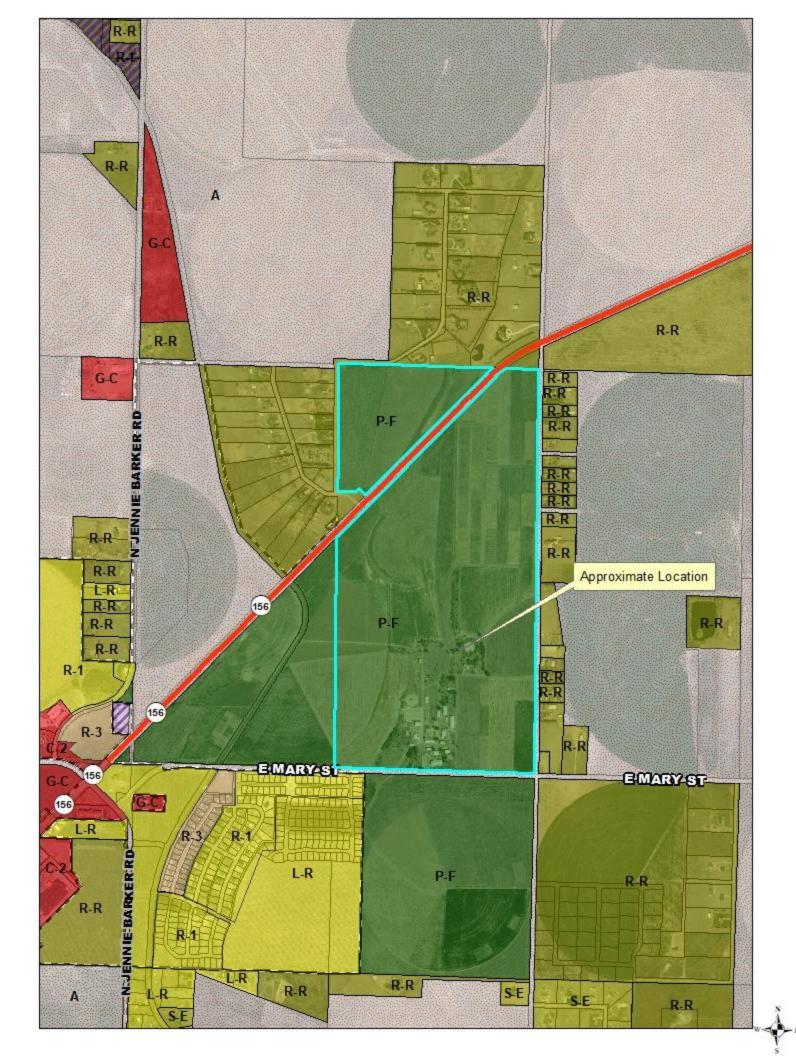
Staff recommends approval of the wavier.

ATTACHMENTS:

Description

Vicinity Map

Letter From Applicant





Western Kansas Research and Extension Centers

1232 240th Ave. Hays, KS 67601–9228 785-625-3425 Fax: 785-623-4369 wkarc.org Finney County Commissioners County Administration Center 311 North Ninth Street Garden City, KS 67846

February 23, 2024

Topic: Waiver request on Mobile Homes

Finney County Commissioners,

Today, I am writing to you in my capacity as Department Head for the Western Kansas Research and Extension Centers Department (WKREC) for Kansas State University. The WKREC Department consists of the K-State research facilities located near Hays, Garden City, Tribune, and Colby, KS. During this past year, a need was identified to improve graduate student housing at Hays, Garden City, and Colby but in an economical manner. Three mobile home trailers were acquired from Federal Surplus so they could be used as temporary graduate student housing at Garden City. Graduate students will primarily live in these mobile homes between May 1 and September 1 each year. Occasionally, there may be a student staying in these mobile homes for a longer period depending upon their housing needs to complete their research.

I am writing today to request a waiver for the requirement that all mobile homes need to be installed by a general contractor on a cement pad with cement sidewalls. The mobile homes will be placed on ground next to one of the houses on the site as indicated by the orange star on the diagram which is also near the water tower located at the Southwest Research Extension Center. The use of these homes is seen as a temporary solution that should last around five to seven years but no more than ten.

Please let me know if you have any questions by either emailing me at bolson@ksu.edu or calling me at 785-443-5634. Thank you for your time and consideration.

Sincerely,

Dr. Brian Olson

WKREC Department Head

Kansas State University Agricultural Experiment Station and Cooperative Extension Service


Kansas State University, County Extension Councils, Extension Districts, and U.S. Department of Agriculture Cooperating.

K-State Research and Extension is an equal opportunity provider and employer.



Western Kansas Research and Extension Centers

1232 240th Ave. Hays, KS 67601–9228 785-625-3425 Fax: 785-623-4369 wkarc.org



Kansas State University Agricultural Experiment Station and Cooperative Extension Service

Kansas State University, County Extension Councils, Extension Districts, and U.S. Department of Agriculture Cooperating.

K-State Research and Extension is an equal opportunity provider and employer.



MEMORANDUM

TO: County Commission

THRU: Robert Reece FROM: Beth Beavers DATE: March 4, 2024

RE: 25th Judicial District Youth Services Advisory Board

DISCUSSION:

The 25th Judicial District Youth Services is asking for the re-appointment of Sheriff Mike Warren as our law enforcement representative, Dawn Mesa, the behavioral health representative and Deyna Ontiveros, the health care representative. This is in accordance with KSA 75-7044, their appointments would be for a three-year term and run from March 2024 through February 2027.

RECOMMENDATION:

It is the recommendation of this Director to approve the re-appointments of our three representatives to the 25th Judicial District youth Services Advisory Board.

ATTACHMENTS:

Description

25th JDYS Advisory Board re-appointment



DEPARTMENT OF CORRECTIONS

Beth Beavers, Director bbeavers@finneycounty.org

T. (620) 272-3800 F. (620) 272-6297

February 5, 2024

Board of County Commissioners
Finney County Administration Building
311 N. 9th St.
Garden City, KS 67846

Re: Re-appointment requests for Juvenile Corrections Advisory Board Members

Dear Commissioners:

The 25th Judicial District Youth Services Juvenile Corrections is requesting the re-appointment of the following current board members to serve on the Juvenile Corrections Advisory Board:

Sheriff Mike Warren, as the Finney County law enforcement representative

Dawn Mesa, as the Behavioral Health representative

Deyna Ontiveros, as the Health Care representative

In accordance with KSA 75-7044, their appointments would be for a three-year term and run from March 2024 through February 2027.

Please feel free to contact me if you have any questions. Your assistance in this matter is greatly appreciated.

Respectfully,

Beth Beavers, Director

cc: Warren, Mesa, Ontiveros



MEMORANDUM

TO: County Commission

THRU:

FROM: Dori J Munyan, County Clerk

DATE: March 4, 2024

RE: 2024 Parks & Recreation Grants

DISCUSSION:

The Parks & Recreation Grant Committee met on Monday, February 12, 2024 to review applications. Based on the estimated funds available for 2024 and program alignment to statute, the Committee recommends the following distribution of 2024 Alcohol Funds for Parks & Recreation Programs.

2024 Parks and Recreation Grant Requests

Agency / Group	Agency / Group Requested		Rec	ommended Amount
Magic's HOPE	\$	2,000.00	\$	2,000.00
GCBC Blues, LLC	\$	5,000.00	\$	3,750.00
Magic Basketball	\$	5,000.00	\$	3,750.00
Garden City NETS, Youth Basketball Club	\$	2,000.00	\$	2,000.00
Garden City Venom 9U Baseball Club	\$	2,000.00	\$	2,000.00
Garden City Venom 18U Baseball Club	\$	1,500.00	\$	1,500.00
Total	\$	17,500.00	\$	15,000.00

BACKGROUND:

The State of Kansas, in K.S.A. 79-41a04, create an Alcoholic Liquor Fund, and prescribes how those moneys are to be distributed back to local units of government. The law sets forth that 1/3 of the funds received be credited to the General Fund of the County, 1/3 to a special Parks & Recreation Fund, and 1/3 to a special alcohol and drug programs fund in the County Treasury. Moneys in said funds shall be under the direction and control of the Board of County Commissioners.

Park & Recreation Funds may be expended for the purchase, establishment, maintenance, or expansion of park and recreational services, programs, and facilities.

Recommendation Committee Members

Dave Jones, County Commissioner

Dori Munyan, County Clerk & Election Officer

Gaby Campos, Deputy County Clerk

Robert Reece, County Administrator

Jenny Newberry Hamill, Assistant County Administrator & Finance Officer

Sandra Carabjal, Health Department Business Manager

ALTERNATIVES:

- 1. Accept the recommendation of the Committee and direct distributions as presented
- 2. Reject the recommendation of the Committee and make adjustments to distributions

RECOMMENDATION:

The Committee recommends alternative 1; Accept the recommendation of the committee and direct distribution of funds as presented

ATTACHMENTS:

Description

Information Packet and Applications



2024 Parks and Recreation Grant Requests

Agency / Group		Requested Amount		Recommended Amount	
Magic's HOPE	\$	2,000.00	\$	2,000.00	
GCBC Blues, LLC	\$	5,000.00	\$	3,750.00	
Magic Basketball	\$	5,000.00	\$	3,750.00	
Garden City NETS, Youth Basketball Club	\$	2,000.00	\$	2,000.00	
Garden City Venom 9U Baseball Club	\$	2,000.00	\$	2,000.00	
Garden City Venom 18U Baseball Club	\$	1,500.00	\$	1,500.00	
Total	\$	17,500.00	\$	15,000.00	

2024 Estimated Funding Available						
2023 Beginning Funds:	\$	5,855.62				
2023 Receipts:	\$	12,121.96				
2023 Disbursements:	\$	7,998.00				
2023 Year-end Balance	\$	9,979.58				
2024 Estimated Receipts	\$	10,000.00				
Estimated 2024 Available Funds:	\$	19,979.58				
2024 Recommended Funds for Distribution:	\$	15,000.00				

2024 Budget authority for this fund is \$16,482.00

Alcoholic Liquor Fund

The State of Kansas, in KSA 79-41a04, creates an Alcoholic Liquor Fund, and prescribes how those moneys are to be distributed back to local units of government. For cities with population greater than 6,000 (Garden City fits that category) the law sets forth that 1/3 of the money be credited to the general fund, 1/3 be credited to a special parks and recreation fund, and 1/3 to a special alcohol and drug programs fund in the city treasury. Moneys in such special funds shall be under the direction and control of the Board of County Commissioners.

Moneys in the special parks and recreation fund may be expended only for the purchase, establishment, maintenance or expansion of park and recreational services, programs and facilities.



2024 Parks & Recreation Grant Applications



Moneys in the special parks and recreation fund may be expended only for the purchase, establishment, maintenance or expansion of park and recreational services, programs and facilities.

Applicants are expected to provide a strategic description of how requested funds will be used and recipients are expected to provide documentation as to their success in fulfilling their commitment.

This form must be completed in its entirety. You may submit/attach additional information as desired.

APPLICATIONS MUST BE RECEIVED NO LATER THAN 5:00 P.M. ON JANUARY 31

Finney County Clerk | PO Box M | 311 N. 9th Street | Garden City, KS 67846 A digital version of this application is available at www.finneycounty.org/prgrant

Agency or Group Name: Magic's HOPE Animal Assisted Therapies & Learning

20243328-AR

Primary Contact Name:

Sara B. Brown

Mailing Address:

PO Box 187

Phone Number:

620-271-4925

Email: magics.hope.program@gmail.com

Funding requested:

\$ 2,000.00

Please describe how requested funds will be used:

Our request for funds in 2024 is once again to continue to help cover our lesson and educational expenses. These include supplies, equipment, and any other expenses our volunteer instructors may have for the classes and presentations they teach. In 2023, we were pleased to accept a grant from you, which helped us to serve a growing number of participants throughout the community. Our numbers continue to grow, and we once again would like to make a request for funding for 2024.

Does your organization serve residents outside of Finney County? Describe how will the funds be designated for Finney County residents.

To date, we have not served residents outside of Finney County. Funds will be designated for Finney County residents to provide a variety of services using our equine & canine partners. In 2024, we hope to continue to serve the Finney County community with our Horsemanship Lessons & Day Camps at the farm, as well as our mobile visits to schools, nursing homes, Compass Behavioral Health, and the hospital with our Pony Partners & Therapy Dogs. We have also added a tutoring service for at-risk youth, in-which students come to the farm and receive tutoring from a certified teacher and our Pony Partners. We will easily once again serve close to 800 participants with these services.

Materials we need to provide these services include horse & dog equipment, gross/fine motor manipulatives, reading & writing materials, art supplies, office supplies, and mileage to transport our animal partners to & from the many locations in the community we travel to for metalic services.

If you were a recipient of these funds last year, please describe how the funds were used:

45% of last year's funding helped to pay for horse and canine health supplies, feed, and equipment. At each mobile visit with children, we not only taught lessons on building relationships and accepting others, but we also distributed age appropriate reading materials, to encourage life long learning. In 2023, we gave out over 1,000 books, some of which were donated and some were purchased. 45% of your grant funding helped to pay for literature and related materials. And, last but not least, 10% was spent on promotional brochures and other office expenses. We appreciate your funding and how it has helped us to serve our community.



Magic's H.O.P.E. Therapeutic Horsemanship P.O. Box 187 Garden City, KS 67846



January 15, 2024

2024 Finney County Board of County Commissioners Application for Use of Alcohol Tax Funds Finney County Clerk 311 N. 9th Garden City, KS 67846

JAN 1 8 2024

FINNEY COUNTY CLERK

Dear Board of County Commissioners:

It is with great pleasure that I have the opportunity to tell you about the exciting equine & canine assisted therapy and educational services that our organization continues to provide to our community. This program is made up of a group of volunteer, certified therapeutic riding instructors and canine therapy handlers. Our organization was formed in the Spring of 2016, and we have had great reception into the community over this time. Our mission is to offer a wide range of horse & dog related services to children, adults, and families, and to promote the physical, psychological, emotional, social and spiritual well-being of the client. We cater to a wide array of individuals, including children and adults with or without physical and/or emotional disabilities, financial hardships, and social disadvantages.

Not only do we provide riding lessons during the Spring, Summer, and Fall, but we also provide emotional support, during the Summer, to individuals at Compass Behavioral Health. Throughout the year, our mobile community outreach services allow us to encourage literacy by distributing reading materials to hundreds of children at a variety of places. Some of these places include USD #457, Wee Readers at the Finney County Library, the Girl Scouts, USD #363, and Big Brothers Big Sisters Summer Program. We have provided stimulation programming to the elderly at area assisted living centers, and hospital visits with our canine partners. We have also provided horse & K-9 emotional support to college students at GCCC on multiple occasions. This mobile outreach program is free to the public.

In 2021, we were able to add an educational tutoring program for at-risk youth. This program is led by a certified teacher, and taught at the farm, along with the help of our Pony Partners, Magic & Ladybug. Covid-19 has caused many educational deficits in our youth. This tutoring has proven to be most helpful to our participants. Our young 'readers' are growing to become 'leaders!"

It is our hope that you will be able to help support our organization once again, by providing us with funding for our expenses so we will be able to continue to provide services to our community. Our volunteer instructors dearly love what they do, however the financial burden and demand to serve seems to be growing! Your assistance will help us to be able to continue to grow and expand Magic's H.O.P.E. into a valuable service for our entire community.

We realize your grant committee will be faced with many requests. We will graciously accept any amount of funding that you feel you will be able to gift us with for 2024.

Respectfully Submitted,

Sara B. Brown, Chairperson of the Board & Therapeutic Horsemanship Instructor

B Boun

Magic's H.O.P.E. (620)271-4925

H.O.P.E.



Magic's HOPE
Animal
Assisted
Therapies &
Learning
2023


























Equine Facilitated Learning

EFL is designed to aid in SEL (Social Emotional Learning). This helps with personal development, communications, team building, and relationship skills.

Using horses to teach about body language, social cues and coping skills are key to a participants success.

Individuals are partnered with a horse, who will teach them about cooperation and getting along with others.

Not only do individuals benefit from this, but workshops can be implemented using EFL for businesses, civic groups, and other













Services:

- Equine Facilitated Learning
 - Canine Therapy
 - Pony Partners Reading
- Therapeutic Horsemanship
 - Community Outreach

For more Information:

Sara Brown-Pony Partners 620-271-4925
Tiffany Schmidt-Administrative 620-874-4297
Jennifer Standley-Horsemanship 620-260-5397
Jada Lobmeyer-Canine Therapy 620-287-6417
**Text "Give" to donate or Text "Subscribe" to sign up for news & more info.

Mailing Address: Magic's H.O.P.E.

PO Box 187

Garden City, KS 67846

magics.hope.program@gmail.com


Our Mission of H.O.P.E.:
H.O.P.E = Horses & Hounds Offering People
Experiences





MAGIC'S H.O.P.E

Animal Assisted Therapies & Learning



Turning your world into a life of Hope!



What is **Animal Therapy?**

Equine therapy is a form of therapy that makes use of horses to help promote emotional, physical, and cognitive growth. All individuals can benefit through interactions with a therapy animal. These animals have the power to increase the confidence, patience, and self-esteem of anyone they are paired with.

Pony Partners Literacy Program

We offer a mobile outreach program free to the public. We feel a child who reads will grow to be an adult who thinks. Reading a new book to a pony or dog is more stimulating than just getting a new book. The goal of Pony Partners is to spread the love of reading. Tutoring sessions available by appointment.





Vision Statement

Magic's "HOPE" is an animal assisted therapy program. Our vision is to offer a wide range of horse & canine related programs to all people! We hope to promote the physical, emotional, & social well-being of our participants!

> Why Horses & Hounds make great partners for this work...





idence that compares human and animal behaviors. Both behave similarly in their social and responsive actions. Establishing these relationships gives participants the stimulation that can help them overcome difficult situations.

Ways you can HELP!!!

- Donating used ink/toner cartridges
- Donating new/slightly used Children's books
- **Donating specific horse items**
- Designate Magic's HOPE as your charity of choice with your **Kroger/Dillions Reward Card**
- **Shopping through Amazon Smiles**
- **Donating Funds**
- **Volunteering**





IT'S ALL ABOUT RELATIONSHIPS!



Moneys in the special parks and recreation fund may be expended only for the purchase, establishment, maintenance or expansion of park and recreational services, programs and facilities.

Applicants are expected to provide a strategic description of how requested funds will be used and recipients are expected to provide documentation as to their success in fulfilling their commitment.

and recipients GRUNTY CLERK

In puson

This form must be completed in its entirety. You may submit/attach additional information as desired.

APPLICATIONS MUST BE RECEIVED NO LATER THAN 5:00 P.M. ON JANUARY 31

Finney County Clerk | PO Box M | 311 N. 9th Street | Garden City, KS 67846 A digital version of this application is available at www.finneycounty.org/prgrant

Agency or Group Name:

GCBC Blues, LLC

20247044-PR

Primary Contact Name:

Lee Barrett

Mailing Address:

2410 N Estes Ct

Phone Number:

620-640-8794

Email: lee.barrett.m335@gmail.com

Funding requested:

\$ 5,000.00

Please describe how requested funds will be used:

Our youth baseball program will use the funds as scholarships for players that can not afford the fees to be a part of the team. The fees are necessary to pay for equipment, tournament entry fees and umpire fees. Our program seeks to give young boys in Garden City an opportunity to learn the game of baseball and develop their athletic skills along with their teamwork and leadership skills.

Does your organization serve residents outside of Finney County?

Describe how will the funds be designated for Finney County residents.

We will only use the funds for Finney County residents and will try to spend the funds in Finney County.

If you were a recipient of these funds last year, please describe how the funds were used:

The individual who applied for the grant last year said we received \$1,250. These funds were used to decrease the cost of player uniforms.





Moneys in the special parks and recreation fund may be expended only for the purchase, establishment, maintenance or expansion of park and recreational services, programs and facilities.

Applicants are expected to provide a strategic description of how requested funds will be used and recipients are expected to provide documentation as to their success in fulfilling their commitment.

This form must be completed in its entirety. You may submit/attach additional information as desired.

APPLICATIONS MUST BE RECEIVED NO LATER THAN 5:00 P.M. ON JANUARY 31

Finney County Clerk | PO Box M | 311 N. 9th Street | Garden City, KS 67846 A digital version of this application is available at www.finneycounty.org/prgrant

20246855 Magic Basketball Agency or Group Name: Jarrod King **Primary Contact Name:** 102 Kristi Lane Holcomb, Ks 67851 **Mailing Address:** Email: magicbasketball.hoop@gmail.com 620-805-9641 **Phone Number:**

Funding requested:

\$5,000

Please describe how requested funds will be used:

Magic Basketball is requesting funds to pay for tournament fees for traveling basketball teams. We have over 100 student athletes that are committed to competing at a high level of basketball as well as 20 adult volunteers who help coach.

The amount we are requesting includes the cost of tournament fees for 10-12 teams. Each team plays in 5-10 tournaments beginning in January and ending late July. Tournaments costs range from \$175-575 each. Last year, the cost of tournaments for our teams totaled over \$36,000. We expect a similar budget for this year.

Does your organization serve residents outside of Finney County? Describe how will the funds be designated for Finney County residents.

Yes, we have players from all over western Kansas that participate in our program. We can ensure that the founds we receive from this grant will go directly back to the athletes from Finney County. This grant will help off set the Finney County athlete's fees. Magic Basketball hosts a tournament in Holcomb each February where we average 50 teams in attendance. Likewise, every Magic team practices at least once a week in Holcomb from November to July. This brings in a lot of revenue for Finney County with gas/ retail sales as well as hotel stav.

If you were a recipient of these funds last year, please describe how the funds were used:

Magic Basketball used the funds we received last year to help offset the costs of the tournament fees. This saving was passed directly to our players and their families by a reduction in their player fees.



Moneys in the special parks and recreation fund may be expended only for the purchase, establishment, maintenance or expansion of park and recreational services, programs and facilities.

Applicants are expected to provide a strategic description of how requested funds will be used and recipients are expected to provide documentation as to their success in fulfilling their commitment.

This form must be completed in its entirety. You may submit/attach additional information as desired.

APPLICATIONS MUST BE RECEIVED NO LATER THAN 5:00 P.M. ON JANUARY 31

Finney County Clerk | PO Box M | 311 N. 9th Street | Garden City, KS 67846 A digital version of this application is available at www.finneycounty.org/prgrant

Agency or Group Name: Garden City NETS, Youth Basketball Club

2045-PR

Primary Contact Name:

Allan Garcia

Mailing Address:

203 North Lynch Street, Holcomb, KS 67851

Phone Number:

620-640-7773

Email: GardenCityNets@gmail.com

Funding requested:

\$ 2,000.00

Please describe how requested funds will be used:

The project we are seeking funds for will help cover costs of expenses we are faced with, such as much needed equipment for the teams, as well as individual league fees/expenses we face when registering with the Finney County Rec and the Garden City YMCA. Many of our players come from families who cannot afford to pay those fees. Your support will help them to join us, and will allow these boys and girls the opportunity to represent their community.

Does your organization serve residents outside of Finney County?

Describe how will the funds be designated for Finney County residents.

Our organization does not serve residents outside of Finney County.

We are requesting \$2,000 from your Alcohol Tax Funds to help pay for expenses we may incure. Funds from your grant could help to pay for any of these expenses.

Basketballs=\$80 each, we would like to have at least six practice balls

Appropriate Footwear=Price varies, We have paid out of pocket for four low-income students already.

League fees to Finney County Rec and/or GC YMCA for individual players who may not be able to pay otherwise.

If you were a recipient of these funds last year, please describe how the funds were used:

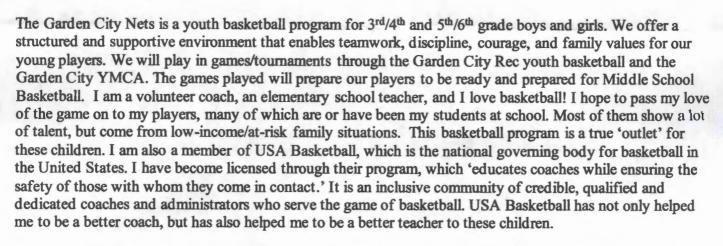
We were not a recipient of these funds last year.

The Garden City Nets, Youth Basketball Club C/O Coach Allan Garcia 203 North Lynch Street Holcomb, KS 67851 (620)640-7773

January 18, 2024

2024 Finney County Board of County Commissioners Application for Use of Alcohol Tax Funds Finney County Clerk 311 N. 9th Garden City, KS 67846

Dear Board of County Commissioners:



RECEIVED

JAN 18 2024

FINNEY COUNTY CLERK

We are requesting \$2,000 from your Alcohol Tax Funds. The project we are seeking funds for will help provide much needed equipment for the team, including extra balls, and maybe even appropriate footwear for players who are not able to afford it. This grant will also help to pay for individual league fees and expenses we may have. Individual sponsors and fundraisers are also being sought to help offset the costs of these items, but a grant from the Alcohol Tax Funds would help satisfy the goal of allowing our boys & girls the chance to enjoy playing, without the worry of financial hardship that they and their families may encounter when having to participate. We are hoping to have your support by granting us the \$2,000 to help cover these expenses. We will gladly accept any funding you are able to provide.

This basketball program tries very hard to instill values both on and off the court. It teaches teamwork and community spirit, as well as a family atmosphere with great role models. The goal of this club is to 'empower dreams, one dribble, one pass, one shot at a time.' These activities also promote community spirit and involvement of our participants, as well as our volunteer coaches. Our players would very much appreciate your help and support.

Thank you for your consideration.

Respectfully submitted,

Coach Allan Garcia

Garden City Nets, Youth Basketball Club

accio



YOUTH BASKETBALL CLUB

"Empowering dreams, one dribble, one pass, one shot at a time."

The Garden City Nets youth basketball team is dedicated to cultivating talent, character, and a passion for the game. We offer a structured and supportive environment that enables teamwork, discipline, courage, and family values for our young athletes on and off the court.

We currently work with 3rd/4th and 5th/6th boys and girls teams.

For additional information, please call/text 6206407773 or email GardenCityNets@gmail.com







Moneys in the special parks and recreation fund may be expended only for the purchase, establishment, maintenance or expansion of park and recreational services, programs and facilities.

Finney Coun	ONS MUST BE RECEIVED NO LATER THAN 5:00 P.M. ON JANUARY 31 Ity Clerk PO Box M 311 N. 9th Street Garden City, KS 67846 It version of this application is available at www.finneycounty.org/prgrant
Agency or Group Name:	Garden City Venom 9U Baseball Club 3024 7047 - A
Primary Contact Name:	Keith Rathbun
Mailing Address:	2816 N. Barons Place, Garden City, KS 67846
Phone Number:	(785) 312-4147 Email: keith.rathbun@centuryks.com
These funds will be un (USSSA & Hap Dumo	sed on all the associated team costs such as association fees ont), team insurance, entry fees for 6 tournaments, uniforms, and r first year for this team so there are many startup costs for equipment.
	erve residents outside of Finney County? nds be designated for Finney County residents.
Describe how will the fur	

If you were a recipient of these funds last year, please describe how the funds were used:

This is a first year team so no funds were recieved last year.

Application for Use of Alcohol Tax Funds 2024 Finney County Board of County Commissioners Supplementary Schedule A

		Price Each	Players/Coaches	Qty needed		
Uniform Expenses:						
Pants	\$	37.00	11	11	\$ 407.00	
Hats	\$	30.00	14	14	\$ 420.00	
Blue Jerseys	\$	45.00	11	11	\$ 495.00	
Grey Jerseys	\$	45.00	11	11	\$ 495.00	
Belts	\$	10.00	11	11	\$ 110.00	
Batting Helmet	\$	50.00	11	11	\$ 550.00	
						\$ 2,477.00
Equipment:	************					
Bucket Practice Balls	\$	150.00		2	\$ 300.00	
Box Tournament Balls	\$	50.00		3	\$ 150.00	
Bases	\$	125.00		1	\$ 125.00	
						\$ 575.00
Team Fees:						
Insurance	\$	175.00		1	\$ 175.00	
USSSA Registration	\$	55.00		1	\$ 55.00	
YMCA Batting cages rental	\$	100.00		10	\$ 1,000.00	
						\$ 1,230.00

Tournaments:					
Regular Season	\$ 325.00	5	\$	1,625.00	
State USSSA	\$ 431.00	1	\$	431.00	
					\$ 2,056.00
				-	
		Funds Ne	eded		\$ 6,338.00
		Funds Req	uested		\$ 2,000.00



Moneys in the special parks and recreation fund may be expended only for the purchase, establishment, maintenance or expansion of park and recreational services, programs and facilities.

Applicants are expected to provide a strategic description of how requested funds will be used and recipients are expected to provide documentation as to their success in fulfilling their commitment.

This form must be completed in its entirety. You may submit/attach additional information as desired.

APPLICATIONS MUST BE RECEIVED NO LATER THAN 5:00 P.M. ON JANUARY 31

Finney County Clerk | PO Box M | 311 N. 9th Street | Garden City, KS 67846 A digital version of this application is available at www.finneycounty.org/prgrant

Agency or Group Name: Garden City Venom 18U Baseball Club

Primary Contact Name: Stesha Rathbun

Mailing Address: 2816 N. Barons Place, Garden City, KS 67846

Phone Number: (785) 766-9911 Email: stesharathbun@gmail.com

Funding requested:

\$ 1,500.00

Please describe how requested funds will be used:

These funds will be used on all the associated team costs such as association fees (USSSA & Hap Dumont), team insurance, entry fees for 6 tournaments, and uniforms.

Does your organization serve residents outside of Finney County?

Describe how will the funds be designated for Finney County residents.

Please see attachment (Schedule A)

If you were a recipient of these funds last year, please describe how the funds were used:

All the funds that we recieved were used to pay for the association fees (USSSA & Hap Dumont), team insurance, entry fees for 8 tournaments, and uniforms.

Application for Use of Alcohol Tax Funds 2024 Finney County Board of County Commissioners Supplementary Schedule A

	Price Each	Players/Coaches	Qty needed		
Uniform Expenses:					
Pants	\$ 37.00	12	12	\$ 444.00	
Hats	\$ 30.00	15	15	\$ 450.00	
Royal Jerseys	\$ 45.00	12	12	\$ 540.00	
Grey/white Jerseys	\$ 45.00	12	12	\$ 540.00	
Belts	\$ 10.00	12	12	\$ 120.00	
Batting Helmet	\$ 50.00	12	12	\$ 600.00	
					\$ 2,694.00
Equipment:					
Bucket Practice Balls	\$ 150.00		1	\$ 150.00	
Box Tournament Balls	\$ 50.00		3	\$ 150.00	
					\$300.00
Team Fees:					
Insurance	\$ 175.00		1	\$ 175.00	
USSSA Registration	\$ 55.00		1	\$ 55.00	
					\$230.00

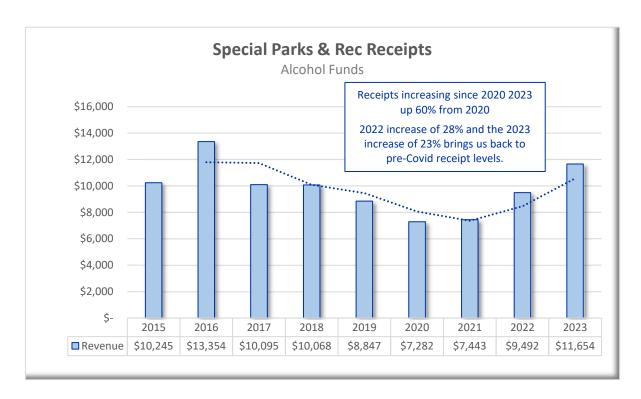
Fournaments:				
Regular Season	\$ 425.00	4	\$ 1,700.00	
State USSSA	\$ 700.00	1	\$ 700.00	
				\$ 2,400.00
		Funds Neede	ed	\$ 5,624.00
		Funds Reques	ted	\$ 1,500.00



PARKS & REC FUND HISTORY

		Actual	Actual	Year End Cash
Grant Year	Beginning Cash	Receipts	Disbursements	Available Funds
2015	\$ 5,276.00	\$ 10,244.88	\$ (10,200.00)	\$ 5,320.88
2016	\$ 5,321.00	\$ 13,354.45	\$ (7,932.00)	\$ 10,743.45
2017	\$ 10,743.00	\$ 10,095.45	\$ (14,950.00)	\$ 5,888.45
2018	\$ 5,889.00	\$ 10,068.28	\$ (12,000.00)	\$ 3,957.28
2019	\$ 3,957.15	\$ 8,846.65	\$ (10,000.00)	\$ 2,803.80
2020	\$ 2,803.80	\$ 7,282.00	\$ (8,750.00)	\$ 1,335.80
2021	\$ 1,335.80	\$ 7,442.70	\$ (4,000.00)	\$ 4,778.50
2022	\$ 4,778.50	\$ 9,492.12	\$ (8,415.00)	\$ 5,855.62
2023	\$ 5,855.62	\$ 12,121.96	\$ (7,998.00)	\$ 9,979.58
2024	\$ 9,979.58	\$ 10,000.00	\$ (15,000.00)	\$ 4,979.58

Estimates based on historical decline in receipts; one new establishment in 2024 Planned disbursements of \$10,000 in 2020 had to be cut due to lower than expected revenues



Historical Awards of Parks & Rec Grant Funds

Applicant/Recipient	2017	2018	2019	2020	2021		2022		2023
Beef Empire Days PRCA Rodeo Committee	\$ -	\$ 500.00	\$ 1,000.00	\$ -	\$ -	\$	-	\$	-
Boy Scout Troop 88 (now GC Ward Youth Group)	\$ -	\$ -	\$ 1,000.00	\$ -	\$ -	\$	-	\$	-
City of Holcomb	\$ 3,000.00	\$ 2,000.00	\$ -	\$ 2,000.00	\$ -	\$	935.00	\$	-
Finney County 4-H Horse Club	\$ -	\$ 1,000.00	\$ 1,000.00	\$ 1,000.00	\$ -	\$	935.00	\$	-
Finney County Blues Baseball Traveling Team	\$ -	\$ -	\$ -	\$ -	\$ 1,000.00	\$	935.00	\$ 1	,333.00
Garden City Comets	\$ 2,000.00	\$ -	\$ -	\$ -	\$ -	\$	-	\$	-
Garden City Family YMCA	\$ -	\$ -	\$ -	\$ -	\$ -	\$	-	\$	-
Garden City Recreation Commission	\$ -	\$ -	\$ -	\$ -	\$ -	\$	-	\$	-
Garden City Storm Youth Baseball	\$ -	\$ 1,000.00	\$ 1,000.00	\$ 1,000.00	\$ -	\$	-	\$	-
Garden City Ward Youth Group (formerly Boy Scouts)	\$ -	\$ -	\$ -	\$ 1,000.00	\$ -	\$	-	\$	-
Garden City Wrestling Club	\$ -	\$ -	\$ -	\$ 1,000.00	\$ -	\$	-	\$	-
GC Extreme Travel BB	\$ 2,000.00	\$ -	\$ -	\$ -	\$ -	\$	-	\$	-
GC Venom 10U Baseball Club	\$ -	\$ -	\$ 1,000.00	\$ -	\$ -	\$	935.00	\$	-
GC Venom 11U Baseball Club	\$ 1,950.00	\$ 1,000.00	\$ -	\$ 1,000.00	\$ -	\$	-	\$	-
GC Venom 12U Baseball Club	\$ -	\$ -	\$ 1,000.00	\$ -	\$ 1,000.00	\$	-	\$	-
GC Venom 13u Baseball Team	\$ -	\$ -	\$ -	\$ 1,000.00	\$ -	\$	935.00	\$	-
GC Venom 15U 16U Baseball Team	\$ -	\$ -	\$ -	\$ -	\$ -	\$	935.00	\$	-
GC Venom 8U Baseball	\$ -	\$ -	\$ -	\$ -	\$ -	\$	935.00	\$	-
GCHS Caddie Club	\$ -	\$ 1,000.00	\$ 1,000.00	\$ -	\$ -	\$	-	\$	-
Great Plains MakerSpace, Inc.	\$ -	\$ -	\$ -	\$ -	\$ -	\$	-	\$	-
Magic's H.O.P.E.	\$ 1,000.00	\$ 2,000.00	\$ 1,000.00	\$ 1,000.00	\$ 1,000.00	\$	935.00	\$ 1	,333.00
Miles of Smiles	\$ -	\$ -	\$ 1,000.00	\$ 1,000.00	\$ -	\$	935.00	\$ 1	,333.00
Redhawk Baseball & Softball Academy	\$ -	\$ 1,000.00	\$ -	\$ -	\$ -	\$	-	\$	-
Southwest Grapplers Wrestling Club	\$ 5,000.00	\$ 2,500.00	\$ 1,000.00	\$ -	\$ -	\$	-	\$	-
YMCA of Southwest Kansas	\$ -	\$ -	\$ -	\$ -	\$ -	\$	-	\$	-
Garden City Venom 14U Baseball Club	\$ -	\$ -	\$ -	\$ -	\$ 1,000.00	\$	-	\$ 1	,333.00
Magic Basketball	\$ -	\$ -	\$ -	\$ -	\$ -	\$	-	\$ 1	,333.00
Venom 9U Baseball	\$ -	\$ -	\$ -	\$ -	\$ -	\$	-	\$ 1	,333.00
Grand Total	\$ 14,950.00	\$ 12,000.00	\$ 10,000.00	\$ 10,000.00	\$ 4,000.00	\$ 8	8,415.00	\$ 7	,998.00



MEMORANDUM

TO: County Commission

THRU:

FROM: Mackenzie Phillips, Development & Administrative Coordinator

DATE: March 4, 2024

RE: 2024 Annual Spring Cleanup

DISCUSSION:

The Board of County Commissioners is asked to waive the \$2.00 per ton municipal waste fee for 2024 Annual Spring Cleanup.

BACKGROUND:

Finney County Public Works received a letter from the City of Garden City requesting Finney County to assist in the Spring Cleanup program by waiving the \$2.00 per ton municipal waste fee. The 2024 City Spring Cleanup will last from April 1st through April 12th, 2024.

Finney County receives \$2.00 per ton for municipal waste from the landfill. Waste Connections sends this money to the County on a quarterly basis. We have waived this fee for the City's cleanup in the past.

Staff requests that the Board also waive the \$2.00 per ton municipal waste fee for the residents of Finney County to haul unwanted items on the two Fridays during the City cleanup. This year, those dates will be April 5th and April 12th.

ALTERNATIVES:

- 1. The Board of County Commissioners may approve the waiver for the 2024 City and County Spring Cleanups.
- 2. The Board may not approve the waiver for the 2024 City and County Spring Cleanups.

RECOMMENDATION:

Staff recommends Alternative 1, approve the waiver for the 2024 City and County Spring Cleanups.

FISCAL And/Or POLICY IMPACT:

During the clean-up period, Finney County's cost is \$1.00 per ton (state fee) for municipal waste. The normal rate is \$49.00 per ton.

ATTACHMENTS:

Description

City of Garden City Request Spring Cleanup Advertisement



February 15, 2024

Manny Ortiz Mayor

Roy Cessna Commissioner

Bryce Landgraf Commissioner

Tom Nguyen Commissioner

Troy R. Unruh Commissioner

Matthew C. Allen City Manager

Finney County Public Works ATTN: Mackenzie Phillips

101 W. Maple

Garden City, KS 67846

Dear Ms. Phillips:

The City of Garden City would like to hold our Annual Spring Cleanup April 1st - 12th, 2024. We are asking Finney County to assist in this Program by waiving the \$2.00 per ton municipal waste fee.

If you have any questions, feel free to contact me at (620) 276-1260.

Thank you,

Tyler Patterson

Public Works Operations Manager

City Administrative Center

301 N. 8th P.O. Box 998 Garden City, KS 67846

620-276-1160

www.garden-city.org



FRIDAY, APRIL 5TH & FRIDAY, APRIL 12TH 8:00 AM - 5:00 PM

FINNEY COUNTY RESIDENTS MAY HAUL OFF UNWANTED ITEMS FOR \$1.00 PER TON!

TAKE YOUR ITEMS TO THE WESTERN PLAINS REGIONAL LANDFILL, LOCATED AT 1250 RACEWAY RD.

*MAY HAUL LESS THAN 1 TON, BUT THE MINIMUM CHARGE IS \$1.00

*MUST HAVE PROOF OF RESIDENCY IN FINNEY COUNTY TO GET THIS RATE

*TIRES AND WHITE GOODS MUST BE SEPARATED AND WILL BE CHARGE THE NORMAL GATE RATE

*NO COMMERCIAL USERS PLEASE





MEMORANDUM

TO: County Commission

THRU:

FROM: Gerry Hahn, Noxious Weeds Director

DATE: March 4, 2024

RE: 2023 Noxious Weed Annual Report

DISCUSSION:

The Board of County Commissioners is asked to consider and approve the 2023 Noxious Weed Annual Report.

BACKGROUND:

Noxious Weed is required by K.S.A 2-1316 to submit an Annual Noxious Weed Eradication Progress Report to the Kansas Department of Agriculture.

ALTERNATIVES:

- 1. The Board of County Commissioners may approve and sign the annual report.
- 2. The Board of County Commissioners may not approve and sign the annual report.

RECOMMENDATION:

Staff recommends Alternative 1, approve and sign the annual report.

FISCAL And/Or POLICY IMPACT:

None.

ATTACHMENTS:

Description

2023 Annual Report

ANNUAL NOXIOUS WEED ERADICATION PROGRESS REPORT

Instructions

PERSONNEL AND FINANCIAL SUMMARY – Fill in as many spaces as are applicable to your county.

Personnel

Monthly salary of the Noxious Weed Director This is optional but requested.

Budget

Mill levy for 2023 – If you are funded through a mill levy (County Noxious Weed Tax) enter the noxious weed mill levy here.

OR

2023 General Fund - Mill Equivalent – If you are funded through County General Funds, use the General Fund Mill Equivalent Calculator on the Weed Director's Resource Page (agriculture.ks.gov/WDResourcePage) to determine your general fund - mill equivalent and enter it here.

Do not fill in both spaces

REQUIRED INFORMATION

Expenditures

Chemical purchases – The amount you spent for purchasing cost share chemicals.

If your county sells chemicals through the voucher system, record the amount your county set aside for the voucher program last year.

This information is required.

Revenues

Chemical – The amount you brought in through cost share chemical sales.

If your county sells chemicals through the voucher system, record the total amount reimbursed to the retailer for submitted vouchers.

This information is required.

Equipment & Labor – The amount you brought in through equipment rentals and contract spraying. If you did not rent equipment or spray under contract last year, enter a zero.

This information is required.

CAPITAL OUTLAY FUND AND TOTAL ESTIMATED ACREAGE – Fill in as many spaces as are applicable to your county.

Capital Outlay Fund

If you made purchases from your Capital Outlay Fund last year, list each purchase individually, and list the total under Total Expenditures.

If you did not contribute to, or spend from, your Capital Outlay Fund last year, enter zeros under Receipts and Total Expenditures.

Total Estimated Acreage of Noxious Weeds

If your county has received approval from the Secretary of Agriculture to list one or more species as county option noxious weeds, list them under County Option and record the acreage by land ownership as you would for state-wide noxious weeds.

All survey data is required information.

TREATMENT SUMMARY AND ENFORCEMENT SUMMARY— Fill in as many spaces as are applicable to your county.

Treatment Summary

List the number of acres you treated for each noxious weed, including any county option noxious weeds approved by the Secretary of Agriculture last year.

All treatment data is required information.

HERBICIDE DISBURSEMENT SUMMARY AND SIGNATURES – Fill in as many spaces as are applicable to your county.

Herbicide Disbursement Summary

Fill out the table for herbicides you sold as cost share to landowners. If an herbicide you sold is not listed, add it to a blank line at the bottom.

If your county sells chemicals through the voucher system, record the total amount reimbursed to the retailer for each herbicide.

Check the appropriate box for the method of cost share sales conducted in your county.

This information is required.

NOXIOUS WEED TREATMENT WORKSHEET – Fill in as many spaces as are applicable to your county.

Fill out one worksheet for each weed treated last year, including county option weeds. Submit only those worksheets you filled out.

NOXIOUS WEED SURVEY WORKSHEET – Fill in as many spaces as are applicable to your county.

Fill out one worksheet for each weed found during your surveys last year, including county option weeds. Submit only those worksheets you filled out.

While no other information or forms are required to be submitted with the report, you may submit whatever additional information you would like.

Complete and submit the Management Plan using the form on the Weed Director's Resource Page (agriculture.ks.gov/WDResourcePage).

ANNUAL NOXIOUS WEED ERADICATION PROGRESS REPORT 2024; as required by KSA 2-1316.

County: Finney County

Noxious Weed Supervisor's Name: Gerry Hahn

Instructions: Complete and sign form. Submit a copy to Kansas Department of Agriculture by March 15, 2024.

NOXIOUS WEED DEPARTMENT PERSONNEL

Name	Job Title	% Time Spent on Noxious Weeds
Gerry Hahn	Director	75%
Bruce Ulrich	Tech 1	75%

Monthly salary of the Noxious Weed Director beginning January 1, 2024

\$ 5,198.26

FINANCIAL SU	IMMARY	
BUDGET		
Budget for 2023		\$92,797
Mil levy for 2023		0.176
OR		
2023 General Fund - Mill Equivalent (How many mills would your ge	eneral fund budget be equal to?)	
County valuation for 2023		
EXPENDITURES		
Personnel services		\$124,204
Contractual services		\$24,876
Commodities		
Chemical purchases	\$308,815	
Other commodities	\$12,128	
Total Commodities		\$320,943
Capital outlay		\$6,274
TOTAL EXPENDITURES		\$476,297
REVENUES		
Budgeted carryover (2022 to 2023)		\$350,685
County appropriation (Tax funds & others)		\$119,984
Current reimbursements		
Chemical	\$250,145	
Equipment & Labor	-	
Other	-	
Total reimbursements		\$250,145
Old accounts collected		-
OTAL REVENUE		\$720,814
		0044.547
Carryover to next year's budget (2023 to 2024)		\$244,517

CAPITAL OUTLAY FUND

Beginning Balance		\$120,654
Receipts		\$5,000
Expenditures	Identify Purchases:	
	Total Expenditures	-
Ending Balance		\$125,654

	TOTAL ESTIMATED ACREAGE OF NOXIOUS WEEDS										
	Private Lands	County Lands	Township Lands	State Lands	Federal Lands	City Gov. Lands	Total				
Category A											
Leafy Spurge											
Hoary Cress											
Pignut											
Quackgrass											
Kudzu											
Russian knapweed											
Subtotal											
Category B											
Canada Thistle	50			10							
Subtotal	50			10			60				
Category C											
Field Bindweed	41,500	2,500		1,000		100	45,100				
Musk Thistle	150						150				
Sericea Lespedeza											
Johnsongrass	14,000	1,000		150		50	15,200				
Bur Ragweed	3,000	50		10			3,060				
Subtotal	58,650	3,550		1,160		150	63,510				
County Option											
Subtotal											
TOTAL	58,700	3,550		1,170		150	63,570				

Annual Noxious Weed Eradication Progress Report Treatment Summary

County: Finney County	Year: 2023
-----------------------	------------

Acres Treated							
Noxious Weed	Private	County	Township	State	Federal	City	Total
Field Bindweed		838		505			1,343
Johnsongrass		315		55			370
Bur Ragweed		20					20
Musk Thistle	12						12
Canada Thistle	5						5
Totals	17	1,173		560			1,750

Acres Treated w	Acres Treated with Approved Non-Chemical Methods											
Noxious Weed	Biological		Mechanic									
Noxious Weeu					Total							
Totals												

ENFORCEMENT SUMMARY

Warning Notices	Enforcement Comments: No Enforcement for 2023.
Legal Notices	
Court Cases	
Diversion Agreements	
Accounts to Tax Roll	
Publish General Notice	

HERBICIDE DISBURSEMENT SUMMARY

Chemical	Purchase Price	Cost Share Price	Formulation (wet or dry)	Total Disbursed in gal., #, oz., etc.
2,4-D				
2,4-D LV Ester				
2,4-D Amine	\$18.45	\$15.68	Wet	2,040 Gal
Aminopyralid				
Dicamba	\$35.00	\$29.75	Wet	1,080 Gal
Glyphosate	\$17.00	\$14.45	Wet	1,095 Gal
Imazapic				
Imazapyr				
Metsulfuron-methyl				
Picloram	\$42.00	\$35.70	Wet	720 Gal
Quinclorac	\$162.50	\$138.13	Wet	360 Gal
Triclopyr				
Hi-Dep	\$26.25	\$22.31	Wet	720 Gal

Voucher Sales

Date

	SIGNATU	RES
We certify this is a correct copy of the	eCounty	Noxious Weed Program for 2023.
Ne certify that	is employed as	County Noxious Weed Director for 2024.
Chairman, Board of County	Commissioners	Date
County Commissioner		Date
County Commissioner		Date
County Commissioner		 Date

Direct Cost Share Sales

Noxious Weed Director

County: Finney County Year: 2023 Weed Treated: Field Bindweed

	JAN	FEB	MAR	APR	MAY	JUN	JUL	AUG	SEP	ОСТ	NOV	DEC	TOTALS
Enforcement													
Warning Notices													
Legal Notices													
Court Cases													
Diversion Agreements													
Acreage Treated by Land Ca	ategory	1	1		1	1							
Private Lands													
Wheat													
Corn													
Soybeans													
Grain Sorghum													
CRP													
Range/Pasture													
Other Crops													
Fallow													
Non-Agricultural													
County Lands						120	46	104	325	243			838
Township Lands													
State Lands								505					505
Federal Lands													
City Gov. Lands													
Total Acreage Treated						120	46	609	325	243			1,343
Transfer of the Assessment N	Jan Oba			_	_	_	_	_	_	_	_	_	_
Treatments with Approved N	von-Cne	emicai iv	letnoas		ı	ı							
Biological													
Mechanical													
- Moorianical													
Total Acreage Treated													

County: Fifilitelyint ounty Year: 2023 Weed Treated: Johnsongrass

	JAN	FEB	MAR	APR	MAY	JUN	JUL	AUG	SEP	ОСТ	NOV	DEC	TOTALS
Enforcement													
Warning Notices	T												
Legal Notices													
Court Cases													
Diversion Agreements													
Acreage Treated by Land	Category												
Private Lands													
Wheat													
Corn													
Soybeans													
Grain Sorghum													
CRP													
Range/Pasture													
Other Crops													
Fallow													
Non-Agricultural													
County Lands							41	48	123	103			315
Township Lands									1-4				
State Lands							33	22					55
Federal Lands													
City Gov. Lands													
Total Acreage Treated							74	70	123	103			370
Treatments with Approved	l Non-Che	mical M	lethods										
Biological													
Biological													
Mechanical													
Total Acreage Treated													

County: Finney County Weed Treated: Bur Ragweed Year: 2023 SEP APR JUN JUL AUG OCT NOV DEC **TOTALS** JAN **FEB** MAR MAY **Enforcement** Warning Notices Legal Notices Court Cases Diversion Agreements **Acreage Treated by Land Category** Private Lands Wheat Corn Soybeans Grain Sorghum CRP Range/Pasture Other Crops Fallow Non-Agricultural County Lands 20 20 **Township Lands** State Lands Federal Lands City Gov. Lands **Total Acreage Treated** 20 20 **Treatments with Approved Non-Chemical Methods Biological** Mechanical **Total Acreage Treated**

County: Finnes y County Year: 2023 Weed Treated: Musk Thistle

	JAN	FEB	MAR	APR	MAY	JUN	JUL	AUG	SEP	ОСТ	NOV	DEC	TOTALS
Enforcement	JAN	I LD	IVIAIX	Air	INA	3014	302	AUG	JEI	001	NOV	DEC	TOTALS
Warning Notices													
Legal Notices													
Court Cases													
Diversion Agreements													
Acreage Treated by Land C	Category												
Private Lands													
Wheat													
Corn													
Soybeans													
Grain Sorghum													
CRP													
Range/Pasture					6	6							12
Other Crops													
Fallow													
Non-Agricultural													
County Lands													
Township Lands													
State Lands													
Federal Lands													
City Gov. Lands													
Total Acreage Treated					6	6							12
Treatments with Approved	Non-Che	emical M	lethods										
Biological													
Biological													
Mechanical													
Total Acreage Treated													

Total Acreage Treated

County: Finney County **Year:** 2023 Weed Treated: Canada Thistle SEP MAR JUN AUG OCT NOV DEC **TOTALS** JAN **FEB APR** MAY JUL **Enforcement** Warning Notices Legal Notices Court Cases Diversion Agreements **Acreage Treated by Land Category** Private Lands Wheat Corn Soybeans Grain Sorghum CRP 5 Range/Pasture Other Crops Fallow Non-Agricultural County Lands **Township Lands** State Lands Federal Lands City Gov. Lands **Total Acreage Treated** 5 **Treatments with Approved Non-Chemical Methods** Biological Mechanical

NOXIOUS WEED SURVEY WORKSHEET

County: Finney County Year: 2023 Weed Surveyed: Field Bindweed

	JAN	FEB	MAR	APR	MAY	JUN	JUL	AUG	SEP	OCT	NOV	DEC	TOTALS
Acreage Infested by La	and Cate	gory		-	•	•	•	•	•	•	-	-	•
Private Lands													
Wheat													
Corn													
Soybeans													
Grain Sorghum													
CRP													
Range/Pasture					5	36	35	15.2	15.2	15.2			121.60
Other Crops													
Fallow					2	1.5	1.5						5
Non-Agricultural													
County Lands					0.1	3	0.2	0.6	0.6	0.6			5.1
Township Lands													
State Lands					3								
Federal Lands													
City Gov. Lands													
Total Acreage Infested					10.1	40.5	36.7	15.8	15.8	15.8			134.70

	Total Acreage Found Infested	-1-	Total Acreage Surveyed	X	Total Acreage of County	II	Estimated Acreage Infested	Noxious Weed Director's Adjustment of Estimated Acreage
Private Lands								
Wheat								8,500
Corn								2,500
Soybeans								500
Grain Sorghum								3,000
CRP								4,000
Range/Pasture	121.6						15,960	320.63
Other Crops			6,400	V	840,000			2,000
Fallow	5		0,100	Λ	010,000		656.25	3,000
Non-Agricultural								
Sub-Total of Private Lands								
County Lands	5.1						669.37	2,500
Township Lands								
State Lands	3						393.75	1,000
Federal Lands								
City Gov. Lands								
Total Estimated Acreage							17,679.37	45,100

NOXIOUS WEED SURVEY WORKSHEET

County: Finney County Year: 2023 Weed Surveyed: Johnsongrass

	JAN	FEB	MAR	APR	MAY	JUN	JUL	AUG	SEP	OCT	NOV	DEC	TOTALS
Acreage Infested by La	and Cate	egory	•		<u> </u>	<u> </u>				•			•
Private Lands													
Wheat													
Corn													
Soybeans													
Grain Sorghum							2	2	2	2			8
CRP													
Range/Pasture													
Other Crops													
Fallow													
Non-Agricultural													
County Lands													
Township Lands													
State Lands													
Federal Lands													
City Gov. Lands													
Total Acreage Infested							2	2	2	2			8

_	Total Acreage Found Infested	÷	Total Acreage Surveyed	X	Total Acreage of County	II	Estimated Acreage Infested	Noxious Weed Director's Adjustment of Estimated Acreage
Private Lands								
Wheat								1,000
Corn								3,000
Soybeans								500
Grain Sorghum	8						1,050	5,000
CRP								1,000
Range/Pasture								1,500
Other Crops		•	6,400	V	840,000			500
Fallow			6,400	Λ	010,000			100
Non-Agricultural		•						350
Sub-Total of Private Lands								
County Lands								1,000
Township Lands								
State Lands		1						150
Federal Lands		1						
City Gov. Lands		1						50
Total Estimated Acreage							1,050	15,200

NOXIOUS WEED SURVEY WORKSHEET

County: Finney County Year: 2023 Weed Surveyed: Bur Ragweed

	JAN	FEB	MAR	APR	MAY	JUN	JUL	AUG	SEP	OCT	NOV	DEC	TOTALS
Acreage Infested by La	and Cate	egory	•		<u> </u>	<u> </u>	<u> </u>			•			•
Private Lands													
Wheat													
Corn													
Soybeans													
Grain Sorghum													
CRP													
Range/Pasture													
Other Crops													
Fallow						0.5	1.5	1.5	1.5				5
Non-Agricultural													
County Lands													
Township Lands													
State Lands													
Federal Lands													
City Gov. Lands													
Total Acreage Infested						0.5	1.5	1.5	1.5				5

	Total Acreage Found Infested	÷	Total Acreage Surveyed	X	Total Acreage of County	II	Estimated Acreage Infested	Noxious Weed Director's Adjustment of Estimated Acreage
Private Lands								
Wheat								300
Corn								
Soybeans								
Grain Sorghum								
CRP								1,000
Range/Pasture								1,000
Other Crops			6,400	V	840,000			20
Fallow	5		0,400	Λ	040,000		656.25	
Non-Agricultural		•						23.75
Sub-Total of Private Lands								
County Lands								50
Township Lands		1						
State Lands		1						10
Federal Lands		1						
City Gov. Lands		1						
Total Estimated Acreage							656.25	3,060



TO: County Commission

THRU:

FROM: Gerry Hahn, Noxious Weeds Director

DATE: March 4, 2024

RE: 2024 Noxious Weed KDOT Agreement

DISCUSSION:

The Board of County Commissioners is asked to review and authorize the Chairman to sign the 2024 KDOT Agreement for spraying noxious weeds.

BACKGROUND:

The approval of this agreement will allow Noxious Weed to spray state highways. State highways are typically sprayed from July to September, depending on the weather conditions. The State's fiscal year starts in July.

ALTERNATIVES:

- 1. The Board of County Commissioners may approve and authorize the Chairman to sign the agreement.
- 2. The Board of County Commissioners may not approve and authorize the Chairman to sign the agreement.

RECOMMENDATION:

Staff recommends Alternative 1, approve and authorize the Chairman to sign the agreement.

FISCAL And/Or POLICY IMPACT:

Finney County will be reimbursed by the State for herbicide used at 100% of cost and will be charged for labor and equipment.

ATTACHMENTS:

Description

KDOT Contract



121 North Campus Drive Garden City, KS 67846

Calvin E. Reed, P.E., Secretary Ronald F. Hall, P.E., District Engineer kdot#publicinfo@ks.gov http://www.ksdot.gov

Phone: 620-765-7074 Fax: 620-276-2333

Laura Kelly, Governor

December 20, 2023

Finney County Noxious Weed Dept 101 West Maple Garden City, KS 67846-0450

Re: Noxious Weed Agreement

Dear Noxious Weed Supervisor,

The Kansas Dept. of Transportation again requests that you include highway right-of-way within your county in your noxious weed eradication program.

Please find attached Form No. 322, Revised 1-19 Agreement, to Treat Noxious Weeds. The agreement form complies with the Kansas Statutes and Methods and Regulations of the Noxious Weed Division of the Board of Agriculture. Please complete the form in full including your total hourly cost for equipment rental and labor. Also, please include the brand name, size, and model of spraying equipment you use.

Please have your Board of County Commissioners execute the agreement and return it to Joe Finley, District Maintenance Engineer, Kansas Dept. of Transportation, 121 North Campus Drive, Garden City, KS 67846. This office will make copies and distribute after all necessary signatures are obtained. Your early consideration of this matter is appreciated.

Thank you for your continued cooperation.

Sincerely,

Joseph E. Finley, P.E.

District Maintenance Engineer

Joseph E. Finley

JEF/dam Enclosure

cc: Area Engineer

File

KANSAS DEPARTMENT OF TRANSPORTATION BUREAU OF MAINTENANCE

COUNTY AGREEMENT TO TREAT NOXIOUS WEEDS

	This agreement made and entered into this	day of	, 20, by and between the				
Board of	County Commissioners of	County, hereinafter referr	ed to as County, and the Kansas Secretary of Trans-				
portation	n, hereinafter referred to as Secretary. The Kansa						
	WHEREAS, The Kansas Legislature has declare	ed certain weeds to be Noxious W	eeds (see Kansas Noxious Weed Law), and				
KDOT d	WHEREAS, The County desires to treat noxidesires to retain the County to spray and treat such	ous weed infested areas on State F	lighway Rights-of-Way within said County and the				
will prov	i State Highway rights-of-way in the County. A	condition of the fulfillment of the Satisfactory performance is define	ment, where in the County shall treat all noxious agreement requires that treatment by the County as as preventing the production of viable seed and/or				
	NOW, THEREFORE, in consideration of the	e premises, the parties hereto agree	as follows:				
1.		ineer or the authorized representat	ive, prior to each treatment on highway right-of-				
2	The County spraying operation may include a	dye in the chemical mixture to alle	ow easy identification of areas treated.				
3.	A representative of the KDOT shall make periodic field inspections to check treated areas. A field log and record will be maintained by the KDOT indicating dates treated and inspected, location and size of areas, type of noxious weeds, apparent affect of treatment and other pertinent comments. Approval by the KDOT representative shall be required before the County will be paid for treatment.						
4.	Schedule of Cost: The County shall provide al dye, labor and equipment to treat noxious week Labor and equipment costs are as follows:	ll chemicals (includes herbicides, s ds. Chemicals and dye are to be pa	surfactants and drift control materials as required), rovided at the County's cost.				
	LABOR COST	COST	*EQUIPMENT RENTAL TYPE AND SIZE				
	60.08 /hr. operator	60.00 /hr.	Form F-450 600 gallon sprayer				
			FORD F-350 300 gullon sprayer				
	60.00 /hr. operator	60.00 /hr.	FORD F-350 300 gallon sprayer				
	•						
	*Spraying equipment will have cab	mounted flashing (or rotating) saf	ety lights				
5.	dye furnished, plus actual cost of treating noxi	ious weeds hased on equipment re-	a itemized bill for wholesale cost of chemicals and ntal and labor costs for areas of satisfactory ting noxious weeds will be made to the County by				
6.	Record of Work: The County representative do	oing the work shall:					
	Record size, location and type Record amount and kind of che Record dates chemicals were a	of noxious weed areas treated. emicals applied on each area. applied.					

Maintain Report of Noxious Weed Treatment DOT FORM NO. 322-A, which shall be submitted to the KDOT

Maintain records until all claims are paid, but in no case less than the three year statutory time. Make all records available for KDOT audit, when so requested by KDOT.

within 1 to 2 weeks after treatment.

Rev. 1-19

7. Chemicals, approved for use on highway right-of-way are listed below.

BY __

	<u>CHEMICAL</u>	TRADE NAME	RATE OF APPLICATION (metric)
	2, 4-D (amine or ester) (a)	numerous	1 to 2 lb. Equiv./acre (1.1 to 2.2 kg/ha)
	Glyphosate (b)	numerous	1 1/2 lb. Equiv./acre (1.7 kg/ha)
	MSMA	numerous	3 to 5 lb. Equiv./acre (3.8 to 5.6 kg/ha)
	Sulfometuron (c)	Oust	3 to 6 ounces/acre (.21 to .42 kg/ha)
	Picloram	Tordon	rate depends upon weed species
	Chlorsulfuron	Telar	1/2 to 1 oz./acre (0.035 to 0.070 kg/ha)
	Imazapyr	Arsenal/Habitat	1/4 lb. Active/acre (0.28 kg/ha)
	Metsulfuron Methyl	Escort	rate depends upon weed species
	Triclopyr (d)	Garlon	1/4 to 1/2 lb./acre (0.28 to 0.56 kg/ha)
	Fluizafop P butyl + Fenoxiprop	Fusion	7 to 9 fl. oz. per acre (83.8 to 107.75 ml/ha)
	Imazapic (e)	Plateau	rate depends upon weed species
	Quinclorac (f)	Paramount/Drive Outrider	rate depends upon weed species and desirable grass species
	Sulfosulfuron (g)	Milestone	rate depends upon desirable grass species
	Aminopyralid (h)	Vista XRT	rate depends upon weed species
	Fluroxypyr		follow the product label recommendations
	· ·		ionow the product label recommendations
			•
	(a) May be used alone or in combinatio(b) (Round-up)		
	(c) Spot treatment only (d) Sericea lespedeza (e) Do not use where cool season grasso (f) Fall bindweed control (g) Do not use for more than 3 consecut		
	(d) Sericea lespedeza		
	(e) Do not use where cool season grasse	es are the desired species	
	(f) Fall bindweed control		
	 (g) Do not use for more than 3 consecut (h) Musk, bull and Canada thistle 	tive seasons	
	(ii) Wiusk, buil and Canada linstic		
		•	
	There may be other trade names for the h	nerbicides listed.	•
		•	
			•
8.	Chemicals shall be mived and applied as	recommended by the manufactu	rer and in accordance with approved methods contained in
٥,	the "Official Regulations" issued by the		
	the Official Regulations issued by the	cansas Department of Agricultur	6.
9.	The County parees to provide this service is	n a warkmanlika mannar ta ha in a	trict conformance with the instructions for handling and applying
<i>J</i> .			ons that may occur in the performance thereof.
	noxious weed encinicals and to be responsi	bic for any negligent acts of offission	ons that may occin in the performance thereor.
.10.	The Country's amoraine continuous shall be	annium ad weigh male manuage d'ameleur	high interests and a factor of the control of the c
.10.			high-intensity rotating, flashing, oscillating, or strobe light.
	Safety lights shall be visible from all direct	ions and not obstructed from view	by tanks and equipment mounted to or towed behind the
	spraying equipment. If a safety concern has	s been raised, and at the direction of	f KDOT personnel, the County will be responsible for supplying
			KDOT Highway Sign Manual. All workers shall wear approved
	_		ADOT Anguway Sign Manual. All workers shall wear approved
	safety vests according to 23 CFR 634, "Wo	orker Visibility".	n i
	The second secon	• . •	
11.	This agreement shall terminate December	er 31st of this year, except records	s shall be maintained in accordance with Section Six above.
			o the other. It is agreed further that this contract can be
			30-day written notice to the contractor prior to December
	21st of the current year. The centraster of	ne option of the Secretary upon a .	ms of the renewal will remain the same unless either party
	determines that the union of the character a	nd the Secretary agree that all ter	ms of the renewal will remain the same unless either party
	determines that the price of the chemical	s should be re-negotiated.	
This agr	eement is officially adopted by the Board of	f County Commissioners and reco	orded in the official records of the proceedings of said Board.
In witne	ss whereof the parties have caused this Agre	eement to be executed by their du	ly authorized officers or representatives.
SECRE	TARY OF TRANSPORTATION	THE I	BOARD OF COUNTY COMMISSIONERS
		•	
		•	
BY		BY	
	District Engineer		Title:

Rev. 1-19 DOT Form 0322



TO: County Commission

THRU:

FROM: Gerry Hahn, Noxious Weeds Director

DAT E: March 4, 2024

RE: 2024 Herbicide Bids

DISCUSSION:

The Board of County Commissioners is asked to approve the 2024 Herbicide Bid from all three vendors.

BACKGROUND:

The Noxious Weed Department advertised for the 2024 Herbicides on February 10, 2024. Bids were opened at 10:00 a.m. on February 26, 2024 at the Public Works office. Three bids were received from Van Diest, Nutrien Solutions, and Sims Fertilizer & Chemical. It was noted within the bid specifications that each item would be considered separately.

These herbicides will be used for the 2024 spraying season and chemical sales.

ALTERNATIVES:

- 1. The Board of County Commissioners may approve all bids.
- 2. The Board of County Commissioners may reject all bids.

RECOMMENDATION:

Staff recommends Alternative 1, to approve all bids. Approving all three bids will allow the County to order each chemical separately based on the low bid and availability.

FISCAL And/Or POLICY IMPACT:

\$200,000 is allocated in the current budget for chemical purchases.

ATTACHMENTS:

Description

Van Diest Bid Sims Bid Nutrien Bid

VAN DIEST SUPPLY CO.

Serving Agriculture Since 1956

1434 220th Street P.O. Box 610 Webster City, IA 50595-0610

Phone Orders: 1-800-779-2424 Phone: 1-515-832-2366

FAX: 1-515-832-2955

February 21, 2024

Finney County Noxious Weed Department

Gerry Hahn:

Included with this letter is a copy of our bid for your 2024 herbicide request and also my internal worksheet with some extra information included.

Most of these products are in stock in the Van Diest Supply System as of today for almost immediate delivery. Some would need to move from one warehouse to another depending on when an order is placed. Buccaneer is a very fluid product with the amount of Ag Sales we get from day to day so I give us some lee-way in time on it but if it was ordered today we'd deliver it tomorrow if needed. I doubt you will find a more prompt delivery company as a whole than we are on these products. There are always times when some large orders have dried us up and there is a short wait. But those times look to be less and less as we enter into 2024.

Thank you for this opportunity. I personally take the level of service for selling some chemicals to anyone to include help with programs, use and recommendations for how to use and alternative suggestions. Over time I trust I will be able to give help and prove to be a trusted partner to Finney County.

Once results and tabulations are made, a copy of those sent back to me will be very helpful for making sure we remain competitive and relevant. And most importantly we look forward to delivering to you what you choose to order from VDSC.

Best Regards,

Scott Benfer /

Area Manager

Van Diest Supply Company

785-643-4336

scott.benfer@vdsc.com

FINNEY COUNTY NOXIOUS WEED DEPARTMENT

101 WEST MAPLE STREET GARDEN CITY, KANSAS 67846 (620) 272-3692 ghahn@finneycounty.org Gerry Hahn Director

2024 HERBICIDE BID SHEET

	SHEET
DEALER Van Diest Supply Co REPRESENTATIVE Scott Benfer	2-21-24
	-
PRICES HONORED UNTIL Hope for yours	season or until a supplier change,
2,4-D AMINE 4# 7 2.5 GALLON CONTAINERS (PALLET)	\$PER GALLON
2,4-D AMINE 4# Brand 250 GALLON TOTES	\$ 11, 59 PER GALLON
2,4-D LV 6# 2.5 GALLON CONTAINERS	\$ 15.74 PER GALLON
Hi-Dep 2,4D 2.5 GALLON CONTAINERS (PALLET)	\$ 30, 49 PER GALLON
DICAMBA 4# (Agni - Star) 2.5 GALLON CONTAINER	s \$ 25.49 PER GALLON
PICLORAM (Torday 22 K) 2.5 GALLON CONTAINE Quinstar OF 445#	RS \$ 50.89 PER GALLON \$ 32.45 PER POWAD
OUINCLORAC (name Quin stan 44) 2X2 5 GALLON	\$ /6/+89 PER GALLON
QUINCLORAC 75% (name Quinclone 75 OF (6x1 pound)	\$ 3429 PER POUND
Imazapyr (Arsenal, Polaris or similar roadside label)	
IMAZAPYR 2.5 gal size (Name France Pyr ISL)	\$ 58, (9 PER GALLON
MSO + Drift control. 2.5 gal size (Name Lock + ite MSO	\$ 26.03 PER GALLON
MSO 1 gal size (Name Sun wet 2x2.5 gal) GLYPHOSATE (4#/gal or more/with full surfactant load)	\$ 15.39 PER GALLON
GLYPHOSATE 2.5 gal size (Name Buccaneer Plus	\$
GLYPHOSATE 250 GALLON TOTE (Name By Coanger Plas	11
GLYPHOSATE NON-AG 2.5 gal size (Name Ranger PRO)	\$14.64PER GALLON
WATER CONDITONING AGENT 2.5 gal size (Name Garling)	\$6-54PER GALLON
Gardian 2-29al size	20.52 per GALLON

List below other herbicide offerings such as bulk containers or adjuvants that may not be named above.

Trophy Gold

3459 PerGALLON

Van	Orest Supply Ca	2-21-24	
FREELAXX	2.5 gallon containers	s 32,75	PER GALLON
FREELAXX	250 Gallon Tote	\$ 32, 75	PER GALLON
PRODIAMINE 65WDG (Quali Pro)	5 pound containers	\$ 14.89	PER POUND
BROMACIAL-DIURON 40/40	6 pound containers	\$ 9.79	PER POUND
Brewer 90/10	2.5 gallon container	\$ 9.84	PER GALLON
PLAINVIEW	2.5 gallon container	\$ 295.68	PER GALLON
TERRAVUE all sizes samepare	୧ # <u>- 4.4 [#] ×4</u> container	\$ 92.00	PER POUND
DETAIL	1 gallon container	\$ 738.00	PER GALLON
ESCORT	8 oz container	\$ 1.87	PER OUNCE
VAPORGUARD Vapor-Shield	2.5 gallon container	\$ 12.34	PER GALLON
ESPLANADE	1qt container	\$ 4/5.36	PER QUART
ESPLANADE	2.5 gallon container	\$ 1509,12	PER GALLON
* MILESTONE also SEE what stone Below	2.5 gallon container	\$ 290.00	PER GALLON
These are some of the chemicals appro the pound or gallon (example 2.5 gallon please specify (example 30 gallon drun	container or 2 pound container)	e of chemical and specify and price per unit. If the	/ if it is sold by re are larger units
Chlorsulfuron Name Telar XF	- ,	\$ 13,29	PER 07
	(0,0)		PER GAL PER GAL
Diflufenzopyr Name Overdrive Includes Dicamba	container_ 7.5 LB	<u> </u>	PER
Fenoxaprop Name Acclaim Ext	fra_containerl_gal	\$ 604,89	PER GAL
Fluazifop-P-Butyl Name Fusilade			
Foramsulfuron Name Revolver Derigo	container 87 FL 07	9.69	PER BTL
Imazapic Name Panor amic	container 4x 199	1 \$ 111.79	PER GAL
what stone 2x 2/2 g	allon \$26	,5.00 PER	GAL
6 x 1 gu	ant 6	625 PER	QRT 2

Nicosulfuron Name Pastora + MsM	container 20 oz.	\$ 17, 10	PER 0 Z
Primisulfuron Name	_ container	\$_NoBid	_PER
Quizalofop-P Name First act			
Rimusulfuron Name Lanamie 25	PF container 16 02	se) \$ 3.29	_PER_07_
BASE Sethoxydim Name <u>Segment</u> II	container 21 gal	\$ 282.59	_PER_G AZ
Sulfometuron Name Qust XP	container48 _{o.z.}	\$ 1.69	_PER_ 07
Sulfosulfuron Name Outrider	container_ ²⁰ o 2	s 14.69	_ PER
SIGNED SCOTT Senfor DEALER REPRESENTATIVE	VOSC DATE	February 2	2024
Each item will be considered separately. state and federal requirements for the maproducts and MSDS sheets for all products	All materials being sup aterials being specified	. Bidders shall supp	e current ly labels of

Note; Delivery location of the Finney County Noxious Weed Department is at the intersection of Maple Street and Anderson Road, southwest of Garden City. Address of that facility is 3180 West Maple Street. No mail is received at 3180 West Maple Street. Send all correspondence to 101 West Maple Street.

Thank you for this opportunity!

VAN DIEST SUPPLY COMPANY

Serving Agriculture Since 1956

Scott Benfer

Kansas Specialty Products Area Manager

Van Diest Supply Company

P.O. Box 610 Webster City, IA 50595

(785) 643-4336 / Mobile

scott.benfer@vdsc.com

	- 110001	Jity, 177 00				30011.50111	CI (CV VUSC.COIII	
Date:	Echmi	any 24 2024	QU	Eron chinning an and	of \$750.0	O or man		
Date:	rebrua	ary 21, 2024		Free shipping on orders of \$750.00 or more.				
Customer:	Finney	County Nox	ious Weed Department	Shipping Instructions:				
Customer #:	266783			QUOTE				
City, ST:	-	n City, KS		Phone:		272-3692-O		
Contact:	Gerry						Net 30 Days	
County: Warehouse:	Garde			E-Mail: E-Mail:	gnann@iir	neycounty.c	org	
Product Number	Qty	Package Size	Product De		Unit	2024 Price	Total Per Item	
781208		2 X 2.5 GAL	4# AMINE* 2,4-D (CB)		GAL	\$11.89	\$0.00	
783208		250 GAL	4# AMINE* 2,4-D (CB) NOI	N-RETURNABLE	GAL	\$11.59	\$0.00	
828408		2 X 2.5 GAL	6# L.V. ESTER 2,4-D (CB)		GAL	\$15.74	\$0.00	
371508		2 X 2.5 GAL	HI-DEP		GAL	\$30.49	\$0.00	
281808		2 X 2.5 GAL	DICAMBA (AGRISTAR) (4 FORMULATION)	LB./GAL. DMA SALT	GAL	\$25.49	\$0.00	
705808		2 X 2.5 GAL	TORDON 22K (RUP)		GAL	\$50.89	\$0.00	
603508		4 X 5 LB	QUINSTAR 75DF (AG, R&I RIGHTS-OF-WAY LABEL)	LB	\$32.45	\$0.00		
625508		2 X 2.5 GAL	QUINSTAR 4L (AG, R&P, (RIGHTS-OF-WAY LABEL)	GAL	\$161.89	\$0.00		
603808		6 X 1 LB	QUINCLORAC 75DF (QUA ROADSIDE & V.M. LABEL)	LB	\$34.29	\$0.00		
318708	×	2 X 2.5 GAL	ECOMAZAPYR 2 SL HERE (AQUATIC & V.M. LABEL)	BICIDE (2 LB./GAL.)	GAL	\$58.19	\$0.00	
413408		2 X 2.5 GAL	LOCKTITE MSO (CB)		GAL	\$26.03	\$0.00	
640008		4 X 1 GAL	SUNWET (MSO) (WITH AC	QUATIC LABEL)	GAL	\$15.39	\$0.00	
657608		2 X 2.5 GAL	SUNWET (MSO) (WITH AC	QUATIC LABEL)	GAL	\$13.39	\$0.00	
200408		2 X 2.5 GAL	BUCCANEER PLUS		GAL	\$12.89	\$0.00	
199208		265 GAL	BUCCANEER PLUS (NON-	RETURNABLE)	GAL	\$11.79	\$0.00	
604808		2 X 2.5 GAL	RANGER PRO (BAYER -V.	M. & TURF LABEL)	GAL	\$14.64	\$0.00	
353808		2 X 2.5 GAL	CORNBELT GARDIAN PLU	JS (RWMAX COMP.)	GAL	\$6.54	\$0.00	
351808		2 X 2.5 GAL	CORNBELT GARDIAN (RW	/MAX COMP.)	GAL	\$20.52	\$0.00	
727208		2 X 2.5 GAL	TROPHY GOLD (CB) (WITH	H AQUATIC LABEL)	GAL	\$34.59	\$0.00	
			QUO	ге				
	There v	vill be a 3.25	5% surcharge for all cre	dit card purchases.		TOTAL:	\$0.00	
	_							

Orders under \$750 will incur a \$75 delivery charge NET 15 DAYS.

PRICES SUBJECT TO CHANGE WITHOUT NOTICE. PRICE DETERMINED AT TIME OF SHIPMENT

Quoted By : Scott Benfer 785-643-4336 scott.benfer@vdsc.com



CORNBELT Family of Quality Products

AMERICAN Owned Since 1956

VETERAN Owned Company

VAN DIEST SUPPLY COMPANY

Serving Agriculture Since 1956

Scott Benfer

Kansas Specialty Products Area Manager

Van Diest Supply Company

P.O. Box 610 Webster City, IA 50595

(785) 643-4336 / Mobile

scott.benfer@vdsc.com

	QU	OTE				
Date:	February 21, 2024	Free shipping on orders	Free shipping on orders of \$750.00 or more.			
Customer:	Finney County Noxious Weed Department	Shipping Instructions:				
Customer #:	26678300		QUOTE			
City, ST:	Garden City, KS	Phone:	620-271-3776-M 620-272-3692-O			
Contact:	Gerry Hahn		Payment Terms: Net 30 Days			
County:	Finney	E-Mail:	ghahn@finneycounty.org			
Warehouse:	Garden City	E-Mail:				

Warehouse:	Garder	n City	E-Mail:				
Product Number	Qty	Package Size	Product De	escription	Unit	2024 Price	Total Per Item
356108		2 X 2.5 GAL	FREELEXX HERBICIDE (3 CHOLINE) (LABELED FOR		GAL	\$32.75	\$0.00
355108		250 GAL	FREELEXX HERBICIDE (3 CHOLINE) (LABELED FOR		GAL	\$32.75	\$0.00
578308		6 X 5 LB	PRODIAMINE 65 WDG (QU + V.M. LABEL)	JALI-PRO) (FULL T & O	LB	\$14.89	\$0.00
197908		6 LB	BROMACIL- DIURON 40/4	0	LB	\$9.79	\$0.00
198908		2 X 2.5 GAL	BREWER 90-10 (90% N.I.S LABEL)	S.) (WITH AQUATIC	GAL	\$9.84	\$0.00
538408		2 X 2.5 GAL	PLAINVIEW SC HERBICID AMINOCYCLOPYRACHLO		GAL	\$295.68	\$0.00
707910		4 X 4.4 LB		TERRAVUE HERBICIDE (FOR GOVERNMENT AGENCIES IN KS & NE ONLY)		\$92.00	\$0.00
379308		2 X 1 GAL	,	DETAIL HERBICIDE (USE 1 TO 2 FL. OZ./ACRE IN FANK MIX FOR RAPID B.W. BURNDOWN)		\$738.00	\$0.00
314108		8 X 8 OZ	ESCORT XP		OZ	\$1.87	\$0.00
770508		2 X 2.5 GAL	VAPOR-SHIELD (CB) (VOL AGENT FOR DICAMBA PR		GAL	\$12.34	\$0.00
323108		4 X 1 QT	ESPLANADE 200 SC (CON LBS./GAL. INDAZIFLAM)	ICENTRATE) (1.67	QT	\$415.36	\$0.00
323008		2 X 2.5 GAL	ESPLANADE 200 SC (CON LBS./GAL. INDAZIFLAM)	CENTRATE) (1.67	GAL	\$1,509.12	\$0.00
427410		2 X 2.5 GAL	MILESTONE (FOR GOVER CO, ID, KS, MT, NE, ND, SI		GAL	\$290.00	\$0.00
892108		2 X 2.5 GAL	WHETSTONE HERBICIDE		GAL	\$265.00	\$0.00
892308			WHETSTONE HERBICIDE (SQUEEZE & MEASURE BOTTLE)		QT	\$66.25	\$0.00
			01107	-			
			QUOT	-			

There will be a 3.25% surcharge for all credit card purchases.

TOTAL:

\$0.00

Orders under \$750 will incur a \$75 delivery charge NET 15 DAYS.

PRICES SUBJECT TO CHANGE WITHOUT NOTICE. PRICE DETERMINED AT TIME OF SHIPMENT

Quoted By : Scott Benfer 785-643-4336 scott.benfer@vdsc.com



CORNBELT Family of Quality Products

AMERICAN Owned Since 1956

VETERAN Owned Company

VAN DIEST SUPPLY COMPANY

Serving Agriculture Since 1956

Scott Benfer

Kansas Specialty Products Area Manager

(785) 643-4336 / Mobile

Van Diest Supply Company

P.O. Box 610 Webster City, IA 50595

scott.benfer@vdsc.com

P.O. Box 61	0 Webst	er City, IA 50				scott.benf	er@vdsc.com	
			QU	OTE				
Date:	Februa	ary 21, 2024		Free shipping on order	s of \$750.0	0 or more.		
Customer:	Finney	County Nox	ious Weed Department	Shipping Instructions:				
Customer #:	266783	300			QUOTE		***************************************	
City, ST:	Garde	n City, KS		Phone:	620-271-3	776-M 620-	272-3692-O	
Contact:	Gerry I	Hahn			Payr	ment Terms:	Net 30 Days	
County:	Finney			E-Mail:	ghahn@fii	neycounty.	org	
Warehouse:	Garder	n City		E-Mail:				
Product Number	Qty	Package Size	Product De	escription	Unit	2024 Price	Total Per Item	
695408		8 X 8 OZ	TELAR XP (WITH R&P LA	BEL)	OZ	\$13.29	\$0.00	
710908		2 X 2.5 GAL	TRANSLINE		GAL	\$164.79	\$0.00	
697008		1 GAL	SPUR HERBICIDE (ALBAU	JGH)	GAL	\$124.79	\$0.00	
567408		4 X 7.5 LB	OVERDRIVE		LB	\$41.19	\$0.00	
122608		4 X 1 GAL	ACCLAIM EXTRA	GAL	\$604.89	\$0.00		
360408		4 X 1 GAL	FUSILADE DX (AG LABEL)	GAL	\$147.21	\$0.00		
360508		8 X 1 QT	FUSILADE II (T&O + V.M. H ACTIVE)	QT	\$77.29	\$0.00		
613908		4 X 87 FL. OZ	REVOLVER HERBICIDE	REVOLVER HERBICIDE			\$0.00	
269308	4	4 X 60 OZ BTI	DERIGO WDG HERBICIDE ACTIVES)	(CONTAINS THREE	OZ	\$9.69	\$0.00	
568808		4 X 1 GAL	PANORAMIC 2SL		GAL	\$111.79	\$0.00	
567908		8 X 20 OZ	PASTORA HERBICIDE (NI	COSULFURON + MSM)	OZ	\$17.10	\$0.00	
320908		2 X 2.5 GAL	FIRSTACT		GAL	\$114.35	\$0.00	
398408			LARAMIE 25DF HERBICIDI F/V.M. + RANGELAND RES		oz	\$3.29	\$0.00	
515108		2 X 2.5 GAL	SEGMENT II (BASF)		GAL	\$282.59	\$0.00	
567108		8 X 48 OZ	OUST XP		OZ	\$1.69	\$0.00	
566908		10 X 20 OZ	OUTRIDER (AG. & V.M. LA	BELED COMBINED)	OZ	\$14.69	\$0.00	
			QUO.	ΓE				
	There v	vill be a 3.25	5% surcharge for all cred	dit card purchases.		TOTAL:	\$0.00	
rdere under	\$750 wi	Il incur a \$75	delivery charge NET 45					

Orders under \$750 will incur a \$75 delivery charge NET 15 DAYS.

PRICES SUBJECT TO CHANGE WITHOUT NOTICE. PRICE DETERMINED AT TIME OF SHIPMENT

Quoted By : Scott Benfer 785-643-4336 scott.benfer@vdsc.com



CORNBELT Family of Quality Products

AMERICAN Owned Since 1956

VETERAN Owned Company

FINNEY COUNTY NOXIOUS WEED DEPARTMENT

101 WEST MAPLE STREET GARDEN CITY, KANSAS 67846 (620) 272-3692 ghahn@finneycounty.org Gerry Hahn Director

2024 HERBICIDE BID SHEET

		2024 HERBICIDE BID	SHE			
DEALER Sims	FERT ILIZER	É CHEMICAL				
REPRESENTATIVE	RYAN I	DELANEY				
PRICES HONORE	D UNTIL _	3.15.23, LONGER IF	MAG	PKET ALLOWS		
2,4-D AMINE 4#	2.5 GALLON	CONTAINERS (PALLET)	\$	11.50	PER GALLON	
2,4-D AMINE 4#	250 GALLON	N TOTES	\$	10.50	PER GALLON	
2,4-D LV 6#	2.5 GALLON	CONTAINERS	\$	17.75	PER GALLON	
Hi-Dep 2,4D	2.5 GALLON	CONTAINERS (PALLET)	\$	34.00	PER GALLON	
DICAMBA 4# (DISHA	DMA	_) 2.5 GALLON CONTAINERS	\$	25.50	PER GALLON	
PICLORAM (TRIUMPA	1 221) 2.5 GALLON CONTAINER	LS \$	48,50	PER GALLON	
QUINCLORAC (name_	QUWSTAR	4 L) 2X2.5 GALLON	\$	168.00	PER GALLON	
QUINCLORAC 75% (na	me QUINCLOR	Ac 75 DF) 6x1pound	\$	49.00	PER POUND	
Imazapyr (Arsenal, Polar	is or similar roa	dside label)				
IMAZAPYR 2.5 gal size	(Name_IMAT	LAMP 45L	\$	99.75	PER GALLON	
MSO + Drift control. 2.5	gal size (Name	GRIPTITE MSO	\$	26.00	PER GALLON	
MSO 1 gal size (Name_	SUNWET)	\$	19.25	PER GALLON	
GLYPHOSATE (4#/galo	r more/with ful	ll surfactant load)				
GLYPHOSATE 2.5 galsi	ze (Name Far	n General 53.8%	\$	16.00	PER GALLON \	
GLYPHOSATE 250 GAI	LON TOTE (1	Name GLYNEY 5 SXTRA	\$	12.75	PER GALLON	5.4#
275 GLYPHOSATE NON-AC	3 2.5 gal size (N	Name Fara General 53.8%	\$	16.00	PER GALLON	
WATER CONDITONING	G AGENT 2.5	gal size (Name)	\$	7.50	PER GALLON	
		Sms sulfate 4 See next page				

List below other herbicide offerings such as bulk containers or adjuvants that may not be named above.

FREELAXX 2.5 gallon containers \$ 27.00 PER GALLON

FREELAXX	250 Gallon Tote	\$ 27.00	PER GALLON
PRODIAMINE 65WDG	5 pound containers	\$12.75	PER POUND
BROMACIAL-DIURON 40/40 KROVAR IVI	6 pound containers	s11.75 L	MITED SUPPLY PER POUND
Brewer 90/10 DRCVEZ 90/10	2.5 gallon container	\$ 9.50	PER GALLON
PLAINVIEW	2.5 gallon container	\$ 296.50	PER GALLON
TERRAVUE 2 10 # 4 4 4 4 4 4 6 R	#_ 6×1.1 # container	\$ 104.00	PER POUND
DETAIL	1 gallon container	\$ 738.50	PER GALLON
ESCORT MSM GO DF	8 oz container	\$	PER OUNCE
VAPORGUARD SHIPHERD COMPLETE	2.5 gallon container	\$ 19.00	PER GALLON
ESPLANADE 2005C	1qt container	\$ 416.00	PER QUART
ESPLANADE 2005C	2.5 gallon container	\$ 1,510.00	PER GALLON
MILESTONE WHETSTONE - ALLIGNEE	2.5 gallon container	\$ 265.00	PER GALLON
These are some of the chemicals approved the pound or gallon (example 2.5 gallon of please specify (example 30 gallon drum	container or 2 pound container or 250 gallon totes)	r) and price per unit. If th	ere are larger units
Chlorsulfuron Name CHLOR SULFUTION 750	Pcontainer /6oz	\$ 18.75	PER OZ
Clopyralid Name BITE	_container2 × 2½ car	\$ 98.00	PER G4 L
Diflufenzopyr Name DISTINCT	container フ% #	\$ 28.50	PER#
Fenoxaprop Name <u>ACCLAIM EXTRA</u>		\$ 758	PER 64 L
	II 7 %0-v.m Q		QT
Fluazifop-P-Butyl Name Fusicate			PER 64L
	8702		700
Foramsulfuron Name REVOLVER	containerQT	\$ 330.00	PER QT
Imazapic Name PAPARANIC	2×2½ container 4×1	/07.00 \$ 109.00	PER GAL
Nicosulfuron Name ACCONT &	container 18 oz	_ \$ 23.25	PER OZ

Primisulfuron Name _	BEACON	container		\$	NOT AVAILAS	BLE PER_	
Quizalofop-P Name _	TARGA OR ASSURE I	container	2721/2	\$	50.00	_PER	GALLON
Rimusulfuron Name _	LARAME 25 DF	_ container_	1602	\$	4.40	PER_	6Z
			CASE.	SALE	S ONLY		
Sethoxydim Name	SEGMENT	container_				PER_	GAL
Sulfometuron Name _	OUST KP	container	48oz	_ \$	3.05	PER	02
Sulfosulfuron Name _	OUTRIDER	container_	2002	_\$	16.10	_ PER	02
SIGNEDDEAL	ER REPRESENTATIVE		DAT	E	02/13/2024	2	024

Each item will be considered separately. All materials being supplied shall meet the current state and federal requirements for the materials being specified. Bidders shall supply labels of products and MSDS sheets for all products upon award of the contract.

Note; Delivery location of the Finney County Noxious Weed Department is at the intersection of Maple Street and Anderson Road, southwest of Garden City. Address of that facility is 3180 West Maple Street. No mail is received at 3180 West Maple Street. Send all correspondence to 101 West Maple Street.



Kenny Baccus, IVM Territory Manager, Kansas/Colorado c: 785-614-5375 e: kenny.baccus@nutrien.com

Governing Board of Finney County Bid Proposal 2/26/2024

Thank you for your interest in Nutrien Solutions for your quote on chemical prices. Please see with this cover letter one bid from Nutrien Solutions containing the requested products in your proposal. You will see that it is in a different format than the one provided, however the items are still in the correct order as listed on your document. Nutrien will hold pricing until February 26, 2024.

Also, in this packet you will find 4 different labels of two different active ingredients. The first two labels are of the active ingredient Picloram, and I have priced you Tordon 22K by Corteva which is the main manufacture of Picloram. You may see other vendors bid Triumph 22K which is made by the generic companies. If you look at the two different labels you will see different signal words. Tordon 22K, by Corteva has a "Caution" signal word and Triumph 22K, by Alligare has a "Warning" signal word. We as Nutrien stand behind its products that it quotes and, in the end, we know that Nutrien is here for the safety of the End User, applicator and handler by offering a safer product to you.

You will also see two labels of the active ingredient Glyphosate dealing with the same issue. Makaze is made by Loveland and has a "Caution" signal word. In the bidding process you might come across a product called Buccaneer Plus which has a "Warning" signal word. Once again Nutrien is making sure we provide you with the safest chemicals to the End User.

If you have any questions or concerns feel free to reach out to me at any time, my pertinent information is listed below.

Thanks, Kenny

Kenny Baccus, IVM Territory Manager Kansas/Colorado 520 W. 10th St. Concordia, KS 66901 c: 785-614-5375

kenny.baccus@nutrien.com

91 75	16 25	ָת	gal	2.5		Delta Complete	02
							၁၀
	1.87	64	oz	00		Escort XP	27
,1	738.00	2	gal	1	a a	Detail	26
	$\neg \neg$	6.6	lb	1.1	j.	Terravue	25
	\$ 328.00 \$	5	gal	2.5		Piper EZ	24
1,4	\$ 295.68 \$	51	gal	2.5		Plainview SC	23
89.00		51	gal	2.5		Activator 90	22
	-	υı	gal	2.5		Brewer 90/10	21
		25	lb	25	· ·	Dibro 4+2	20
		20	lb	5		Resolute	19
	\$ 32.75 \$	250	gal	250		Freelexx	18
		5	gal	2.5		Freelexx	17
	$\overline{}$	5	gal	2.5	7	Choice Weather Master	16
	\$ 24.93 \$	51	gal	2.5	e.	Aquaneat	15
3,900.00	\$ 15.00 \$	260	gal	260		Makaze	14
	\$ 15.19 \$	51	gal	2.5		Makaze	13
		5	gal	2.5		MSO	12
77.15	\$ 15.43 \$	თ	gal	2.5		MSO w/lecitech	1
	1.40	Сī	gal	2.5		Polaris	10
	1.10	S ₁	gal	2.5		Arsenal	9
	1.65	20	lb	5		Quinstar	8
812.50	\$ 162.50 \$	ъ	gal	2.5		Quinstar 4L	7
241.65	\$ 48.33 \$	51	gal	2.5		Tordon 22K	6
	\$ 26.35 \$	5	gal	2.5		Rifle	σ
	\$ 34.23 \$	5	gal	2.5		Hi-Dep	4
	_	180	gal	2.5		LV 6 - Alligare	ယ
		270	gal	270		Amine - Alligare	2
2,187.00	\$ 12.15 \$	180	gal	2.5		Amine - Alligare	_
Total Price of Bid	Price to Bid	Total Units	Unit	Size		Product	ltem
	Kenny Baccus					02/26/24	DATE DUE:
MGR:	TERRITORY MGR:					Finney County, Kansas	

29 Esplanade 1 qt 4 \$ 415.36 \$ 1,661.44 30 Esplanade 2.5 gal 5 \$1,909.12 \$ 7,545.60 31 Millestone 2.5 gal 5 \$ 290.00 \$ 1,450.00 32 Transline - Corteva 2.5 gal 5 \$ 13.85 \$ 886.40 33 Transline - Corteva 2.5 gal 5 \$ 164.60 \$ 886.40 34 Overdrive 7.5 lb 45 \$ 40.13 \$ 1,805.85 35 Acclaim 1 gal 4 \$ 673.90 \$ 2,695.60 37 Revolver 87 oz 4 \$ 743.10 \$ 2,972.40 38 Panoramic 1 gal 2 \$ 105.60 \$ 211.20 39 No Bid 1 gal 2 \$ 105.60 \$ 211.20 42 Matrix 20 oz 240 \$ 6.76 \$ 1,622.40 45 Divergence																		
ade 1 qt 4 \$ 41 ade 2.5 gal 5 \$1,50 ne 2.5 gal 5 \$ 1,50 pe 8 oz 64 \$ 1 re Corteva 7.5 lb 45 \$ 16 re 87 oz 4 \$ 67 gal 4 \$ 67 mic 1 gal 2 \$ 10 po 20 oz 240 \$ 2 poce 20 oz 1000 \$ 1		45	44	43	42	41	40	39	38	37	36	35	34	33	32	31	30	29
qt 4 \$ 41 gal 5 \$1,50 gal 5 \$ 29 oz 64 \$ 1 gal 5 \$ 16 lb 45 \$ 4 gal 4 \$ 67 gal 2 \$ 10 gal 2 \$ 10 oz 240 \$ 2 lb 24 \$ 2 oz 1000 \$ 3		Divergence	Oust XP	No Bid	Matrix	No Bid	No Bid	No Bid	Panoramic	Revolver	No Bid	Acclaim	Overdrive	Transline - Corteva	Telar XP	Milestone	Esplanade	Esplanade
qt 4 \$ 41 gal 5 \$1,50 gal 5 \$ 29 oz 64 \$ 1 gal 5 \$ 16 lb 45 \$ 4 gal 4 \$ 67 gal 2 \$ 10 gal 2 \$ 10 oz 240 \$ 2 lb 24 \$ 2 oz 1000 \$ 3		2	3		2					82			7.	2.	8	2.	2.	
4 \$ 415.36 \$ 5 \$1,509.12 \$ 64 \$ 13.85 \$ 45 \$ 164.60 \$ 4 \$ 673.90 \$ 2 \$ 105.60 \$ 240 \$ 6.76 \$ 24 \$ 29.92 \$ Total: \$		0			0					7			21	51		51	O1	
\$ \$ \$ \$ \$ \$ \$ \$ \$ \$ \$ \$ \$ \$ \$ \$ \$ \$ \$		oz	lb		OZ				gal	OZ		gal	8	gal	OZ	gal	gal	qt
74 1,500 29 29 29 10 11 16 16 17 17 17 17 17 17 17 17 17 17 17 17 17		1000	24		240				2	4		4	45	O1	64	51	51	4
175.36 \$ 1,661.44 509.12 \$ 7,545.60 290.00 \$ 1,450.00 13.85 \$ 886.40 164.60 \$ 823.00 40.13 \$ 1,805.85 673.90 \$ 2,695.60 \$ 2,972.40 105.60 \$ 2,972.40 105.60 \$ 2,972.40 \$ 2,972.40 \$ 2,972.40 \$ 211.20 \$ - 6.76 \$ 1,622.40 \$ - 29.92 \$ 718.08 12.90 \$ 12,900.00 Total: \$ 64,823.30		₩	49		49	T	T		1			1		1		1	\$1,	1
\$ 1,661.44 \$ 7,545.60 \$ 1,450.00 \$ 886.40 \$ 823.00 \$ 1,805.85 \$ 2,695.60 \$ 2,972.40 \$ 2,972.40 \$ 211.20 \$ 211.20 \$ 1,622.40 \$ 1,622.40 \$ 1,622.40 \$ 1,622.40 \$ 64,823.30	Total:	12.90	29.92		6.76				105.60	10		573.90	40.13	164.60	13.85	290.00	509.12	115.36
1,661.44 7,545.60 1,450.00 886.40 823.00 1,805.85 2,695.60 - 2,972.40 211.20 - 1,622.40 718.08 12,900.00 64,823.30	S	\$	\$	\$		\$	\$	\$	S	\$	\$	\$	\$				\$	_
	64,823.30	12,900.00			1,622.40				211.20	2,972.40		2,695.60	1,805.85	823.00	886.40	1,450.00	7,545.60	1,661.44
								and the second of the second o										



TO: County Commission

THRU:

FROM: Dori J Munyan, County Clerk

DATE: March 4, 2024

RE: 2023 County Inventory

DISCUSSION:

Pursuant to K.S.A. 19-2687, the Board of County Commissioners is asked to review and certify the December 31, 2023 Finney County Inventory as presented.

ALTERNATIVES:

- 1. Certify the December 31, 2023 Finney County Inventory as presented
- 2. Do not certify the inventory and direct staff in additional inventory activities

RECOMMENDATION:

Staff recommends Alternative 1; Certify the December 31, 2023 Finney County Inventory as presented.

ATTACHMENTS:

Description

K.S.A. 19-2687

2/23/24, 11:10 AM about:blank

19-2687. Inventory and record of county property; duty of officers; delegation of commissioners' duties authorized. For the purpose of preserving records of the amount and kind of personal property owned by each county in this state, each county officer and head of a department or office of each county shall make a personal investigation, inspection and inventory of the kind, amount and location of all personal property owned by said county and located in or under the supervision of such office or department. The inventory shall show a sufficient identifying description of each item of personal property, shall be taken during the month of December in each year and shall be completed and a copy thereof filed with the county clerk on or before December 31 of each year. Such inventory shall not include the books, records, files, stationery, writing material and blank legal papers contained in the various county offices.

All information contained in such inventory shall also be recorded in a book kept for that purpose by the county clerk and during the month of February, following the filing of such inventories, the board of county commissioners shall view and check each item of personal property in each respective office or department with the inventory book prepared by the county clerk and enter a record of its findings and sign a certificate of the board's approval with reference thereto in the inventory record book prepared by the county clerk. The board of county commissioners may delegate the performance of the above duties, and the county commissioners or their delegate may perform such duties at any time during the year following the filing of such inventories. Thereafter, there shall be added to such inventory a description of the same kind and character of every article of personal property purchased or sold by said county, which addition shall show the date of the acquisition or sale of all such personal property.

History: L. 1975, ch. 166, § 1; July 1.

about:blank 1/1



TO: County Commission

THRU:

FROM: Mackenzie Phillips, Development & Administrative Coordinator

DATE: March 4, 2024

RE: Development Update

DISCUSSION:

Development & Administrative Coordinator, Mackenzie Phillips, will give a development update.

RECOMMENDATION:

N/A

ATTACHMENTS:

Description

Development Update

Development Process

Plan Review RHID Planning Governing Body

Plan Review

Preliminary Plat

Final Plat

Infrastrucutre/ Construction Drawings

The preliminary drawing indicating the proposed layout of a subdivision.

The final layout of the subdivision that will be recorded after approval by the Governing Body. Drawings showing specific location and design of improvements to be installed in the subdivision.

RHID

Residntial Only

Kick-Off Meeting

Resolution 1

Resolution 2

Resolution 3

Staff & Developer meet to discuss the RHID process. The developer is provided with an outline of the process and an estimated timeline. The Governing Body establishes the development area as a potential RHID location. A copy of the Resolution must be sent to the Secretary of Commerce.

Staff creates the development plan. The Governing Body establishes a date for a public hearing for the consideration of the development plan.

After the public hearing, Governing Body approves the establishment of RHID & the development plan/agreement.

Planning Commission

Rezoning Recommendation Preliminary Plat Approval Final Plat Recommendation

Planning Commission considers recommendation of the rezoning request to the Governing Body.

Planning Commission considers final approval of preliminary plat. Planning Commission considers recommendation of the final plat to the Governing Body.

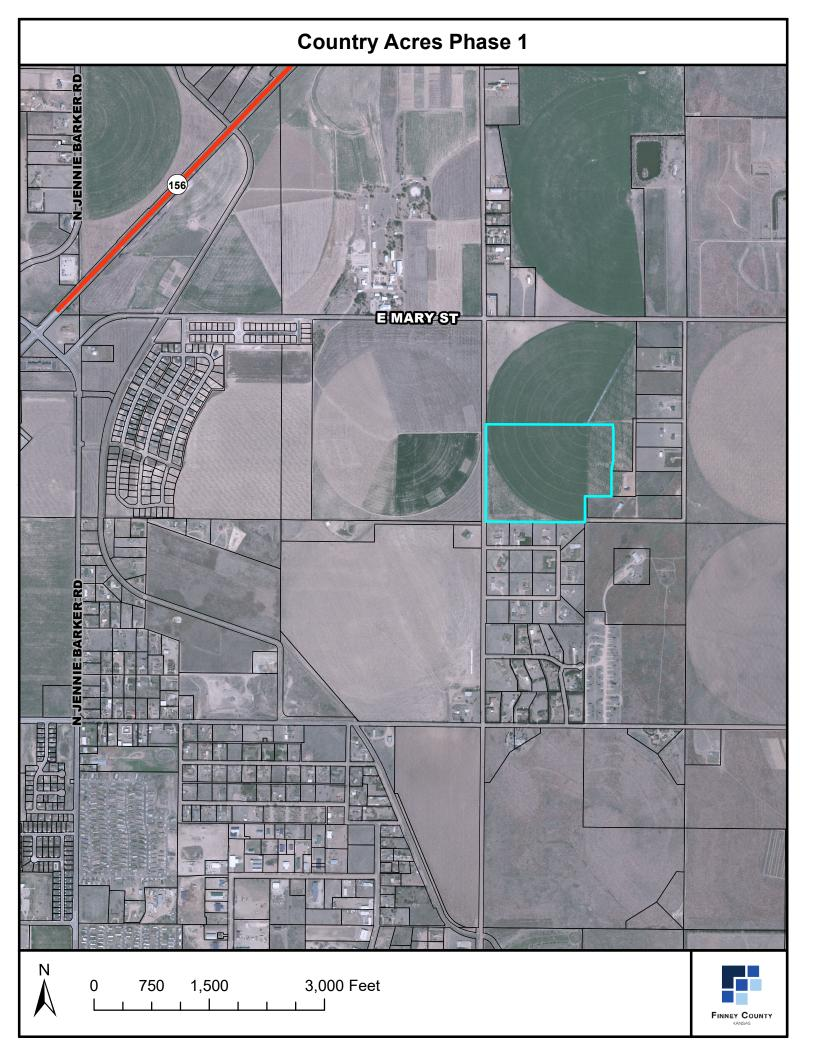
Governing Body

Rezone Approval Development Agreement Approval

Final Plat Approval

Governing Body considers adoption of a resolution to approve the zoning change. Governing Body considers approval of the development agreement. This step differs with RHID.

Governing Body considers the approval of the final subdivision plat.



Country Acres Phase 1



Plan Review	Preliminary Plat	Final Plat	Infrastrucutre/ Construction Drawings	
	Completed.	Completed.	Contractor will begin on the construction of the water lines.	
RHID Residntial Only	Kick-Off Meeting	Resolution 1	Resolution 2	Resolution 3
	Completed.	County Resolution 22- 2022 was adopted on 4/18/22, establishing Country Acres as a potential RHID location.	Awaiting cost estimates from the developer to complete to development plan.	Awaiting Resolution 2.
Planning Commission	Rezoning Recommendation	Preliminary Plat Approval	Final Plat Recommendation	
	Completed.	Completed.	Completed.	
Governing Body	Rezone Approval	Development Agreement Approval	Final Plat Approval	
	Completed.	Completed.	Completed.	

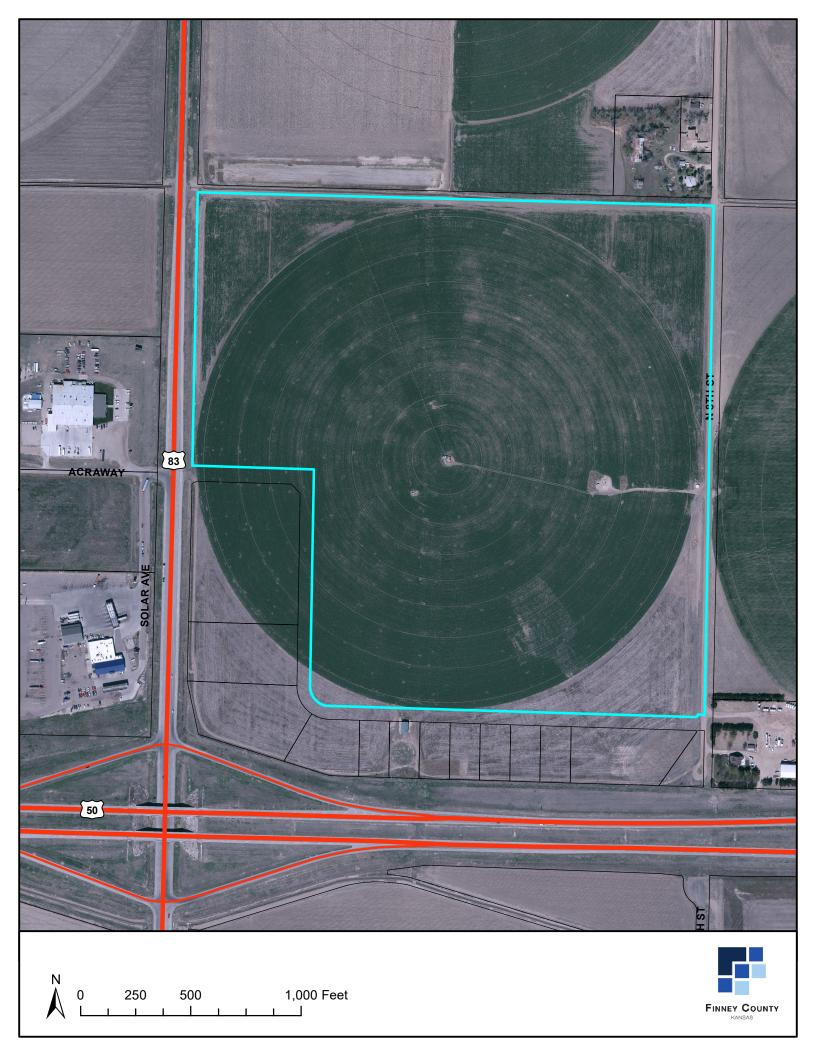
Randall Estates 83 0 400 800 1,600 Feet FINNEY COUNTY

Randall Estates



* The developer is contemplating changing the lot boundaries in Block 2 of the recorded Final Plat. This will require a replat.





Western Kansas Corridor Phase 2&3

Planning

Commission

Plan Review

Governing

Body

Infrastrucutre/ Plan Review Preliminary Plat Final Plat Construction **Drawings** Found to meet Found to meet Awaiting submittal for the 2nd phase of regulations. regulations and was Developer was recorded with the infrastructure. notified on 2/17/22. Register of Deeds. Preliminary Plat Rezoning Final Plat Recommendation Approval Recommendation Completed. Completed. Completed. Development Governing Rezone Final Plat Agreement Body Approval Approval Approval Completed. Completed. Completed.



TO: County Commission

THRU:

FROM: Robert Reece
DATE: March 4, 2024

RE: County Administrator Report

DISCUSSION:

County Administrator Robert Reece will share recent engagements and activities.

RECOMMENDATION:

N/A



TO: County Commission

THRU:

FROM: Kara Schartz

DATE: March 4, 2024

RE: County Counselor Report

DISCUSSION:

County Counselor Kara L. Schartz will discuss recent engagements and activities.

RECOMMENDATION:

N/A



TO: County Commission

THRU:

FROM: Dori J Munyan, County Clerk

DATE: March 4, 2024

RE: Upcoming Meetings & Events

DISCUSSION:

Schedule of upcoming meetings and events

RECOMMENDATION:

Informational report only; no action required.

ATTACHMENTS:

Description

Upcoming Meetings & Events

Upcoming Meetings & Events

	Date	Time	Event/Meeting	Location
N	larch			
	4	8:30 a.m.	Finney County Board of County Commissioners Regular Session	Finney County Commission Chambers
	5	9:30 a.m 2:00 p.m.	Career Showcase City/County Essential Services	Finney County Exhibition Building
	16	10:00 a.m.	Legislative Coffee	GCCC Beth Tedrow Student Center Endowment Room
	18	8:30 a.m.	Finney County Board of County Commissioners Regular Session	Finney County Commission Chambers
	18	Following Regular Session	Finney County Board of County Commissioners Work Session	Finney County Commission Chambers
	19	7:00 a.m 7:00 p.m.	Presidential Preference Primary Election Day	Your assigned polling location
	20	7:30 a.m.	Chamber Membership Breakfast doors open at 7:00 a.m.	Clarion Inn
	20	9:00 a.m.	Southwest Kansas Highway Officials Assoc.	Western State Bank Expo Center Dodge City
	25	8:30 a.m.	Special Session - Election Canvass 2024 Presidential Preference Primary	Finney County Commission Chambers
Α	pril			
			County Government Month	Events to be Annnounced
	1	8:30 a.m.	Finney County Board of County Commissioners Regular Session	Finney County Commission Chambers
	•	8:30 a.m. 6:00 p.m.	Finney County Board of County Commissioners Regular Session 2024 Annual Banquet & Business Awards Garden City Area Chamber of Commerce	
	1		Finney County Board of County Commissioners Regular Session 2024 Annual Banquet & Business Awards	Finney County Commission Chambers Garden City Community College
	1 11	6:00 p.m.	Finney County Board of County Commissioners Regular Session 2024 Annual Banquet & Business Awards Garden City Area Chamber of Commerce Finney County Board of County Commissioners	Finney County Commission Chambers Garden City Community College Dennis Perryman Athletic Center
	1 11 15	6:00 p.m. 8:30 a.m.	Finney County Board of County Commissioners Regular Session 2024 Annual Banquet & Business Awards Garden City Area Chamber of Commerce Finney County Board of County Commissioners Regular Session Chamber Membership Breakfast	Finney County Commission Chambers Garden City Community College Dennis Perryman Athletic Center Finney County Commission Chambers
	1 11 15 17	6:00 p.m. 8:30 a.m. 7:30 a.m.	Finney County Board of County Commissioners Regular Session 2024 Annual Banquet & Business Awards Garden City Area Chamber of Commerce Finney County Board of County Commissioners Regular Session Chamber Membership Breakfast doors open at 7:00 a.m.	Finney County Commission Chambers Garden City Community College Dennis Perryman Athletic Center Finney County Commission Chambers Clarion Inn
	1 11 15 17 19	6:00 p.m. 8:30 a.m. 7:30 a.m. TBD	Finney County Board of County Commissioners Regular Session 2024 Annual Banquet & Business Awards Garden City Area Chamber of Commerce Finney County Board of County Commissioners Regular Session Chamber Membership Breakfast doors open at 7:00 a.m. County Government Day	Finney County Commission Chambers Garden City Community College Dennis Perryman Athletic Center Finney County Commission Chambers Clarion Inn Stevens Park GCCC Beth Tedrow Student Center
N	1 11 15 17 19 20	6:00 p.m. 8:30 a.m. 7:30 a.m. TBD	Finney County Board of County Commissioners Regular Session 2024 Annual Banquet & Business Awards Garden City Area Chamber of Commerce Finney County Board of County Commissioners Regular Session Chamber Membership Breakfast doors open at 7:00 a.m. County Government Day	Finney County Commission Chambers Garden City Community College Dennis Perryman Athletic Center Finney County Commission Chambers Clarion Inn Stevens Park GCCC Beth Tedrow Student Center
I.V.	1 11 15 17 19 20	6:00 p.m. 8:30 a.m. 7:30 a.m. TBD 10:00 a.m.	Finney County Board of County Commissioners Regular Session 2024 Annual Banquet & Business Awards Garden City Area Chamber of Commerce Finney County Board of County Commissioners Regular Session Chamber Membership Breakfast doors open at 7:00 a.m. County Government Day Legislative Coffee Finney County Board of County Commissioners	Finney County Commission Chambers Garden City Community College Dennis Perryman Athletic Center Finney County Commission Chambers Clarion Inn Stevens Park GCCC Beth Tedrow Student Center Endowment Room
I	1 11 15 17 19 20	6:00 p.m. 8:30 a.m. 7:30 a.m. TBD 10:00 a.m.	Finney County Board of County Commissioners Regular Session 2024 Annual Banquet & Business Awards Garden City Area Chamber of Commerce Finney County Board of County Commissioners Regular Session Chamber Membership Breakfast doors open at 7:00 a.m. County Government Day Legislative Coffee Finney County Board of County Commissioners Regular Session Chamber Membership Breakfast	Finney County Commission Chambers Garden City Community College Dennis Perryman Athletic Center Finney County Commission Chambers Clarion Inn Stevens Park GCCC Beth Tedrow Student Center Endowment Room Finney County Commission Chambers
I.V.	1 11 15 17 19 20 lay 6 15	6:00 p.m. 8:30 a.m. 7:30 a.m. TBD 10:00 a.m. 8:30 a.m.	Finney County Board of County Commissioners Regular Session 2024 Annual Banquet & Business Awards Garden City Area Chamber of Commerce Finney County Board of County Commissioners Regular Session Chamber Membership Breakfast doors open at 7:00 a.m. County Government Day Legislative Coffee Finney County Board of County Commissioners Regular Session Chamber Membership Breakfast doors open at 7:00 a.m.	Finney County Commission Chambers Garden City Community College Dennis Perryman Athletic Center Finney County Commission Chambers Clarion Inn Stevens Park GCCC Beth Tedrow Student Center Endowment Room Finney County Commission Chambers Clarion Inn GCCC Beth Tedrow Student Center

Upcoming Community Events

Date	Time	Event	Location
March			
5	9:30 a.m 2:00 p.m.	Career Showcase - County/City Essential Services	Finney Couny Fairgounds
5 & 6	6:00 p.m.	Steps Dance School Presents Jungle Book	Clifford Hope Auditorium
9	9:00 a.m 4:00 p.m.	Southwest Kansas Antiques Appraisal Fair	Finney County Fairgrounds 4H Building
April			
5 - 7	daily	57th Annual GCCC Rodeo	Garden City Community College Broncbuster Horse Palace
20 - 21	8:30 a.m. daily	Battle for the Bats	Peebles Field
27	1:00 p.m 5:00 p.m.	10th Annual SWKS Sidewalk Chalk Contest	Stevens Park
May			
4 - 5	daily	Fred Tichenor Memorial Tournament	Peebles Field
6	7:00 p.m 9:00 p.m.	Southwest Kansas Community Concerts 7000 Miles to Broadway	Clifford Hope Auditorium
8	7:00 p.m 9:00 p.m.	Southwest Kansas Community Concerts Divas 3	Clifford Hope Auditorium
18 - 19	8:30 a.m. daily	Garden City Grand Slam Tournament	Peebles Field
June			
May 31 - June 9	daily	Beef Empire Days	Various locations
1 - 2	8:30 a.m. daily	Dinger Deby Baseball Tournament	Various fields
8 - 9	daily	Silver Sage Renaissance Festival	Finnup Park
22	9:00 a.m 4:00 p.m.	Art in the Park	Stevens Park
24 - 30	daily	10th Annual Garden City Charity Classic	Buffalo Dunes Golf Course



TO: County Commission

THRU:

FROM:

DATE: March 4, 2024

RE: Commissioner Reports

DISCUSSION:

Discussion of recent liaison engagements and activities from members of the Board:

- Chairman Gerry Schultz
- Commissioner Larry Jones
- Commissioner Lon Pishny
- Commissioner Duane Drees
- Commissioner Dave Jones

RECOMMENDATION:

N/A



TO: County Commission

THRU: FROM:

DATE: March 4, 2024

RE: Next Commission Meetings - March 18, March 25, and April 1

DISCUSSION:

Upcoming Meetings

• Monday, March 18 at 8:30 AM (Regular Session)

- Monday, March 18 at 9:00 AM or directly following Regular Session (Work Session)
- Monday, March 25 at 8:30 AM (Special Session Election Canvass)
- Monday, April 1 at 8:30 AM (Regular Session)

RECOMMENDATION:

No action is required.